- 5. Provide documentation regarding outreach and shadowing programs specific to each of the area high schools (Clemente, Josephinium, IHSCA, and Wells), as well as the schedules for the four annual career days (one annually at each of the four area high schools) and three annual open houses which include university tours offered by Resurrection University.
- 6. Provide a copy of the executed agreement with SMEMC or other documentation that six annual summer internships have been provided to Chicago Public School students.
- 7. Provide the schedule for the twelve annual career fairs on Chicago City College campuses attended by Resurrection University, and the six community health fairs sponsored by either Resurrection University or SMEMC.
- 8. Provide prior to the second anniversary of the Certificate of Completion, documentation demonstrating that two scholarships are being provided for local area residents who attended a Chicago City College.

AMENDMENT NO. 2 TO CENTRAL WEST TAX INCREMENT FINANCING REDEVELOPMENT PLAN AND PROJECT AND EXECUTION OF REDEVELOPMENT AGREEMENT WITH VICEROY HOTEL LIMITED PARTNERSHIP AND HEARTLAND HOUSING, INC. FOR REHABILITATION OF FORMER VICEROY HOTEL INTO AFFORDABLE RENTAL UNITS.

[O2011-6404]

The Committee on Finance submitted the following report:

CHICAGO, September 8, 2011.

To the President and Members of the City Council:

Your Committee on Finance, having had under consideration an ordinance authorizing Amendment Number 2 to the Central West Tax Increment Financing Redevelopment Plan and Project and the authority to enter into and execute a redevelopment agreement with Heartland Housing, Inc. and Viceroy Hotel Limited Partnership, having had the same under advisement, begs leave to report and recommend that Your Honorable Body *Pass* the proposed ordinance transmitted herewith.

This recommendation was concurred in by a viva voce vote of the members of the Committee.

Respectfully submitted,

(Signed) EDWARD M. BURKE, Chairman.

On motion of Alderman Burke, the said proposed ordinance transmitted with the foregoing committee report was *Passed* by yeas and nays as follows:

Yeas -- Aldermen Moreno, Fioretti, Dowell, Burns, Hairston, Sawyer, Jackson, Harris, Beale, Pope, Balcer, Cárdenas, Quinn, Burke, Foulkes, Thompson, Thomas, Lane, O'Shea, Cochran, Brookins, Muñoz, Zalewski, Chandler, Maldonado, Burnett, Ervin, Graham, Reboyras, Suarez, Waguespack, Mell, Austin, Colón, Sposato, Cullerton, Laurino, P. O'Connor, M. O'Connor, Reilly, Smith, Tunney, Arena, Cappleman, Pawar, Osterman, Moore, Silverstein -- 48.

Nays -- None.

Alderman Pope moved to reconsider the foregoing vote. The motion was lost.

The following is said ordinance as passed:

WHEREAS, Pursuant to an ordinance adopted by the City Council ("City Council") of the City of Chicago (the "City") on February 16, 2000, and published at pages 25277 through 25409 in the *Journal of the Proceedings of the City Council of the City of Chicago* (the "*Journal*") of such date, a certain redevelopment plan and project (the "Original Redevelopment Plan") for the Central West Redevelopment Project Area (the "Redevelopment Area") was approved pursuant to the Illinois Tax Increment Allocation Redevelopment Act, as amended (65 ILCS 5/11-74.4-1, et seq.) (the "Act") (the "Approval Ordinance"); and

WHEREAS, Pursuant to an ordinance adopted by the City Council on February 16, 2000, and published at pages 25410 through 25420 in the *Journal* of such date, the Redevelopment Area was designated as a "redevelopment project area" pursuant to the Act (the "Designation Ordinance"); and

WHEREAS, Pursuant to an ordinance (the "Adoption Ordinance") adopted by the City Council on February 16, 2000, and published at pages 25421 through 25432 in the *Journal* of such date, tax increment allocation financing was adopted pursuant to the Act as a means of financing certain redevelopment project costs (as defined in the Act) in the Redevelopment Area incurred pursuant to the Original Redevelopment Plan; and

WHEREAS, Pursuant to an ordinance adopted by the City Council on March 12, 2008, and published at pages 81982 through 81991 of the *Journal* of such date (the "Amended Approval Ordinance"), the Central West Redevelopment Project Area was expanded and the Central West Redevelopment Plan was amended to, among other things, adopt tax increment allocation financing for certain additional parcels (the "Amendment Number 1"); and

WHEREAS, The Approval Ordinance, the Designation Ordinance, the Adoption Ordinance, and the Amended Approval Ordinance are collectively referred to in this ordinance as the "TIF Ordinances"; and

WHEREAS, The Original Redevelopment Plan, as amended by Amendment Number 1, is referred to in this ordinance as the "Redevelopment Plan" (a copy of which is attached hereto as Exhibit A); and

WHEREAS, Public Act 92-263, which became effective on August 7, 2001, amended the Act to provide that, under Section 11-74.4-5(c) of the Act, amendments to a redevelopment plan which do not (1) add additional parcels of property to the proposed redevelopment project area, (2) substantially affect the general land uses proposed in the redevelopment plan, (3) substantially change the nature of the redevelopment project, (4) increase the total estimated redevelopment project cost set out in the redevelopment plan by more than five percent after adjustment for inflation from the date the plan was adopted, (5) add additional redevelopment project costs to the itemized list of redevelopment project costs set out in the redevelopment plan, or (6) increase the number of inhabited residential units to be displaced from the redevelopment project area, as measured from the time of creation of the redevelopment project area, to a total of more than 10, may be made without further hearing, provided that notice is given as set forth in the Act as amended; and

WHEREAS, The Corporate Authorities now desire to amend the Plan further to change the land uses proposed in the Plan with respect to certain parcels of property, which such amendment shall not (1) add additional parcels of property to the proposed redevelopment project area, (2) substantially affect the general land uses proposed in the redevelopment plan, (3) substantially change the nature of the redevelopment project, (4) increase the total estimated redevelopment project cost set out in the redevelopment plan by more than five percent after adjustment for inflation from the date the plan was adopted, (5) add additional redevelopment project costs to the itemized list of redevelopment project costs set out in the redevelopment plan, or (6) increase the number of inhabited residential units to be displaced from the redevelopment project area, as measured from the time of creation of the redevelopment project area, to a total of more than 10; and

WHEREAS, By Resolution Number 09-CDC-23 adopted April 14, 2009, the Community Development Commission of the City (the "CDC") authorized the City Department of Housing and Economic Development ("HED") to publish notice pursuant to Section 5/11-74.4(c) of the Act and to issue a request for proposals (the "RFP") for the sale and redevelopment of the City Property located in the Redevelopment Area for the redevelopment of supportive housing units in an existing historically significant building and the redevelopment of an adjacent surface parking lot for open space and parking; and

WHEREAS, HED published notice on three (3) separate dates, namely on September 11, 2008, September 18, 2008 and September 25, 2008, and the RFP documents were made available to the public beginning September 9, 2008; and

WHEREAS, Three responsive proposals were received to the RFP by the deadline indicated in the aforesaid notices and which included a proposal submitted by Heartland Housing, Inc., an Illinois not-for-profit corporation ("Heartland") and First Baptist Congregational Church ("FBCC"); and

WHEREAS, Viceroy Hotel Limited Partnership, an Illinois limited partnership ("Viceroy" and, together with Heartland, the "Developer"), the general partner of which is Viceroy GP, LLC, an Illinois limited liability company ("VGPLLC"), the members of which are Heartland and FBCC, proposes to rehabilitate and equip the former Viceroy Hotel and the adjacent surface parking lot into a mixed-use development containing an aggregate of approximately eighty-nine (89) residential dwelling units, parking and related green space (collectively, the "Project") located generally at 28 North Ogden Avenue and 1517 -- 1521 West Warren Boulevard in the Redevelopment Area and identified on Exhibit C attached hereto (subject to final title commitment and survey, the "City Property"); and

WHEREAS, By Resolution Number 11-CDC-32 adopted on July 12, 2011, CDC designated the Developer as the successful respondent to the RFP and the Developer for the Project, authorized HED to negotiate, execute and deliver on the City's behalf a redevelopment agreement with the Developer for the Project, and approved the bargain sale of the City Property for the Project; and

WHEREAS, The Project is necessary for the redevelopment of the Redevelopment Area in accordance with the Redevelopment Plan; and

WHEREAS, Heartland has offered to purchase the City Property for the sum of One and no/100 Dollars (\$1.00) and thereafter immediately sell and convey the City Property to Viceroy for rehabilitation of the Project; and

WHEREAS, The Developer will undertake the Project in accordance with the Redevelopment Plan and pursuant to the terms and conditions of a proposed redevelopment agreement to be executed by the Developer and the City (the "Redevelopment Agreement"), with such Project to be financed in part by certain pledged incremental taxes deposited from time to time in the Special Tax Allocation Fund for the Redevelopment Area (as defined in the TIF Ordinances; herein defined as the "Fund") pursuant to Section 5/11-74.4-8(b) of the Act ("Incremental Taxes"); and

WHEREAS, On January 16, 2002, the City Council enacted an ordinance published in the *Journal of Proceedings* for such date at pages 77362 through 77366, inclusive, as amended by an ordinance adopted by City Council on September 4, 2003 and published in the *Journal of Proceedings* for such date at pages 6475 through 6626, inclusive, which authorized the establishment of a program (as supplemented, amended and restated from time to time, the

"Donation Tax Credit Program") to be implemented by the City by and through its Department of Housing and Economic Development ("HED") in connection with the use of certain tax credits authorized by the Illinois General Assembly pursuant to Public Act 92-0491 (as supplemented, amended and restated from time to time) for donations made in connection with affordable housing projects; and

WHEREAS, The conveyance of the City Property by the City to Heartland in connection with the Project may qualify under the Donation Tax Credit Program as an eligible donation, and may generate certain additional proceeds which HED would like to make available to the Project, but the receipt of such donation and proceeds is not a condition to the City providing the City Funds (as defined in the Redevelopment Agreement) to the Developer for the Project; now, therefore,

Be It Ordained by the City Council of the City of Chicago, as follows:

SECTION 1. The above recitals are incorporated herein and made a part hereof.

SECTION 2. Approval Of Amendment Number 2 To Plan. The "Amendment Number 2 to Central West Redevelopment Plan and Project", a copy of which is attached hereto as Exhibit B (the "Amendment Number 2"), is hereby approved. Except as amended hereby, the Redevelopment Plan shall remain in full force and effect.

SECTION 3. The Developer is hereby designated as the developer for the Project pursuant to Section 5/11-74.4-4 of the Act.

SECTION 4. The Commissioner of HED, the Deputy Commissioner of HED, or a designee of either (the "Authorized HED Officer") is each hereby authorized, with the approval of the City's Corporation Counsel as to form and legality, to negotiate, execute and deliver the Redevelopment Agreement and such other supporting documents as may be necessary to carry out and comply with the provisions of such agreements, with such changes, deletions and insertions as shall be approved by the persons executing such agreements. The Redevelopment Agreement shall be in substantially the form attached hereto as Exhibit D and made a part hereof and hereby approved with such changes therein as shall be approved by the Authorized HED Officer executing the same, with such execution to constitute conclusive evidence of such officer's approval of any changes or revisions from the form of Redevelopment Agreement attached to this ordinance.

SECTION 5. The City Council hereby finds that the City is authorized to pay \$3,876,673 from Incremental Taxes deposited in the General Account of the Fund (the "Excess Incremental Taxes") as the City Funds (as defined in the Redevelopment Agreement) to finance a portion of the eligible costs included within the Project. The City is authorized to pay from Excess Incremental Taxes an amount not to exceed \$3,876,673 as the City Funds as set forth in the Redevelopment Agreement, and such City Funds are hereby appropriated for the purposes set forth in this paragraph.

SECTION 6. The City hereby approves the conveyance of the City Property as a donation to Heartland from the City under the Donation Tax Credit Program for the Project. The Authorized HED Officer is hereby authorized to transfer to an entity satisfactory to the Authorized Officer any Donation Tax Credits which may be allocated to the City under the Donation Tax Credit Program in connection with the conveyance of the City Property on such terms and conditions as are satisfactory to the Authorized HED Officer (the "Transfer"). The proceeds, if any, received by the City in connection with the Transfer are hereby appropriated, and the Authorized HED Officer is hereby authorized to use such proceeds to make a grant to the Heartland, FBCC or VGPLLC, in its discretion, for use in connection with the Project (the "Grant"). The Authorized HED Officer is hereby authorized, subject to the approval of the Corporation Counsel, to enter into such agreements and instruments, and perform any and all acts as shall be necessary or advisable in connection with the implementation of the Transfer and the Grant. Upon the execution and receipt of proper documentation, the Authorized HED Officer is hereby authorized to disburse the proceeds of the Grant to Heartland, FBCC or VGPLLC, in its discretion, for use in connection with the Project.

SECTION 7. The City is hereby authorized to sell and convey to Heartland the City Property for the sum of One and no/100 Dollars (\$1.00) in accordance with and subject to the terms of the Redevelopment Agreement. The Mayor or his proxy is authorized, to execute, and the City Clerk or Deputy Clerk to attest, a quitclaim deed conveying to Heartland the City Property for the consideration described therein and otherwise in accordance with and subject to the terms of the Redevelopment Agreement.

SECTION 8. If any provision of this ordinance shall be held to be invalid or unenforceable for any reason, the invalidity or unenforceability of such provision shall not affect any of the other provisions of this ordinance.

SECTION 9. All ordinances (including, without limitation, the TIF Ordinances), resolutions, motions or orders in conflict with this ordinance are hereby repealed to the extent of such conflict.

SECTION 10. In connection with the conveyance of the City Property under the Donation Tax Credit Program and completion of the Project in accordance with the Redevelopment Agreement, the City shall waive those certain fees, if applicable, imposed by the City with respect to the Project as more fully described in Exhibit E attached hereto and made a part hereof. The Project shall be deemed to qualify as "Affordable Housing" for purposes of Chapter 16-18 of the Municipal Code of Chicago. Section 2-45-110 of the Municipal Code of Chicago shall not apply to the Project or the City Property.

SECTION 11. This ordinance shall be in full force and effect immediately upon its passage and approval.

Exhibits "A", "B", "C", "D" and "E" referred to in this ordinance read as follows:

Exhibit "A". (To Ordinance)

Central West Redevelopment Area Project And Plan.

Amendment Number 1. (December 28, 2007)

To induce redevelopment pursuant to the Tax Increment Allocation Redevelopment Act, 65 ILCS 5/11-74.4-1 et seq., as amended from time to time (the "Act"), the City Council of the City of Chicago (the "City") adopted three ordinances on February 16, 2000, approving the Central West Redevelopment Project Area Tax Increment Finance Program Redevelopment Plan and Project, designating the Central West Redevelopment Project Area (the "Original Project Area") as a redevelopment project area under the Act, and adopting tax increment allocation financing for the Original Project Area.

The Central West Tax Increment Finance Redevelopment Area Project and Plan, dated October 26, 1999, adopted by the City of Chicago on February 16, 2000, will herein be referred to as the "Original Plan." The Original Plan, as amended, shall be referred to herein as the "Redevelopment Plan." The Original Project Area as amended shall be referred to herein as the "Central West RPA" or the "Central West RPA as Amended."

The Original Plan is being amended to:

- 1) Expand the Project Area to include an additional 144 tax parcels;
- 2) Update plan language and budget line items to incorporate recent amendments to the Act;
- 3) Update the budget for the Central West RPA; and
- 4) Change the future land use of one block from institutional to mixed-use.

# Modifications to Original Plan

Each change to the Original Plan is detailed below following the format of the Original Plan.

### I. EXECUTIVE SUMMARY

The last sentence in the first paragraph is replaced with the following:

This area shall be referred to as the "Original Central West RPA," or the "Original RPA." This report contains the Redevelopment Plan and Project for the Original Central West RPA.

In the second paragraph, the phrase "Central West RPA" is replaced with the following:

"Original Central West RPA."

The following paragraph is inserted after the second paragraph of this section:

In 2006, S. B. Friedman & Company was engaged by the City to conduct a study of certain—properties south of the Original Central West RPA to determine whether these properties would qualify as a "blighted area" and/or "conservation area" under the Act, in order to be incorporated into the Central West RPA. This report details the eligibility factors found within the Central West RPA Expansion Area (the "Expansion Area") in support of its designation as a "conservation area" as defined above, and in support of its addition into the Central West RPA. This report also contains the Redevelopment Plan and Project for the Central West RPA Expansion Area.

The Expansion Area contains 144 tax parcels on seven blocks and contains approximately 76 acres of land.

The combined Original Central West RPA and Central West RPA Expansion Area shall be referred to as the "Central West RPA," or the "RPA."

## **Determination of Eligibility**

In the first paragraph, the phrase "Central West RPA" is replaced with the following:

"Original Central West RPA".

In the second paragraph, the phrase "Central West RPA" is replaced with the following:

"Original Central West RPA".

The following is inserted at the end of this section:

This report also concludes that the Central West RPA Expansion Area is eligible for TIF designation as a "conservation area" because 50% or more of the structures in the area have an age of 35 years or more and because the following eligibility factors have been found to be present to a major extent:

- Deterioration;
- Presence of Structures Below Minimum Code Standards;
- Excessive Land Coverage and Overcrowding of Structures;
- Inadequate Utilities; and
- Obsolescence.

Additionally, three other eligibility factors are present to a minor extent and demonstrate that the Central West RPA Expansion Area is in a state of gradual decline through disinvestment. These factors are:

- Deleterious Land Use and Layout;
- Excessive Vacancy; and
- Lack of Growth in EAV.

## Redevelopment Plan Goal, Objective and Strategies

The second paragraph starting with "Objectives" and the associated bullet points are replaced with the following:

Objectives. Eleven (11) broad objectives support the overall goal of area-wide revitalization of the Central West RPA. These include:

- 1. Facilitate the assembly, preparation, and marketing of vacant and underutilized sites for new retail, commercial, residential and public/institutional development, as well as off-street parking areas;
- 2. Remediate environmental problems to provide additional land for new retail, commercial, residential and public/institutional development and redevelopment, as appropriate;
- 3. Facilitate the preservation and/or rehabilitation of residential, commercial, industrial, public/institutional and architecturally or historically significant buildings and encourage the adaptive re-use of vacant, underutilized, and obsolete buildings, where appropriate;
- 4. Promote the expansion of the Illinois Medical District as a center of employment, research and medical care for the Chicago area;
- 5. Support the development of a variety of housing types to meet the needs of households with a wide range of income levels;
- 6. Replace or repair infrastructure, including sidewalks, streets, curbs, gutters, and underground water and sanitary systems, to improve the overall image of the neighborhood and support new retail, commercial, and residential redevelopment;
- 7. Provide resources for streetscaping, landscaping, and screening/buffering elements to visually link the area's diverse land uses and create a distinct identity for the area;
- 8. Facilitate the improvement and expansion of existing public facilities as needed, such as schools and parks, and facilitate the development of new public facilities in appropriate locations throughout the RPA as needed and in accordance with the Redevelopment Plan;
- 9. Support and complement the goals and objectives of other underlying redevelopment plans and planning studies, including the Central West Redevelopment Area, Madison-Western Redevelopment Area, the Madison-Racine Redevelopment Area, Enterprise Zone 4, West Side Empowerment Zone, the Near West SNAP, and the Near West Side Area Land Use Plan, and coordinate available federal, state, and local resources to further the goals of this redevelopment plan;

- 10. Provide opportunities for women-owned, minority-owned, and locally-owned businesses to share in the job and construction opportunities associated with the redevelopment of the Central West RPA; and
- 11. Support job training programs and increase employment opportunities for area residents.

The third and fourth items associated with the third paragraph starting with Strategies, are replaced with the following:

- 3. Encourage Private Sector Activities and Support New Development. The City may provide financial and other assistance to encourage the private and non-profit sectors to undertake redevelopment and rehabilitation projects within the RPA. In order to facilitate private investment, the City may enter into agreements within the limits of the Act to facilitate and support projects that support the goals, objectives, and strategies of this Redevelopment Plan.
- 4. Facilitate Property Assembly, Demolition, and Site Preparation. Assistance may be provided to private developers in order to undertake projects supportive of this Redevelopment Plan.

### **Required Findings**

In the second and third paragraphs, the phrase "Central West RPA" is replaced with the following:

"Original Central West RPA"

and the word "RPA" is replaced with the following:

"Original RPA".

The following is inserted after the third paragraph:

In addition, the Central West RPA Expansion Area has seen minimal private investment during between the years 2002 and 2006. The Equalized Assessed Value (EAV) of taxable properties within the Central West RPA Expansion Area have not kept pace with that of the balance of the City of Chicago for four of the previous five years. During the period from 2001-2006, the EAV of the RPA Expansion Area grew at a compound annual growth rate of 7.13 percent. This rate of growth is 33 percent lower than the compound annual growth rate for the balance of the City, which was 10.61 percent. This indicates that private investment in the RPA Expansion Area has been low relative to the rest of the City of Chicago.

Construction activity within the RPA expansion area has also largely been limited to the remediation of code violations and deficiencies. According to records obtained from the Department of Buildings, the total value of building permits issued for projects within the RPA Expansion Area was \$46.5 million during the five-year period between December

2001 and December 2006. During this period, Rush University Medical Center spent approximately \$22.6 million to correct code violations and deficiencies identified during an audit conducted by the Center for Medicare and Medicaid Services. In addition, Cook County spent approximately \$3.6 million to correct life safety and issues relating to life safety and accessibility for persons with disabilities. The remaining construction activity (\$20.3 million) represents renovations and minor expansions of RUMC facilities, as well as maintenance on privately-owned buildings within the Amendment RPA. This level of investment is insignificant relative to the redevelopment needs of the area, and does not allow for a substantive expansion of medical services or other economic activity within the area.

In the fourth paragraph the last sentence is replaced with the following:

But for creation of the Original Central West RPA and its amendment to include the Central West RPA Expansion Area, these types of projects, which would contribute substantially to area-wide redevelopment, are unlikely to occur.

#### 2. INTRODUCTION

In the first, second, third, fourth and fifth paragraphs the phrases "Central West Redevelopment Project Area" and "Central West RPA" are replaced with the following:

"Original Central West RPA"

and the word "RPA" is replaced with the following:

"Original RPA".

The following is inserted after the fifth paragraph:

In 2006, S. B. Friedman & Company was engaged by the City to conduct a study of certain properties south of the Original Central West RPA to determine whether these properties would qualify as a "blighted area" and/or "conservation area" under the Act, in order to be incorporated into the original Central West RPA. This area, referred to as to the "Central West RPA Expansion Area," is composed of 144 tax parcels on seven blocks. The Central West RPA Expansion Area is irregularly shaped and is roughly bounded by W. Van Buren Street on the north; S. Ashland Avenue on the east; W. Polk Street on the south; and Hoyne Avenue on the west.

The community context of the Central West RPA Expansion Area is also detailed on Map

Map 2 details the boundary of the Central West RPA Expansion Area which includes only those contiguous parcels of real property that are expected to substantially benefit from the Redevelopment Plan improvements discussed herein. The boundaries encompass the historic core of the Illinois Medical District, and include institutional and residential uses.

The area as a whole suffers from deteriorated buildings and infrastructure, the presence of multiple buildings which are below minimum code standards, and inadequate utilities. In addition, multiple buildings in the Central West RPA Expansion Area are obsolescent or excessively vacant, and a number of incompatible land use relationships exist within the area. Given these conditions, the Expansion Area has a negative impact on surrounding neighborhoods, and is becoming an ill-suited for modern medical research and patient care. Without a comprehensive redevelopment plan to address these issues, the area is at risk for falling further into disrepair.

In the seventh paragraph, the phrase "Eligibility Study" is replaced with the following:

"Eligibility Study: Original Central West RPA".

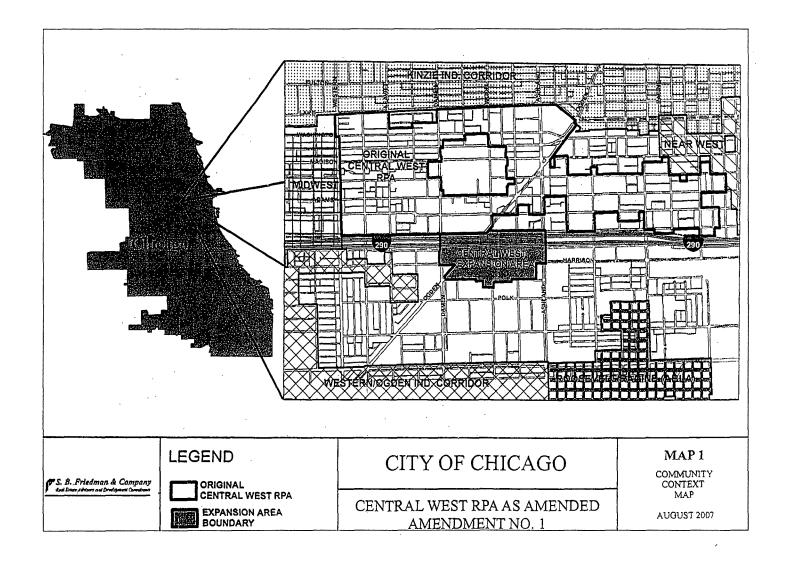
The following is inserted after the seventh paragraph:

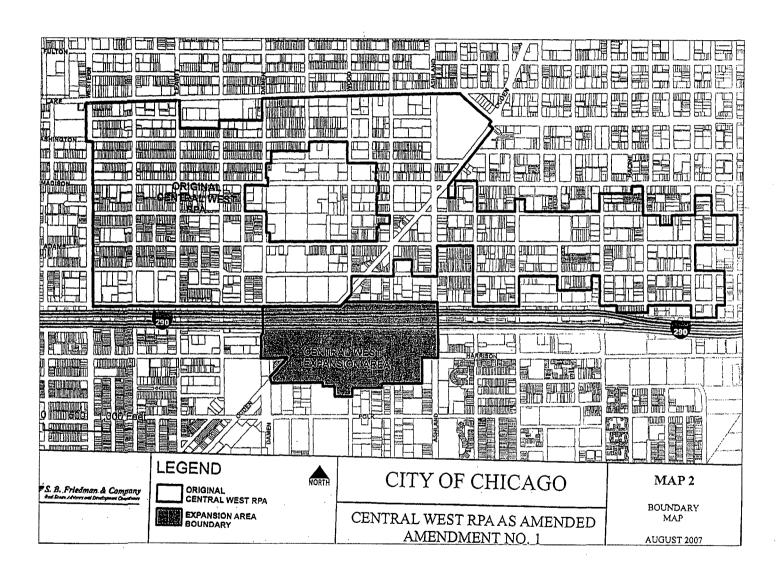
The "Eligibility Study: Central West RPA Expansion Area" covers events and conditions that exist and that were determined to support the designation of the Central West RPA Expansion Area as a "conservation area" under the Act at the completion of our research on April 9, 2007 and not thereafter. These events or conditions include, without limitation, governmental actions and additional developments.

The last paragraph of this section is replaced with the following:

The Eligibility Study and Redevelopment Plan summarize the analyses and findings of the S. B. Friedman & Company's work, which, unless otherwise noted, is the responsibility of S. B. Friedman & Company. The City is entitled to rely on the findings and conclusions of this Plan in designating the Redevelopment Project Area as a redevelopment project area under the Act. S. B. Friedman & Company has prepared this Plan and the related eligibility study with the understanding that the City would rely: 1) on the findings and conclusions of the Plan and the related eligibility study in proceeding with the designation of the Original RPA, the amendment of the Original RPA to include the Expansion Area, and the adoption and implementation of the Plan, and 2) on the fact that the Consultant has obtained the necessary information so that the Plan and the related eligibility studies will comply with the Act.

Maps 1 and 2 of the original plan are replaced with Maps 1 and 2 shown on the next two pages of this amendment document.





### History of Area

In the seventh paragraph the phrase "Central West RPA" is replaced with the following:

"Original Central West RPA."

## **Existing Land Use**

The title of this section is changed to "Existing Land Use: Original Central West RPA."

In this section, the phrases "Central West Redevelopment Project Area" and "Central West RPA" are replaced with the following:

"Original Central West RPA"

and the word "RPA" is replaced with the following:

"Original RPA".

## **Existing Land Use: Amendment Area**

A new section is inserted after the section entitled "Existing Land Use: Original Central West RPA," but before Chapter 3. This section is entitled "Existing Land Use: Central West RPA Expansion Area." The following is inserted in this new section:

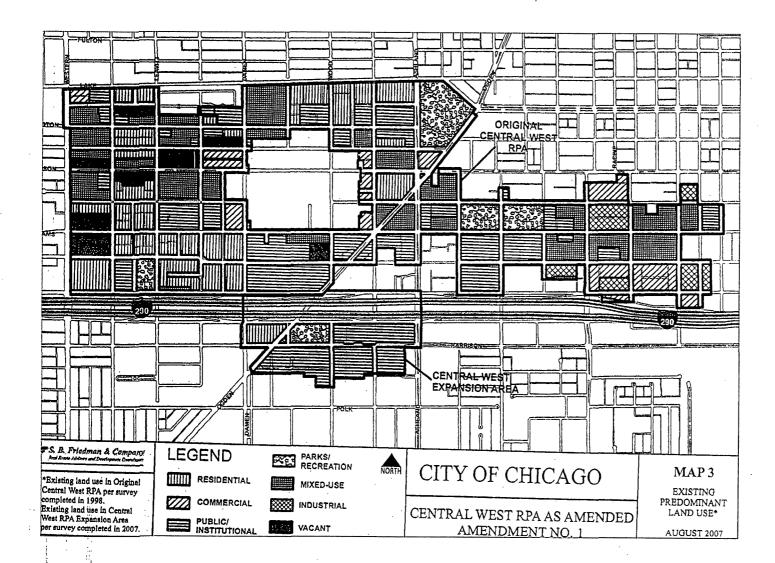
Based upon S. B. Friedman & Company's research, two (2) land use patterns have been identified within the Central West RPA Expansion Area:

- Residential: and
- Public/Institutional.

The existing land use pattern in the Central West RPA Expansion Area is shown in Map 3. This map represents the predominant land use in the area on a block-by-block basis.

The Central West RPA Expansion Area is primarily composed of public/institutional uses. Interstate 290 stretches across the northern portion of the RPA, between Van Buren and Congress Streets. The southeast portion of the RPA Expansion Area, between Ashland Avenue and Wood Street, is composed of Rush University Medical Center facilities. The historic core of the Rush campus, known as the "Superblock," is located north of Harrison Street. Cook County Hospital is located west of the Rush University campus, and occupies the entire block between Wood Street and Ogden Avenue. The remainder of the RPA Expansion Area is composed of a small public park (Pasteur Park), the Stroger Hospital Helipad, and two residential apartment buildings along Ogden Avenue.

Map 3 in the Original Plan is replaced with Map 3 shown on the next page of this document.



## Historically Significant Structures

A new section is inserted after the section entitled "Existing Land Use: Amendment Area," but before Chapter 3. This section is entitled "Historically Significant Structures." The following is inserted in this new section:

The portion of the Near West Side covered by the Central West RPA contains many buildings which are significant to the City's architectural and cultural history. To identify architecturally and/or historically significant buildings located within the LaSalle Central RPA, S. B. Friedman & Company obtained data from the Chicago Historic Resources Survey (the "CHRS"). The CHRS identifies over 17,000 Chicago properties and contains information on buildings that may possess architectural and/or historical significance. Structures are classified according to a color-based coding system. Designation as "red" indicates that a structure is architecturally or historically significant in the context of the City of Chicago, State of Illinois, or the United States of America; designation as "orange" indicates that a structure is potentially significant in the context of the community in which it is located. Approximately 300 structures were designated as red by CHRS, and 9,600 were designated as orange.

S. B. Friedman & Company identified 142 buildings within the Original Central West RPA and Central West RPA Amendment Area which were designated as red or orange by CHRS. These buildings are identified in Appendix 2 of this document.

In addition, S. B. Friedman & Company also identified buildings within the Central West RPA which have been designated Chicago Landmarks by the Commission on Chicago Landmarks. A total of 217 buildings in the City of Chicago have been individually designated as Chicago Landmarks. The following two buildings within the Central West RPA have been individually designated as Chicago Landmarks:

- Union Park Congregational Church, 60 N Ashland Avenue; and
- Third Church of Christ Scientist, 2149 W Washington Boulevard

### 3. ELIGIBILITY ANALYSIS

The title of this chapter is changed to "3A. Eligibility Analysis: Original Central West RPA."

In this section the phrases "Central West Redevelopment Project Area" and "Central West RPA" are replaced with the following:

"Original Central West RPA"

and the word "RPA" is replaced with the following:

"Original RPA".

A new chapter is inserted after chapter 3 and before chapter 4. This chapter is entitled "3B. Eligibility Analysis: Central West RPA Expansion Area." The following is inserted in this new chapter:

### 3B. ELIGILIBILITY ANALYSIS: CENTRAL WEST RPA EXPANSION AREA

# Provisions of the Illinois Tax Increment Allocation Redevelopment Act

Based upon the conditions found within the Central West RPA Expansion Area at the completion of S. B. Friedman & Company's research, it has been determined that the Central West RPA Expansion Area meets the eligibility requirements of the Act, as amended in 1999, as a conservation area. The following text outlines the provisions of the Act to establish eligibility.

Under the Act, two primary avenues exist to establish eligibility for an area to permit the use of tax increment financing for area redevelopment: declaring an area as a "blighted area" and/or a "conservation area."

"Blighted areas" are those improved or vacant areas with blighting influences that are impacting the public safety, health, morals, or welfare of the community, and are substantially impairing the growth of the tax base in the area. "Conservation areas" are those improved areas which are deteriorating and declining and may become blighted if the deterioration is not abated.

The statutory provisions of the Act specify how a district can be designated as a "conservation" and/or "blighted area" district based upon an evidentiary finding of certain eligibility factors listed in the Act. The eligibility factors for each designation are identical for improved property. A separate set of factors exists for the designation of vacant land as a "blighted area." There is no provision for designating vacant land as a conservation area.

# Factors for Improved Property

For improved property to constitute a "blighted area," a combination of five or more of the following thirteen eligibility factors listed at 65 ILCS 5/11-74.4-3 (a) and (b) must meaningfully exist and be reasonably distributed throughout the RPA Expansion Area. "Conservation areas" must have a minimum of fifty percent (50%) of the total structures within the area aged 35 years or older, plus a combination of three or more of the 13 eligibility factors which are detrimental to the public safety, health, morals, or welfare and which could result in such an area becoming a blighted area.

Dilapidation. An advanced state of disrepair or neglect of necessary repairs to the primary structural components of buildings or improvements in such a combination that a documented building condition analysis determines that major repair is required or the defects are so serious and so extensive that the buildings must be removed.

Obsolescence. The condition or process of falling into disuse. Structures have become ill-suited for the original use.

Deterioration. With respect to buildings, defects including, but not limited to, major defects in the secondary building components such as doors, windows, porches, gutters and downspouts, and fascia. With respect to surface improvements, that the condition of roadways, alleys, curbs, gutters, sidewalks, off-street parking, and surface storage areas evidence deterioration including but not limited to, surface cracking, crumbling, potholes, depressions, loose paving material, and weeds protruding through paved surfaces.

Presence of Structures Below Minimum Code Standards. All structures that do not meet the standards of zoning, subdivision, building, fire, and other governmental codes applicable to property, but not including housing and property maintenance codes.

Illegal Use of Individual Structures. The use of structures in violation of the applicable Federal, State, or local laws, exclusive of those applicable to the presence of structures below minimum code standards.

Excessive Vacancies. The presence of buildings that are unoccupied or under-utilized and that represent an adverse influence on the area because of the frequency, extent, or duration of the vacancies.

Lack of Ventilation, Light or Sanitary Facilities. The absence of adequate ventilation for light or air circulation in spaces or rooms without windows, or that require the removal of dust, odor, gas, smoke, or other noxious airborne materials. Inadequate natural light and ventilation means the absence of skylights or windows for interior spaces or rooms and improper window sizes and amounts by room area to window area ratios. Inadequate sanitary facilities refers to the absence or inadequacy of garbage storage and enclosure, bathroom facilities, hot water and kitchens, and structural inadequacies preventing ingress and egress to and from all rooms and units within a building.

Inadequate Utilities. Underground and overhead utilities such as storm sewers and storm drainage, sanitary sewers, water lines, and gas, telephone, and electrical services that are shown to be inadequate. Inadequate utilities are those that are: (i) of insufficient capacity to serve the uses in the redevelopment project area, (ii) deteriorated, antiquated, obsolete, or in disrepair, or (iii) lacking within the redevelopment project area.

Excessive Land Coverage and Overcrowding of Structures and Community Facilities. The over-intensive use of property and the crowding of buildings and accessory facilities onto a site. Examples of problem conditions warranting the designation of an area as one exhibiting excessive land coverage are: (i) the presence of buildings either improperly situated on parcels or located on parcels of inadequate size and shape in relation to present-day standards of development for health and safety and (ii) the presence of multiple buildings on a single parcel. For there to be a finding of excessive land coverage, these parcels must exhibit one or more of the following conditions: insufficient provision for light and air within or around buildings, increased threat of spread of fire due to the close proximity of buildings, lack of adequate or proper access to a public right-of-way, lack of reasonably required off-street parking, or inadequate provision for loading and service.

Deleterious Land Use or Layout. The existence of incompatible land use relationships, buildings occupied by inappropriate mixed uses, or uses considered to be noxious, offensive, or unsuitable for the surrounding area.

Environmental Contamination. The proposed redevelopment project area has incurred Illinois Environmental Protection Agency or United States Environmental Protection Agency remediation costs for, or a study conducted by an independent consultant recognized as having expertise in environmental remediation has determined a need for, the clean-up of hazardous waste, hazardous substances, or underground storage tanks required by State or Federal law, provided that the remediation costs constitute a material impediment to the development or redevelopment of the redevelopment project area.

Lack of Community Planning. The proposed redevelopment project area was developed prior to or without the benefit or guidance of a community plan. This means that the development occurred prior to the adoption by the municipality of a comprehensive or other community plan or that the plan was not followed at the time of the area's development. This factor must be documented by evidence of adverse or incompatible land use relationships, inadequate street layout, improper subdivision, parcels of inadequate shape and size to meet contemporary development standards, or other evidence demonstrating an absence of effective community planning.

Lack of Growth in Equalized Assessed Value. The total equalized assessed value of the proposed redevelopment project area has declined for three of the last five calendar years prior to the year in which the redevelopment project area is designated or is increasing at an annual rate that is less than the balance of the municipality for three of the last five calendar years for which information is available or is increasing at an annual rate that is less than the Consumer Price Index for All Urban Consumers published by the United States Department of Labor or successor agency for three of the last five calendar years prior to the year in which the redevelopment project area is designated.

# Methodology Overview and Determination of Eligibility

Analysis of eligibility factors was done through research involving an extensive field survey of all property within the Central West RPA Expansion Area, and a review of building and property records and real estate industry data. Building and property records include building code violation citations, building permit data, assessor information, and information on the age and condition of sewer and water lines within the study area. Our survey of the area established that there are 24 primary structures and 144 tax parcels within the Central West RPA Expansion Area. Ancillary structures are excluded from this total. Ancillary structures include a single story building which houses electrical switchgear for Cook County Hospital, and the Chicago Transit Authority's Illinois Medical District Rapid Transit station.

The Central West RPA Expansion Area was examined for qualification factors consistent

with either the "blighted area" or "conservation area" requirements of the Act. Based upon these criteria, the property within the Central West RPA Expansion Area qualifies for designation as a "conservation area" as defined by the Act.

To arrive at this designation, S. B. Friedman & Company calculated the number of eligibility factors present, and analyzed the distribution of the eligibility factors on a building-by-building and/or parcel-by-parcel basis and analyzed the distribution of the eligibility factors on a block-by-block basis. When appropriate, we calculated the presence of eligibility factors on infrastructure and ancillary properties associated with the structures. The eligibility factors were correlated to buildings and/or parcels using structure-base maps, property files created from field observations, record searches, and field surveys. This information was then graphically plotted on a parcel map of the Central West RPA Expansion Area by block to establish the distribution of eligibility factors, and to determine which factors were present to a major extent.

Major factors are used to establish eligibility. These factors are present to a meaningful extent and reasonably distributed throughout the RPA Expansion Area. Minor factors are supporting factors present to a meaningful extent on some of the parcels or on a scattered basis. Their presence suggests that the area is at risk of experiencing more extensive deterioration and disinvestment.

To reasonably arrive at this designation, S. B. Friedman & Company documented the existence of qualifying eligibility factors and confirmed that a sufficient number of factors were present within the Central West RPA Expansion Area and reasonably distributed.

Although it may be concluded under the Act that the mere presence of the minimum number of the stated factors may be sufficient to make a finding of the RPA Expansion Area as a conservation area, this evaluation was made on the basis that the conservation area factors must be present to an extent that indicates that public intervention is appropriate or necessary.

# Conservation Area Findings

As required by the Act, within a conservation area, at least fifty percent (50%) of the buildings must be 35 years of age or older, and at least three of the 13 eligibility factors must be found present to a major extent within the Central West RPA Expansion Area.

Establishing that at least 50 percent of the Central West RPA Expansion Area buildings are 35 years of age or older is a condition precedent to establishing the area as a conservation area under the Act. Based on information provided by the Cook County Assessor's office, we have established that of the 24 buildings located within the Central West RPA Expansion Area, 16 (67 percent) are 35 years of age or older.

In addition to establishing that Central West RPA Expansion Area meets the age requirement, our research has revealed that the following five factors are present to a major extent:

- 1. Deterioration:
- 2. Presence of Structures Below Minimum Code Standards;
- 3. Excessive Land Coverage and Overcrowding of Structures;
- 4. Inadequate Utilities; and
- 5. Obsolescence.

The following three factors are also present to a minor extent:

- 6. Deleterious Land Use and Layout;
- 7. Excessive Vacancy;
- 8. Lack of Growth in EAV.

Based on the presence of these factors, the RPA Expansion Area exceeds the minimum requirements of a "conservation area" under the Act.

Nearly half of buildings within the Expansion Area are deteriorated or served by deteriorated infrastructure, including cracked sidewalks and crumbling curbs. Nearly three quarters of buildings within the Expansion Area are below minimum code standards, including standards defined by the Chicago Building Code, Chicago Zoning Ordinance, the Americans with Disabilities Act and regulatory agencies governing hospitals and patient care facilities. Excessive overcrowding is also evidenced in 63 percent of buildings, further limiting the usefulness of these facilities for medical purposes. Obsolescence also affects a number of buildings within the Expansion Area, as many of the hospital facilities in the area date to the late-19th and early-20th centuries, and are difficult to adapt to meet modern standards for patient treatment. The Expansion Area is also serviced by inadequate utilities, particularly sewer lines which are overdue for repair/replacement, and deleterious land use and layout impact nearly 40 percent of buildings in the area, owing to the presence of major transportation infrastructure. Excessive vacancy affects a number of buildings within the Expansion Area, especially the former Cook County Hospital complex. Finally, while the Expansion Area is overwhelmingly composed of tax-exempt parcels, the growth in equalized assessed value of those parcels which are taxable has fallen behind that of the balance of the City for each of the previous five years. Together, the presence of these factors is an indication that facilities within the Expansion Area are obsolete and are consequently falling into disuse and disrepair. Without intervention, the Expansion Area is at risk for becoming a blighting influence on surrounding neighborhoods, and may negatively impact the ability of the Illinois Medical District to remain a center for cutting-edge medical research and patient care.

Maps 4G through 4O illustrate the presence and distribution of these eligibility factors on a block-by-block basis within the Expansion Area. The following sections summarize our field research as it pertains to each of the identified eligibility factors found within the Central West RPA Expansion Area.

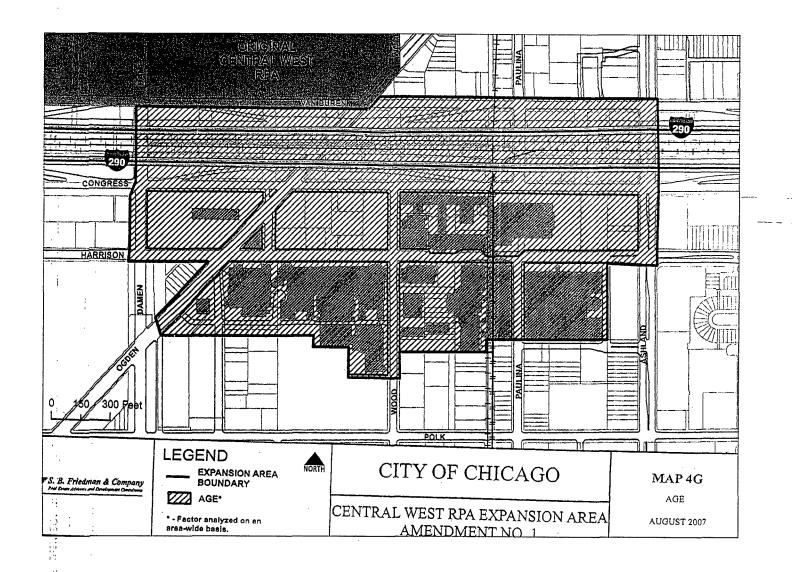
### **MAJOR FACTORS**

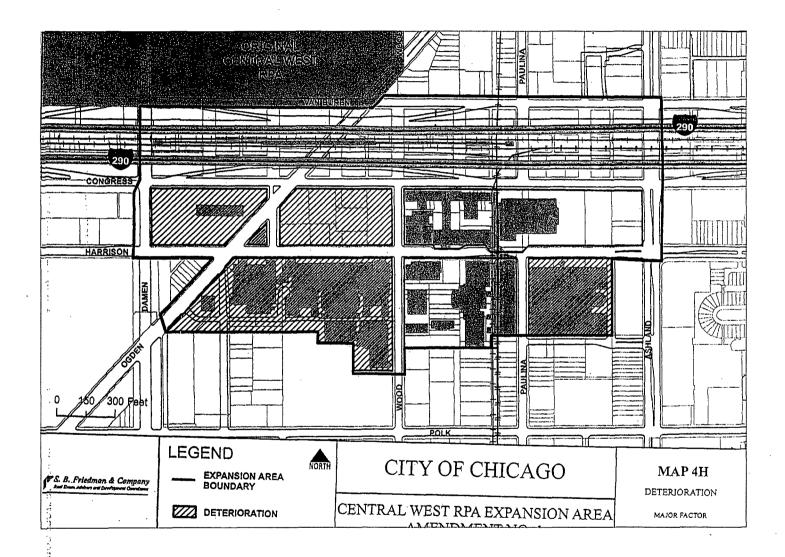
#### 1. Deterioration

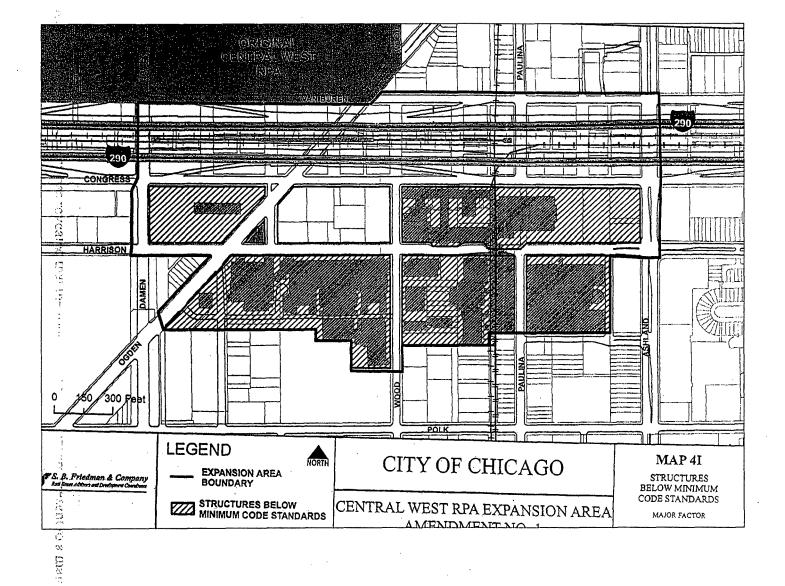
Deterioration of building components is evident throughout the Central West RPA Expansion Area. The façades of several older structures within the RPA Expansion Area, including Cook County Hospital, Cook County Children's Hospital and buildings within the Rush Superblock, are composed of terra cotta or limestone which has become loose, worn, cracked or crumbling. This poses a safety hazard and has in some cases necessitated the use of metal brackets and netting to protect pedestrians from falling stone. In addition, the façades and structural components of several newer concrete structures within the area, including the Rush University Medical Center Parking Garage, exhibit spalling. This also poses a safety hazard, necessitating the erection of canopies to protect pedestrians, as well as the expenditure of several million dollars in recent years on concrete slab re-construction and repair of post-tensioning structural elements.

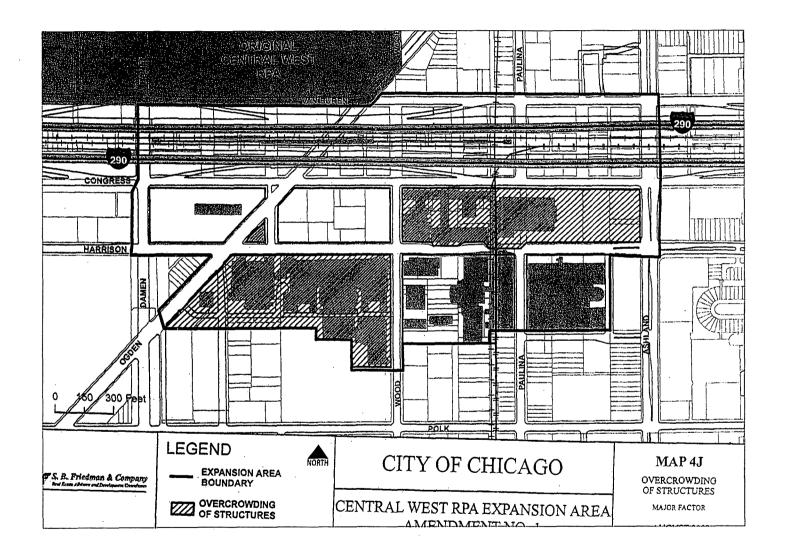
In addition, deterioration of infrastructure is a problem within-the-Expansion Area, and is-evidenced in cracked sidewalks, crumbling curbs and potholes. This is particularly problematic on the bridges which cross Interstate 290 and link the Expansion Area with Chicago Transit Authority Rapid Transit stations. It is also evidenced in the sidewalks and curbs surrounding Pasteur Park.

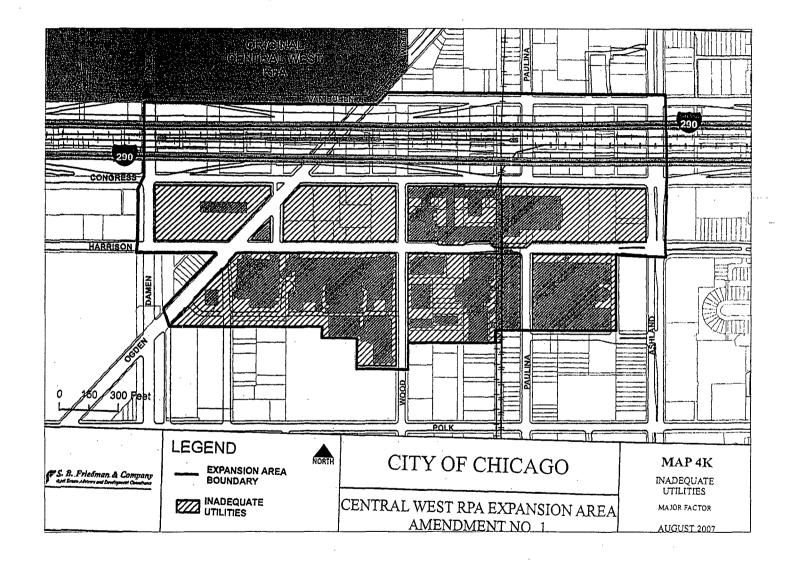
Of the 24 buildings within the Central West RPA Expansion Area, 11 buildings (or 46 percent) are affected by deterioration of building components or public infrastructure. Deterioration of public infrastructure also impacts Pasteur Park and the public right-of-way adjacent to and crossing over Interstate 290.

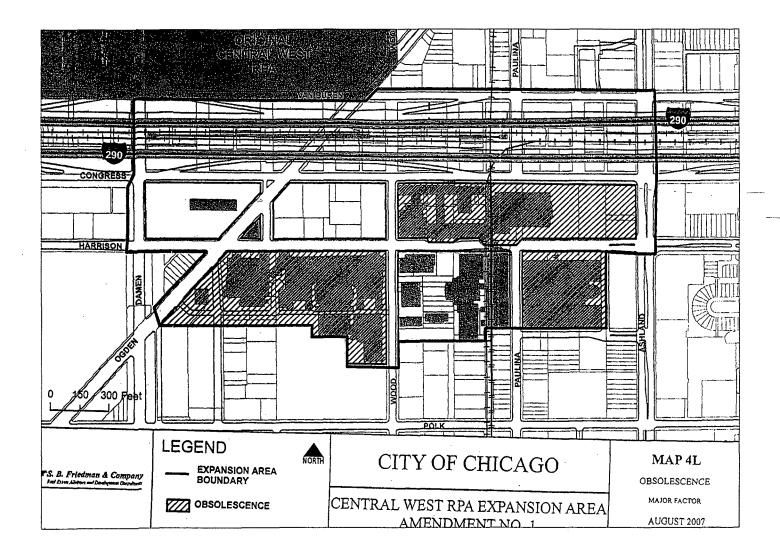


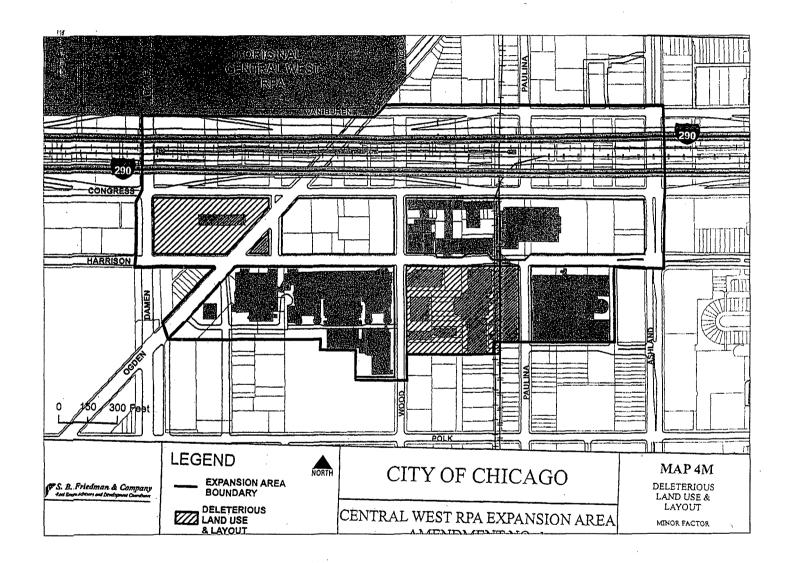


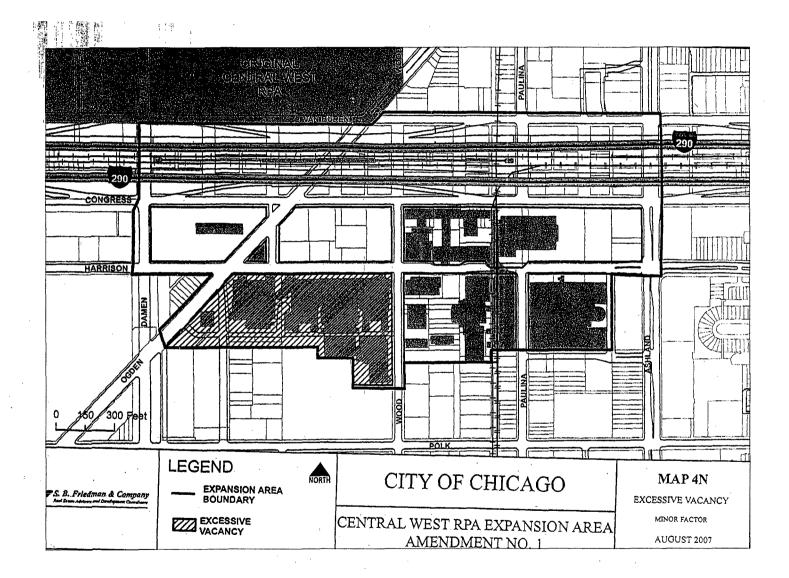


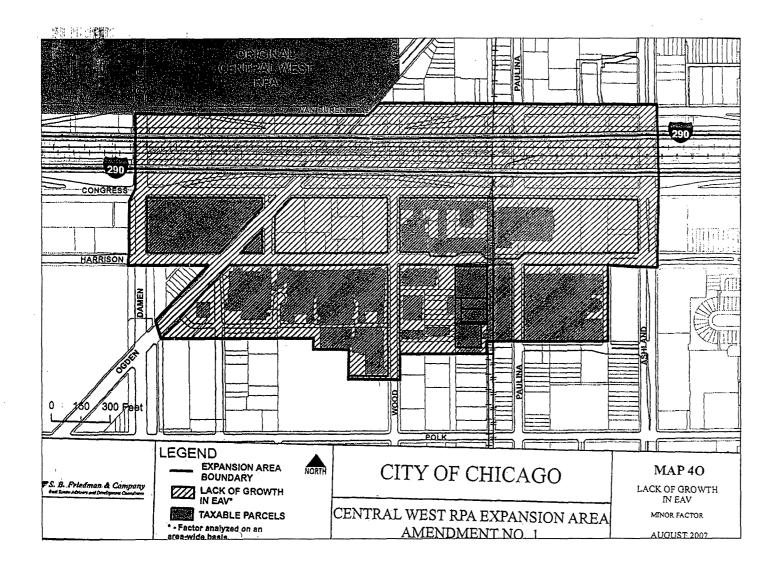












#### 2. Presence of Structures below Minimum Code Standards

Structures below minimum code standards are those which do not meet applicable standards of zoning, subdivision, building, fire, and other governmental codes. The principal purpose of such codes is to protect the health and safety of the public. While such codes may not mandate corrective action for buildings constructed prior to the adoption of the code, these buildings may still pose a health or safety hazard to the public, or may become disused due to changes in market expectations which are prompted by the new code.

In order to determine whether structures within the Expansion Area are below minimum code standards, S. B. Friedman & Company analyzed data provided by the City's Department of Buildings regarding building code violation citations for structures within the Expansion Area. Where available, Plans for Compliance with the City's Life Safety and High Rise Sprinkler Ordinance were also reviewed to determine if structures meet contemporary standards for fire safety. Compliance with the Americans with Disabilities Act and the Chicago Zoning Ordinance was assessed through fieldwork and interviews with facilities maintenance staff at institutions within the Expansion Area. Finally, various planning documents were reviewed to determine whether facilities meet the minimum standards set by the Joint Council on Accreditation of Healthcare Organizations and Center for Medicare and Medicaid Services for hospital facilities.

Based on the research described above, it was determined that eight buildings within the RPA Expansion Area failed to meet the minimum standards of the Life Safety and High Rise Sprinkler Ordinance, and eleven buildings received citations from the City of Chicago Department of Buildings. In addition, ten buildings were identified as deficient according to the standards of the Joint Council on Accreditation of Healthcare Organizations and the Center for Medicare and Medicaid Services. Issues identified in these facilities included:

- Insufficient fire suppression systems, including sprinklers and rolling shutters;
- Improper firestopping between floors and around floor penetrations;
- Corridors lacking proper egress (i.e., "dead-end" corridors);
- Failure to provide areas of rescue assistance and proper emergency lighting;
- Missing handrails in staircases;
- Defective safety valves in HVAC systems;
- Defective elevator equipment;
- Holes and cracks in interior walls and ceilings; and
- Leaking water.

Altogether, 17 of 24 buildings within the Expansion Area (71 percent) qualify as being below minimum code standards. This factor was found to be prevalent on five of seven blocks (71 percent of blocks) within the Expansion Area.



## 3. Excessive Land Coverage and Overcrowding of Structures

Excessive land coverage and overcrowding of structures refers to the over-intensive use of property and the crowding of buildings and accessory facilities onto a site. Excessive overcrowding of structures may result in a lack of natural light and ventilation for building users or increased threat of spread of fire. It may also result in inadequate provision for loading and service, and may exacerbate parking difficulties in an area.

Within the Expansion Area, excessive overcrowding is evidenced primarily in the Rush University Medical Center's Superblock. Buildings in this area are separated by narrow light wells despite heights in excess of sixty feet, and several buildings share load-bearing walls. The current emergency room driveway, which is located along Wood Street, requires emergency vehicles to exit by driving backwards into the public right-of-way, disrupting traffic and blocking access for other emergency vehicles. In addition, the loading dock for these facilities (i.e., "the Wood Street Dock") is too small for modern delivery vehicles, with the result that the dock is largely disused. Finally, access to off-street parking is limited for these facilities. The Rush University Medical Center Parking Garage, which is located at the corner of Harrison and Paulina Streets, is the primary source of off-street parking for the Superblock complex. This facility is nearly 1,200 feet (or nearly two blocks) from certain buildings in the Superblock. Excessive overcrowding of facilities is also exhibited in other portions of the Expansion Area, particularly the Cook County Hospital building and attendant facilities, due to the failure to provide adequate loading facilities and off-street parking.

Of the 24 buildings within the RPA Expansion Area, 15 buildings (63 percent) were determined to suffer from excessive overcrowding of structures. The factor was found to be present to a meaningful extent on three of the seven blocks (43 percent of blocks) within the RPA Expansion Area.

## 4. Inadequate Utilities

A review of the City's water and sewer atlases found that inadequate underground utilities affect 23 (or 96 percent) of the 24 buildings in the Central West RPA Expansion Area. This is due primarily to the number of antiquated sewer lines in the RPA Expansion Area, many of which have surpassed their 100-year service lives and are in need of replacement.<sup>1</sup>

Due to the age and condition of the sewer and water lines, inadequate utilities was found to be present to a meaningful extent on all seven blocks within the Central West RPA Expansion Area.

#### 5. Obsolescence

Obsolescence refers to the condition or process of falling into disuse, and occurs when structures have become ill-suited to their original use. Obsolescence is often the result of building design. Features such as low ceiling heights, impenetrable floors or interior load-bearing walls and columns can inhibit attempts to rehabilitate or modernize a property.

<sup>&</sup>lt;sup>1</sup> The City of Chicago Department of Water Management defines the projected service life as 100 years.

Obsolescence is most often evidenced by excessively high or increasing vacancy rates. It may also be evidenced by declining rents or use of space for marginal purposes, such as storage.

Within the Rush University Medical Center Superblock, several facilities exhibit obsolescence. Reviews conducted by the Joint Council on Accreditation of Healthcare Organizations and the Center for Medicare and Medicaid Services identify a number of deficiencies which suggest that these buildings are becoming ill-suited for modern medical use. These deficiencies include insufficient life safety systems and a lack of accessibility for persons with disabilities. Other building features, such as narrow hallways, internal staircases and antiquated HVAC systems, limit the ability to transport patients and provide a comfortable patient care environment within these buildings. However, the presence of clay tile floors and interior load-bearing columns in these buildings inhibits the reconfiguration of these facilities to improve internal circulation, and low ceiling heights make the installation of modern HVAC systems impossible. As a result, significant portions of these former patient care facilities are now dedicated to storage.

In addition, the Cook County Department of Public Health vacated Cook County Hospital and attendant facilities in 2002, due to the condition of the facilities and the high cost of rehabilitating them. The specialized configuration of the facility, including its narrow pavilions and large ground floorplate, make the facility difficult to adapt to non-hospital uses, and have contributed to the persistent vacancy of the building.

Of the 24 buildings within the Expansion Area, nine buildings (38 percent) were determined to exhibit obsolescence. Obsolescence was found to be present a meaningful extent on three of the seven blocks (43 percent of blocks) within the Expansion Area.

#### MINOR SUPPORTING FACTORS

### 6. Deleterious Land Use and Layout

Deleterious land use and layout refers to the existence of incompatible land use relationships within an area. The presence of incompatible land uses in close proximity to one another can detract from the marketability or usability of properties, and can lead to the disuse or abandonment of facilities in the long-run.

The Expansion Area contains within it several pieces of transportation infrastructure which are incompatible with surrounding uses. The Chicago Transit Authority's Elevated Pink Line traverses the area just west of Paulina Avenue. Several Rush University Medical Center facilities have been built over or in very close proximity to this rapid transit line, which generates a great deal of noise pollution and negatively impacts the patient care environment. In addition, the Stroger Hospital Heliport is located at the intersection of Harrison and Wolcott Streets, adjacent to two buildings containing residential units. Such infrastructure is also a major source of noise pollution, and creates an adverse impact on neighboring properties.

Overall, deleterious land use and layout affects nine of the 24 buildings (38 percent of buildings) within the Expansion Area. This factor was found to be present to a meaningful extent on three of the seven blocks (43 percent of blocks) within the Expansion Area.

#### 7. Excessive Vacancies

Excessive vacancies are evidenced in the Cook County Hospital, Children's Hospital and Power Station buildings. These buildings are completely unoccupied, and have been vacant since Cook County relocated hospital operations to Stroger Hospital in 2002. Together, the properties total nearly one million square feet of space, reach 110 feet in height, and occupy nearly two City blocks. The persistent vacancy of such large facilities has a substantially adverse impact on surrounding properties.

Overall, excessive vacancies were found to be exhibited on three of the 24 buildings within the RPA Expansion Area (13 percent). This factor was found to be present to a meaningful extent on one of seven blocks within the Expansion Area.

#### 8. Lack of Growth in Equalized Assessed Value (EAV)

Because the Expansion Area is composed primarily of hospital and educational facilities, the majority of parcels within the area are tax-exempt. As a result, in 2006 only nine of the 144 parcels in the Expansion Area had a non-zero EAV. These nine parcels are concentrated on the three blocks containing the Medical Center Apartments, the Rush University Professional Building and a small mixed-use building at 1911 W Ogden. During four of the previous five years, the total growth in EAV of these taxable parcels has not kept pace with that of the balance of the City of Chicago. This lack of growth in EAV is an indication that the Expansion Area suffers from a lack of private investment as compared to the balance of the City of Chicago.

	Percent Change	Percent Change	Person appare	Percent Change	Percent Change
·	in EAV 2001/2002	in EAV 2002/2003	TO LAY	in EAV 2004/2005	in EAV 2005/2006
Central West	-				-
Amendment RPA	6.89%	15.56%	1973	6.07%	3.07%
City of Chicago					
(Balance of)	7.98%	17.29%		7.29%	17.22%

#### 4. REDEVELOPMENT PROJECT AND PLAN

The last sentence of the second paragraph is replaced with the following:

Currently, the Central West RPA is characterized by deteriorated infrastructure, conflicting land uses, vacant and underutilized parcels, depreciated and deteriorated buildings, and obsolete structures.

#### Goals, Objectives and Strategies

The third paragraph starting with "Objectives" and the associated bullet points are replaced with the following:

Objectives. Eleven (11) broad objectives support the overall goal of area-wide revitalization of the Central West RPA. These include:

- 1. Facilitate the assembly, preparation, and marketing of vacant and underutilized sites for new retail, commercial, residential and public/institutional development, as well as off-street parking areas;
- Remediate environmental problems to provide additional land for new retail, commercial, residential and public/institutional development and redevelopment, as appropriate;
- Facilitate the preservation and/or rehabilitation of residential, commercial, industrial, public/institutional and architecturally or historically significant buildings and encourage the adaptive re-use of vacant, underutilized, and obsolete buildings, where appropriate;
- 4. Promote the expansion of the Illinois Medical District as a center of employment, research and medical care for the Chicago area;
- 5. Support the development of a variety of housing types to meet the needs of households with a wide range of income levels;
- 6. Replace or repair infrastructure, including sidewalks, streets, curbs, gutters, and underground water and sanitary systems, to improve the overall image of the neighborhood and support new retail, commercial, and residential redevelopment;
- 7. Provide resources for streetscaping, landscaping, and screening/buffering elements to visually link the area's diverse land uses and create a distinct identity for the area;
- 8. Facilitate the improvement and expansion of existing public facilities as needed, such as schools and parks, and facilitate the development of new public facilities in appropriate locations throughout the RPA as needed and in accordance with the Redevelopment Plan;
- 9. Support and complement the goals and objectives of other underlying redevelopment plans and planning studies, including the Central West Redevelopment Area, Madison-Western Redevelopment Area, the Madison-Racine Redevelopment Area, Enterprise Zone 4, West Side Empowerment Zone, the Near West SNAP, and the Near West-Side Area Land Use Plan, and coordinate available federal, state, and local resources to further the goals of this redevelopment plan;

. wester the differen

- 10. Provide opportunities for women-owned, minority-owned, and locally-owned businesses to share in the job and construction opportunities associated with the redevelopment of the Central West RPA; and
- 11. Support job training programs and increase employment opportunities for area residents.

The third and fourth items associated with the fourth paragraph starting with "Strategies" through the end of this section are replaced with the following:

- 3. Encourage Private Sector Activities and Support New Development. The City may provide financial and other assistance to encourage the private and non-profit sectors to undertake redevelopment and rehabilitation projects within the RPA. In order to facilitate private investment, the City may enter into agreements within the limits of the Act to facilitate and support projects that support the goals, objectives, and strategies of this Redevelopment Plan.
- 4. Facilitate Property Assembly, Demolition, and Site Preparation. Assistance may be provided to private developers in order to undertake projects supportive of this Redevelopment Plan.

To meet the goals and objectives of this Plan, the City may acquire and assemble property throughout the RPA. Land assemblage by the City may be by purchase, exchange, donation, lease, eminent domain or through the Tax Reactivation Program and may be for the purpose of (a) sale, lease or conveyance to private developers, or (b) sale, lease, conveyance or dedication for the construction of public improvements or facilities. Furthermore, the City may require written redevelopment agreements with developers before acquiring any properties. As appropriate, the City may devote acquired property to temporary uses until such property is scheduled for disposition and development.

In connection with the City exercising its power to acquire real property, including the exercise of the power of eminent domain, under the Act in implementing the Plan, the City will follow its customary procedures of having each such acquisition recommended by the Community Development Commission (or any successor commission) and authorized by the City Council of the City. Acquisition of such real property as may be authorized by the City Council does not constitute a change in the nature of this Plan.

Map 5 is deleted.

#### **Redevelopment Plan Elements**

In the first sentence of the first sub-paragraph entitled "Site Assembly, Demolition, and Preparation" of the second paragraph, the following words are deleted:

"on page 31".

In the third sub-paragraph entitled "Public Improvements" of the second paragraph, the following is inserted after the third bullet point:

Highway on-ramp and off-ramp improvements;

The last paragraph of this section is replaced with the following:

The City may enter into redevelopment agreements or intergovernmental agreements with private entities or public entities to construct, rehabilitate, renovate or restore private or public improvements on one or several parcels (collectively referred to as "Redevelopment Projects").

The City requires that developers who receive TIF assistance for market rate housing set aside 20 percent of the units to meet affordability criteria established by the City's Department of Housing or any successor agency. Generally, this means the affordable for-sale units should be priced at a level that is affordable to persons earning no more than 100 percent of the area median income, and affordable rental units should be affordable to persons earning no more than 60 percent of the area median income.

#### **Proposed Future Land Use**

entro estado adquir como la

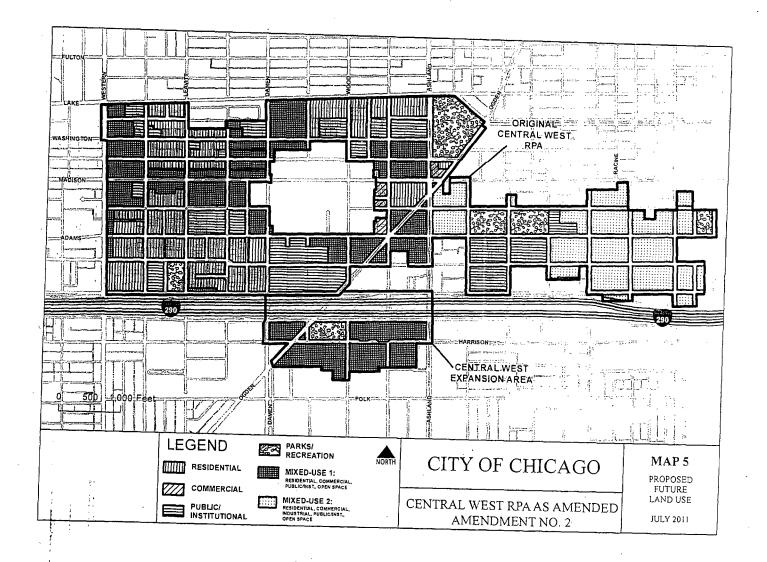
The second paragraph of this section is deleted and replaced with the following:

These proposed future land uses are detailed on Map 5.

Map 6 is replaced with the map on the next page of this amendment document (Map 5).

#### **Housing Impact and Related Matters**

CONTRACTOR OF THE PROPERTY OF THE PARTY OF T



As set forth in the Act, if the redevelopment plan for a redevelopment project area would result in the displacement of residents from 10 or more inhabited residential units, or if the redevelopment project area contains 75 or more inhabited residential units and a municipality is unable to certify that no displacement will occur, the municipality must prepare a housing impact study and incorporated the study in the redevelopment project plan.

The Project Area contains 5,444 inhabited residential units. The Plan provides for the development or redevelopment of several portions of the RPA that may contain occupied residential units. As a result, it is possible that by implementation of this Plan, the displacement of residents from 10 or more inhabited residential units could occur.

The results of the housing impact study section are described in a separate report which presents certain factual information required by the Act. The report, prepared by the Consultant, is entitled Central West Redevelopment Project Area Tax Increment Financing Housing Impact Study, and is attached as Appendix 3 to this amendment document.

#### 5. FINANCIAL PLAN

#### Eligible Costs

All paragraphs in this section are deleted and replaced with the following:

The various redevelopment expenditures that are eligible for payment or reimbursement under the Act are reviewed below. Following this review is a list of estimated redevelopment project costs that are deemed to be necessary to implement this Plan (the "Redevelopment Project Costs.")

In the event the Act is amended after the date of the approval of this Plan by the City Council of Chicago to (a) include new eligible redevelopment project costs, or (b) expand the scope or increase the amount of existing eligible redevelopment project costs (such as, for example, by increasing the amount of incurred interest costs that may be paid under 65 ILCS 5/11-74.4-3(q)(11)), this Plan shall be deemed to incorporate such additional, expanded or increased eligible costs as Redevelopment Project Costs under the Plan, to the extent permitted by the Act. In the event of such amendment(s) to the Act, the City may add any new eligible redevelopment project costs as a line item in Table 1 or otherwise adjust the line items in Table 1 without amendment to this Plan, to the extent permitted by the Act. In no instance, however, shall such additions or adjustments result in any increase in the total Redevelopment Project Costs without a further amendment to this Plan.

Redevelopment project costs include the sum total of all reasonable or necessary costs incurred, estimated to be incurred, or incidental to this Plan pursuant to the Act. Such costs may include, without limitation, the following:

- 1) Costs of studies, surveys, development of plans and specifications, implementation and administration of the Plan including but not limited to, staff and professional service costs for architectural, engineering, legal, financial, planning or other services (excluding lobbying expenses), provided that no charges for professional services are based on a percentage of the tax increment collected;
- 2) The costs of marketing sites within the Project Area to prospective businesses, developers and investors;
- 3) Property assembly costs, including but not limited to, acquisition of land and other property, real or personal, or rights or interests therein, demolition of buildings, site preparation, site improvements that serve as an engineered barrier addressing ground level or below ground environmental contamination, including, but not limited to parking lots and other concrete or asphalt barriers, and the clearing and grading of land;
- 4) Costs of rehabilitation, reconstruction or repair or remodeling of existing public or private buildings, fixtures, and leasehold improvements; and the costs of replacing an existing public building if pursuant to the implementation of a redevelopment project the existing public building is to be demolished to use the site for private investment or devoted to a different use requiring private investment;
- 5) Costs of the construction of public works or improvements subject to the limitations in Section 11-74.4-3(q)(4) of the Act;
- 6) Costs of job training and retraining projects including the cost of "welfare to work" programs implemented by businesses located within the Project Area and such proposals feature a community-based training program which ensures maximum reasonable opportunities for residents of the Near West Side Community Area with particular attention to the needs of those residents who have previously experienced inadequate employment opportunities and development of job-related skills including residents of public and other subsidized housing and people with disabilities;
- 7) Financing costs including, but not limited to, all necessary and incidental expenses related to the issuance of obligations and which may include payment of interest on any obligations issued thereunder including interest accruing during the estimated period of construction of any redevelopment project for which such obligations are issued and for a period not exceeding 36 months following completion and including reasonable reserves related thereto;
- 8) To the extent the City by written agreement accepts and approves the same, all or a portion of a taxing district's capital costs resulting from the redevelopment project necessarily incurred or to be incurred within a taxing district in furtherance of the objectives of the Plan.

- 9) Relocation costs to the extent that the City determines that relocation costs shall be paid or is required to make payment of relocation costs by federal or state law or by Section 74.4-3(n)(7) of the Act (see Relocation section);
- 10) Payment in lieu of taxes, as defined in the Act;
- 11) Costs of job training, retraining, advanced vocational education or career education, including but not limited to, courses in occupational, semi-technical or technical fields leading directly to employment, incurred by one or more taxing districts, provided that such costs; (i) are related to the establishment and maintenance of additional job training, advanced vocational education or career education programs for persons employed or to be employed by employers located in the Project Area; and (ii) when incurred by a taxing district or taxing districts other than the City, are set forth in a written agreement by or among the City and the taxing district or taxing districts, which agreement describes the program to be undertaken including but not limited to, the number of employees to be trained, a description of the training and services to be provided, the number and type of positions available or to be available, itemized costs of the program and sources of funds to pay for the same, and the term of the agreement. Such costs include, specifically, the payment by community college districts of costs pursuant to Sections 3-37, 3-38, 3-40, and 3-40.1 of the Public Community College Act, 110 ILCS 805/3-37, 805/3-38, 805/3-40 and 805/3-40.1, and by school districts of costs pursuant to Sections 10-22.20a and 10-23.3a of the School Code, 105 ILCS 5/10-22.20a and 5/10-23.3a;
- 12) Interest costs incurred by a redeveloper related to the construction, renovation or rehabilitation-of-a-redevelopment project provided that:
  - a) such costs are to be paid directly from the special tax allocation fund established pursuant to the Act;
  - b) such payments in any one year may not exceed 30 percent of the annual interest costs incurred by the redeveloper with regard to the redevelopment project during that year;
  - c) if there are not sufficient funds available in the special tax allocation fund to make the payment pursuant to this provision, then the amounts so due shall accrue and be payable when sufficient funds are available in the special tax allocation fund;
  - d) the total of such interest payments paid pursuant to the Act may not exceed 30 percent of the total: (i) cost paid or incurred by the redeveloper for such redevelopment project; (ii) redevelopment project costs excluding any property assembly costs and any relocation costs incurred by the City pursuant to the Act; and

- e) up to 75 percent of the interest cost incurred by a redeveloper for the financing of rehabilitated or new housing for low-income households and very low-income households, as defined in Section 3 of the Illinois Affordable Housing Act.
- 13) Unless explicitly provided in the Act, the cost of construction of new privately-owned buildings shall not be an eligible redevelopment project cost;
- 14) An elementary, secondary, or unit school district's increased costs attributable to assisted housing units will be reimbursed as provided in the Act;
- 15) Instead of the eligible costs provided for in (12) b, d and e above, the City may pay up to 50 percent of the cost of construction, renovation and/or rehabilitation of all low- and very low-income housing units (for ownership or rental) as defined in Section 3 of the Illinois Affordable Housing Act. If the units are part of a residential redevelopment project that includes units not affordable to low- and very low-income households, only the low- and very low-income units shall be eligible for benefits under the Act; and
- 16) The costs of daycare services for children of employees from low-income families working for businesses located within the Project Area and all or a portion of the cost of operation of day care centers established by Project Area businesses to serve employees from low-income families working in businesses located in the Project Area. For the purposes of this paragraph, "low-income families" means families whose annual income does not exceed 80 percent of the City, county or regional median income as determined from time to time by the United States Department of Housing and Urban Development.

If a special service area has been established pursuant to the Special Service Area Tax Act, 35 ILCS 235/0.01 et seq., then any tax increment revenues derived from the tax imposed pursuant to the Special Service Area Tax Act may be used within the redevelopment project area for the purposes permitted by the Special Service Area Tax Act as well as the purposes permitted by the Act.

#### **Estimated Redevelopment Project Costs**

Table 1 is replaced with the following:

#### Table 1: ESTIMATED TIF-ELIGIBLE COSTS

#### **ORIGINAL**

### AMENDED

UNIGHAL		Detimoted	
Project/Improvements		Estimated Project Costs	
Professional Services	-		
(Analysis, Administration, Studies, Surveys, Legal, Marketing, etc.)	\$	3,000,000	
Property Assembly including Acquisition, Site Prep and			
Demolition, Environmental Remediation	\$	17,000,000	
Eligible Construction Costs (3)	\$	5,000,000	
Rehabilitation of Existing Buildings, Fixtures and Leasehold Improvements, Affordable Housing Construction and Rehabilitation Costs	\$	18,000,000	
Public Works & Improvements, including streets and utilities, parks and open space, public facilities (schools & other public facilities) (1)	\$	32,000,000	
Relocation Costs	\$	2,000,000	
Job Training, Retraining, Welfare- to-Work (3)	\$	4,000,000	
Day Care Services	\$	5,000,000	
Interest Costs (3)	\$	12,000,000	
Total Redevelopment Project Costs (2)	\$	98,000,000	

		Estimated
Project/Improvements	P	roject Costs
Professional Services (Analysis, Administration, Studies, Surveys, Legal, Marketing, etc.)	\$	7,600,000
Property Assembly including Acquisition, Site Prep and Demolition, Environmental Remediation	\$	43,400,000
Eligible Construction Costs	\$	12,800,000
Rehabilitation of Existing Buildings, Fixtures and Leasehold Improvements, Affordable Housing Construction and Rehabilitation Costs	\$	45,900,000
Public Works & Improvements, including streets and utilities, parks and open space, public facilities (schools & other public facilities) [1]	\$	000,000,18
Relocation Costs	\$	5,100,000
Job Training, Retraining, Welfare to-Work	\$	10,200,000
Day Care Services	\$	12,800,000
Interest Subsidy	\$	30,600,000
Total Redevelopment Project Costs [2] [3]	\$	250,000,000 [4]

The Notes to Table 1, as shown in the Original Plan, are as follows:

#### Notes:

- (1) This category also may include the reimbursement of capital costs of taxing districts including schools resulting from the redevelopment project necessarily incurred in the furtherance of the objectives of the Redevelopment Project Area Plan and Project to the extent the City by written agreement accepts and approves such costs.
- (2) All costs are in 1999 dollars and may be increased by the rate of inflation reflected in the National Consumer Price Index. In addition to the above stated costs, each issue of obligations issued to finance a phase of the Redevelopment Project may include an amount of proceeds sufficient to pay customary and reasonable charges associated with the issuance of such obligations, including interest costs.
- (3) Certain costs included in this line item will be eligible costs as of November 1, 1999 pursuant to an amendment to the

These above Notes are replaced with the following Amended Notes for Amended Table 1:

#### Amended Notes:

- [1] This category may also include paying for or reimbursing (i) an elementary, secondary or unit school district's increased costs attributed to assisted housing units, and (ii) capital costs of taxing districts impacted by the redevelopment of the Project Area. As permitted by the Act, to the extent the City by written agreement accepts and approves the same, the City may pay, or reimburse all, or a portion of a taxing district's capital costs resulting from a redevelopment project necessarily incurred or to be incurred within a taxing district in furtherance of the objectives of the Redevelopment Plan.
- [2] Total Redevelopment Project Costs exclude any additional financing costs, including any interest expense, capitalized interest and costs associated with optional redemptions. These costs are subject to prevailing market conditions and are in addition to Total Redevelopment Project Costs.

[3] The amount of the Total Redevelopment Costs that can be incurred in the Project Area will be reduced by the amount of redevelopment project costs incurred in contiguous redevelopment project areas, or those separated from the Project Area only by a public right-of-way, that are permitted under the Act to be paid, and are paid, from incremental property taxes generated in the Project Area, but will not be reduced by the amount of redevelopment project costs incurred in the Project Area which are paid from incremental property taxes generated in contiguous redevelopment project areas or those separated from the Project Area only by a public right-of-way.

[4] Increases in estimated Total Redevelopment Project Costs of more than five percent, after adjustment for inflation from the date of the Redevelopment Plan adoption, are subject to the Redevelopment Plan amendment procedures as provided under the Act.

Additional funding from other sources such as federal, state, county, or local grant funds may be utilized to supplement the City's ability to finance the Redevelopment Project Costs identified above.

#### Phasing and Scheduling of the Redevelopment

There are no changes to this section.

#### Sources of Funds to Pay Costs

This section is deleted in its entirety and is replaced with the following:

Funds necessary to pay for Redevelopment Project Costs and secure municipal obligations issued for such costs are to be derived primarily from Incremental Property Taxes. Other sources of funds which may be used to pay for Redevelopment Project Costs or secure municipal obligations are land disposition proceeds, state and federal grants, investment income, private financing and other legally permissible funds the City may deem appropriate. The City may incur redevelopment project costs which are paid for from funds of the City other than incremental taxes, and the City may then be reimbursed from such costs from incremental taxes. Also, the City may permit the utilization of guarantees, deposits and other forms of security made available by private sector developers. Additionally, the City may utilize revenues, other than State sales tax increment revenues, received under the Act from one redevelopment project area for eligible costs in another redevelopment project area that is either contiguous to, or is separated only by a public right-of-way from, the redevelopment project area from which the revenues are received.

The Central West RPA as Amended is contiguous to the Midwest, Near West and Kinzie Industrial Redevelopment Project Areas and may become contiguous to or separated by only a public right-of-way from other redevelopment project areas created under the Act. The City may utilize net incremental property taxes received from the RPA to pay eligible redevelopment project costs, or obligations issued to pay such costs, in other contiguous redevelopment project areas or project areas separated only by a public right-of-way, and vice versa. The amount of revenue from the RPA, made available to support such contiguous redevelopment project areas, or those separated only by a public right-of-way, when added to all amounts used to pay eligible Redevelopment Project Costs within the RPA, shall not at any time exceed the total Redevelopment Project Costs described in this Plan.

The Central West RPA may be or become contiguous to, or be separated only by a public right-of-way from, redevelopment project areas created under the Industrial Jobs Recovery Law (65 ILCS 5/11-74.6-1, et seq.). If the City finds that the goals, objectives and financial success of such contiguous redevelopment project areas or those separated only by a public right-of-way are interdependent with those of the RPA, the City may determine that it is in the best interests of the City and the furtherance of the purposes of the Plan that net revenues from the RPA be made available to support any such redevelopment project areas, and vice versa. The City therefore proposes to utilize net incremental revenues received from the RPA to pay eligible redevelopment project costs (which are eligible under the Industrial Jobs Recovery Law referred to above) in any such areas and vice versa. Such revenues may be transferred or loaned between the RPA and such areas. The amount of revenue from the RPA so made available, when added to all amounts used to pay eligible Redevelopment Project Costs within the RPA or other areas as described in the preceding paragraph, shall not at any time exceed the total Redevelopment Project Costs described in Table 1 of this Plan.

#### **Issuance of Obligations**

This section is deleted in its entirety and is replaced with the following:

The City may issue obligations secured by Incremental Property Taxes pursuant to Section 11-74.4-7 of the Act. To enhance the security of a municipal obligation, the City may pledge its full faith and credit through the issuance of general obligations bonds. Additionally, the City may provide other legally permissible credit enhancements to any obligations issued pursuant to the Act.

The redevelopment project shall be completed, and all obligations issued to finance redevelopment costs shall be retired, no later than December 31, 2024. Also, the final maturity date of any such obligations which are issued may not be later than 20 years from their respective dates of issue. One or more series of obligations may be sold at one or more times in order to implement this Plan. Obligations may be issued on a parity or subordinated basis.

In addition to paying Redevelopment Project Costs, Incremental Property Taxes may be used for the scheduled retirement of obligations, mandatory or optional redemptions, establishment of debt service reserves and bond sinking funds. To the extent that Incremental Property Taxes are not needed for these purposes, and are not otherwise required, pledged, earmarked or otherwise designated for the payment of Redevelopment Project Costs, any excess Incremental Property Taxes shall then become available for distribution annually to taxing districts having jurisdiction over the RPA in the manner provided by the Act.

In the first sentence of this paragraph, the phrase "Central West RPA" is replaced with the phrase "Central West RPA Expansion Area."

The second sentence through the end of the paragraph is replaced with the following:

The base EAV as certified by the Cook County Clerk of the Original Central West RPA is \$62,116,168. The 2006 EAV of all taxable parcels in the Central West RPA Expansion Area is approximately \$23,365,400. This total EAV amount by PIN is summarized in Appendix 4. The estimated base EAV of the Central West RPA as Amended is therefore estimated to be \$85,481,600. The EAV is subject to verification by the Cook County Clerk. After verification, the final figure shall be certified by the Cook County Clerk, and shall become the Certified Initial EAV from which all incremental property taxes in the Redevelopment Project Area will be calculated by Cook County. If the 2007 EAV shall become available prior to the date of adoption of Amendment No. 1 by the City Council, the City may update the Redevelopment Plan by replacing the 2006 EAV with the 2007 EAV without further City Council action.

#### **Anticipated Equalized Assessed Valuation**

This section is deleted in its entirety and is replaced with the following:

By 2023, the EAV for the Central West RPA will be approximately \$471,000,000. This estimate is based on several key assumptions, including: 1) the 2006 EAV of parcels in the Original RPA and Expansion Area; 2) an inflation factor of 2.50% per year on the EAV of all properties within the Central West RPA, with its cumulative impact occurring in each triennial reassessment year; and 3) an equalization factor of 2.7076.

#### 6. REQUIRED FINDINGS AND TESTS

#### Lack of Growth and Private Investment

The title of this section is changed to "Lack of Growth and Private Investment: Original Central West RPA."

In this section the phrase "Central West RPA" is replaced with the following:

"Original Central West RPA"

and the word "RPA" is replaced with the following:

"Original RPA".

In the fifth paragraph the phrase "Redevelopment Project Area (Central West RPA)" is replaced with the following:

"Original Redevelopment Project Area".

A new section entitled "Lack of Growth and Private Investment: Central West RPA Expansion Area" is inserted after the section entitled "Lack of Growth and Private Investment: Original Area." The following is inserted in this new section:

#### Lack of Growth and Private Investment: Central West RPA Expansion Area

In order to assess the level of private investment within the Central West RPA Expansion Area, S. B. Friedman & Company analyzed data obtained from a number of sources. This data includes the assessed values of taxable properties within the RPA Expansion Area, building permit records obtained from the City of Chicago Department of Buildings for projects within the RPA Expansion Area, and financial and planning documents obtained from Cook County and Rush University Medical Center.

As discussed in the Eligibility Study above, the Equalized Assessed Value (EAV) of taxable properties within the Central West RPA Expansion Area have not kept pace with that of the balance of the City of Chicago for four of the previous five years. During this time period, the EAV of the RPA Expansion Area grew at a compound annual growth rate of 7.13 percent. This rate of growth is 33 percent lower than the compound annual growth rate for the balance of the City, which was 10.61 percent. This indicates that private investment in the RPA Expansion Area has been low relative to the rest of the City of Chicago.

In addition, construction activity within the RPA expansion area has largely been limited to the remediation of code violations and deficiencies. According to records obtained from the Department of Buildings, the total value of building permits issued for projects within the RPA Expansion Area was \$46.5 million during the five-year period between December 2001 and December 2006. Approximately \$42.1 million (90.6 percent) was attributable to projects undertaken by Rush University Medical Center ("RUMC"), and \$4.2 million (9 percent) was attributable to projects undertaken by Cook County. During this period, RUMC spent approximately \$22.6 million to correct code violations and deficiencies identified during an audit conducted by the Center for Medicare and Medicaid Services. In addition, Cook County spent approximately \$3.6 million to correct life safety and issues relating to life safety and accessibility for persons with disabilities. The remaining construction activity (\$20.3 million) represents renovations and minor expansions of RUMC facilities, as well as maintenance on privately-owned buildings within the Amendment RPA. This level of investment is insignificant relative to the redevelopment needs of the area, and does not allow for a substantive expansion of medical services or other economic activity within the area.

A review of audited financials for the Rush University Medical Center Obligated Group ("RUMCOG"), which includes Rush University Medical Center, Rush North Shore Medical Center and Rush-Copley Medical Center, supports this conclusion. Capital expenditures made by RUMCOG in recent years have been insufficient to keep pace with normal depreciation of building value. Between 2002 and 2005, RUMCOG incurred capital expenses totaling \$258 million, as compared to incurred depreciation of

approximately \$290 million. This investment represents only 88.8 percent of replacement value for Rush's hospital facilities, and is an indication of underinvestment by area institutions.

The redevelopment needs of the RPA Expansion Area are significant. According to a Certificate of Need Application filed by Rush University Medical Center in February 2006, the total cost of correcting outstanding deficiencies at RUMC and modernizing existing facilities is \$460 million. This estimate does not allow for any expansion of services. Similarly, in 2003 the total cost of rehabilitating the Cook County Hospital building and adapting it for private use was estimated to be \$85 million by the Landmarks Preservation Council of Illinois. The cost of conducting this work is likely to have increased since 2003. In addition, there are significant infrastructure needs within the area, such as sidewalk, curb and bridge repairs, which are not currently being addressed.

Based on recent financial performance, it is not likely that RUMCOG or Cook County will have the financial capacity to make the required investments in the RPA Expansion Area. RUMCOG has a history of negative operating margins, having experienced net operating losses during each year between 2000 and 2004. In addition, Cook County has faced budget shortfalls during each of the previous three years, including a budget shortfall of approximately \$500 million in 2007. Given these financial constraints, as well as the high cost of rehabilitating the area's obsolescent facilities, it is it is unlikely that the conditions which qualify the Central West RPA Expansion Area as a conservation area will be remedied without public intervention like that envisioned in this Redevelopment Plan and Project.

#### But For...

In the second paragraph the last sentence is replaced with the following:

Accordingly, but for creation of the Original Central West RPA and its expansion to include the Central West RPA Expansion Area, these projects, which would contribute substantially to area-wide redevelopment, are unlikely to occur without TIF designation and expansion of the Original Central West RPA.

#### Conformance to the Plans of the City

There are no changes to this section.

#### **Dates of Completion**

There are no changes to this section.

#### Financial Impact of the Redevelopment Project

There are no changes to this section.

#### Demand on Taxing District Services and Program to Address Financial and Service Impact

The first, second and third paragraphs of this section, and all attendant bullet points, are replaced with the following:

The Act requires an assessment of any financial impact of the RPA on, or any increased demand for services from, any taxing district affected by the Plan and a description of any program to address such financial impacts or increased demand. The City intends to monitor development in the Project Area and with the cooperation of the other affected taxing districts will attempt to ensure that any increased needs are addressed in connection with any particular development. The following major taxing districts presently levy taxes on properties located within the Central West RPA and maintain the listed facilities within the boundaries of the RPA, or within close proximity (three to four blocks) to the RPA boundaries:

- = those facilities located within the boundaries of the RPA
- = those facilities located within close proximity (but outside the boundaries) of the RPA

#### City of Chicago

- Chicago Police Academy (1301 W. Adams Street)
- Mabel Manning Public Library (6 S. Hoyne Avenue)
- · Chicago Police Department 12th District (100 S. Racine Avenue)
- Chicago Fire Department Station House E-26 (10 N. Leavitt Street)
- Chicago Fire Department Station House E-103 (25 S. Laflin Street)
- 911 Dispatch Center (1411 W. Madison Street)

#### **Chicago Board of Education**

- · Whitney Young High School (211 S. Laflin Street)
- · Crane Tech High School (2245 W. Jackson Boulevard)
- Skinner (Elementary) School (111 S. Throop Street)
- Suder Montessori (Elementary) School (2022 W. Washington Boulevard)
- Brown (Elementary) School (54 N. Hermitage Avenue)
- Best Practices High School (2040 W. Adams Street)
- Dett (Elementary) School (2306 W. Maypole Avenue)
- Foundations (Elementary) School (2040 W. Monroe Street)
- Herbert (Elementary) School (2131 W. Monroe Street)
- · Nia (Middle) School (2040 W. Adams Street)
- Wilma Rudolph (Elementary) Learning Center (110 N. Paulina Street)
- Jackson (Elementary) Academy (1340 W. Harrison Street)
- Octavio Paz (Elementary) Charter School (2401 W. Congress Parkway)
- Galileo (Elementary) Scholastic Academy (820 S Carpenter Street)
- Gladstone (Elementary) School (1241 S Damen Avenue)
- Irving (Elementary) School (749 S Oakley Boulevard)
- Montefiore (Elementary) School (1310 S Ashland Avenue)
- Phoenix (High School) Military Academy (145 S Campbell Avenue)

- Simpson High School (1321 S Paulina Street)
- Smyth (Elementary) School (1059 W 13<sup>th</sup> Street)

#### **Chicago School Finance Authority**

#### Chicago Park District

- Union Park (1501 W. Randolph Street)
- Skinner Park (1331 W. Adams Street)
- Young Park (210 S. Loomis Street)
- Touhy-Herbert School Park (2106 W. Adams Street)
- Park No. 497 (2306 W. Maypole Avenue)
- Park No. 498(1804 W. Washington Boulevard)
- Pasteur Park (1800 W Harrison Street)
- Claremont Playlot Park (2334 W. Flournoy Street)
- Garibaldi Playground Park (1520 W Pok Street)
- Sain Park (2453 W Monroe Street)
- Arrigo Park (801 S Loomis Street)
- Park No. 489 (2420 W Adams Street)
- Park No. 510 (2162 W. Polk Street)

#### **Chicago Community College District 508**

Malcolm X Community College (1900 W. Van Buren Street)

#### Metropolitan Water Reclamation District of Greater Chicago

#### **County of Cook**

■ John H. Stroger Jr. Hospital (1969 W Ogden Avenue)

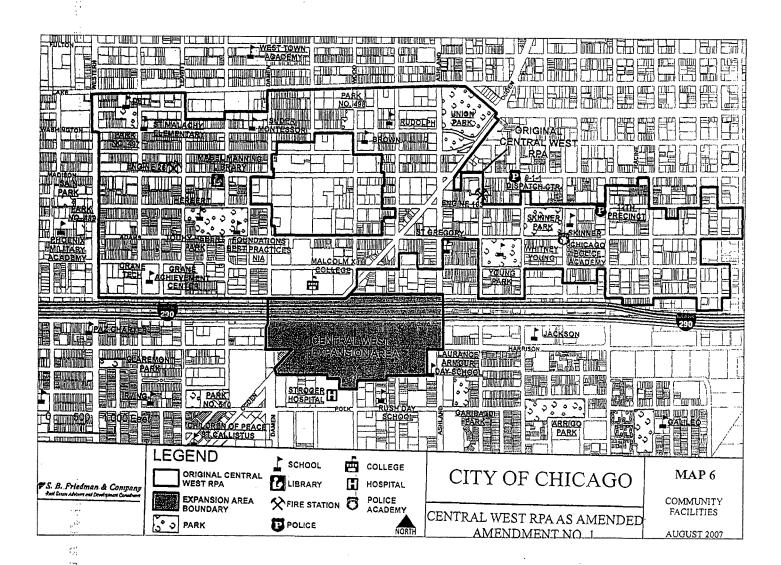
#### **Cook County Forest Preserve District**

Map 6 illustrates the locations of facilities operated by the above listed taxing districts within or in close proximity to the Central West RPA. The anticipated nature of increased demands for services on these taxing districts, and the proposed activities to address increased demand are described below.

Map 7 is replaced with the map on the following page (Map 6).

The eighth paragraph of this section (after "Chicago Board of Education and Associated Agencies") is replaced with the following.

A A CONTROL OF THE PROPERTY OF



It is likely that some families who purchase housing or rent new apartments in the Central West RPA will send their children to public schools, putting increased demand on area school districts. However, it is unlikely that the scope of new residential construction would exhaust existing capacity. Many of the new home owners or renters may come from the immediate neighborhood or may send their children to private schools, which would not impact the public school system. Existing absorption capacity was verified through data provided by the Department of School Demographics and Planning at the Chicago Public Schools (CPS). These data reveal that for all the public schools that serve the area immediately surrounding the Central West RPA for which capacity data was available, existing enrollment is at approximately 56% of existing capacity. The range of enrollment levels is wide, ranging from 27% to 91%. Overall, enrollment at area elementary and middle schools is approximately 47% of total design capacity, while enrollment at area high schools is approximately 73% of total design capacity. This means that an increase in the number of students in the area can be supported. The City intends to monitor development in the Central West RPA and, with the cooperation of the Board of Education, will attempt to ensure that any increased demands for the services and capital improvements provided by the Board of Education are addressed in connection with each new residential project.

#### 7. PROVISIONS FOR AMENDING ACTION PLAN

There are no changes to this chapter.

## 8. COMMITMENT TO FAIR EMPLOYMENT PRACTICES AND AFFIRMATIVE ACTION PLAN

This chapter is replaced with the following:

The City is committed to and will affirmatively implement the following principles with respect to this Plan:

- A. The assurance of equal opportunity in all personnel and employment actions, with respect to the Redevelopment Project, including, but not limited to hiring, training, transfer, promotion, discipline, fringe benefits, salary, employment working conditions, termination, etc., without regard to race, color, sex, age, religion, disability, national origin, ancestry, sexual orientation, marital status, parental status, military discharge status, source of income, or housing status.
- B. Redevelopers must meet the City's standards for participation of 24 percent Minority Business Enterprises and 4 percent Woman Business Enterprises and the City Resident Construction Worker Employment Requirement as required in redevelopment agreements.

- C. This commitment to affirmative action and nondiscrimination will ensure that all members of the protected groups are sought out to compete for all job openings and promotional opportunities.
- D. Redevelopers will meet City standards for any applicable prevailing wage rate as ascertained by the Illinois Department of Labor to all project employees.

The City shall have the right in its sole discretion to exempt certain small businesses, residential property owners and developers from the above.

## APPENDIX 1: LEGAL DESCRIPTION (CHICAGO GUARANTEE SURVEY COMPANY)

This legal description is replaced with the legal description provided in Appendix 1 of this amendment document.

#### APPENDIX 2: ELIGIBILITY FACTORS BY BLOCK TABLE

The title of this appendix is changed to "Appendix 2: Historically Significant Properties." The table in this chapter is deleted and replaced with the list of historically significant properties provided in Appendix 2 of this amendment document.

#### APPENDIX 3: PREVIOUSLY APPROVED ACQUISITION PARCELS

The title of this appendix is changed to "Appendix 3: Assessment of Housing Impact." The table in this chapter is deleted and replaced with the housing impact study provided in Appendix 3 of this amendment document.

#### APPENDIX 4: SUMMARY OF EAV (BY PIN)

The table in this appendix is deleted and replaced with the summary of EAV (By PIN) table provided in Appendix 4 of this amendment document.

Appendix 1.
(To Amendment No. 1 To Central West Redevelopment Area Project And Plan)

Legal Description.
(Chicago Guarantee Survey Company)

All that part of the east half of the southeast quarter of Section 12, Township 39 North, Range 13 East of the Third Principal Meridian and that part of Sections 7, 8, 17 and 18, all in Township 39 North, Range 14 East of the Third Principal Meridian bounded and described as follows:

beginning at the point of intersection of the south line of West Adams Street with the east line of South Morgan Street; thence south along said east line of South Morgan Street to the north line of West Jackson Boulevard; thence east along said north line of West Jackson Boulevard to the northerly extension of the east line of Lot 16 in Block 18 in Duncan's Addition to Chicago, a subdivision of the east half of the northeast quarter of Section 17, Township 39 North, Range 14 East of the Third Principal Meridian; thence south along said northerly extension and the east line of Lots 16, 15, 14, 13, 12, 11, 10 and 9, in said Block 18 in Duncan's Addition to Chicago, and along the southerly extension of said Lot 9 to the south line of West Van Buren Street; thence west along said south line of West Van Buren Street to the east line of South Sangamon Street; thence south along said east line of South Sangamon Street to the easterly extension of the north line of the south 9.5 feet of Lot 1 in Egan's Resubdivision of Lot 7 (except the south 1 foot thereof) and all of Lots 8 to 22, inclusive, and Lots 32 and 33 and the private alley south of Lot 32, all in Egan's Resubdivision of Block 24 in Duncan's Addition to Chicago, a subdivision of the east half of the northeast quarter of Section 17, Township 39 North, Range 14 East of the Third Principal Meridian; thence west along said easterly extension and the north line of the south 9.5 feet of Lot 1 in Egan's Resubdivision of Lot 7 and along the westerly extension thereof to the east line of Lot 27 in Egan's Resubdivision of Block 24; thence north along said east line of Lots 27 and 26 in Egan's Resubdivision of Block 24 to the north line of the south 5.60 feet of Lot 26 in said Egan's Resubdivision of Block 24; thence west along said north line of the south 5.60 feet of Lot 26 in Egan's Resubdivision of Block 24 and along the westerly extension thereof to the west line of South Morgan Street; thence north along said west line of South Morgan Street to the south line of West Van Buren Street; thence west along said south line of West Van Buren Street to the east line of South Aberdeen Street; thence south along said east line of South Aberdeen Street to the easterly extension of the north line of Lot 45 in C. J. Hull's Subdivision of Block 27 in Canal Trustee's Subdivision of the west half of the northeast quarter of Section 17, Township 39 North, Range 14 East of the Third Principal Meridian, said north line of Lot 45 being also the south line of the alley south of West Van Buren Street; thence west along said easterly extension and along the south line of the alley south of West Van Buren Street to the southerly extension of the east line of Lot 16 in said C. J. Hull's Subdivision; thence north along said southerly extension and the east line of said Lot 16 in C. J. Hull's Subdivision to the south line of West Van Buren Street;

thence west along said south line of West Van Buren Street to the west line of South Racine Avenue; thence north along said west line of South Racine Avenue to the south line of West Jackson Boulevard; thence west along said south line of West Jackson Boulevard to the centerline of the vacated alley lying east of and adjoining Lot 8 in S. L. Brown's Subdivision of the north half of Block 23 in the Canal Trustee's Subdivision of the west half and the west half of the northeast quarter of Section 17, Township 39 North, Range 14 East of the Third Principal Meridian; thence south along said centerline of the vacated alley lying east of and adjoining Lot 8 in S. L. Brown's Subdivision and along the southerly extension thereof to the south line of West Gladys Avenue; thence west along said south line of West Gladys Avenue, and along the westerly extension of said south line of West Gladys Avenue to the west line of South Throop Street; thence north along said west line of South Throop Street to the south line of West Jackson Boulevard; thence west along said south line of West Jackson Boulevard to the east line of South Loomis Street; thence south along said east line of South Loomis Street to the south line of West Van Buren Street; thence west along said south line of West Van Buren Street to the west line of South Laflin Street; thence north along said west line of South Laflin Street to the south line of West Adams Street; thence west along said south line of West Adams Street to the east line of South Ashland Avenue; thence south along said east line of South Ashland Avenue to the south line of West Jackson Boulevard; thence west along said south line of West Jackson Boulevard to the southerly extension of the west line of the east 10 feet of Lot 13 in Walker & Kreigh's Resubdivision of Blocks 16 and 19 in S. F. Smith's Subdivision of the northeast quarter of the northeast quarter of Section 18, Township 39 North, Range 14 East of the Third Principal Meridian: thence north along said southerly extension and the west line of the east 10 feet of Lot 13 in Walker & Kreigh's Resubdivision to the north line of said Lot 13, said north line of Lot 13 being also the south line of the alley north of West Jackson Boulevard; thence west along said south line of the alley north of West Jackson Boulevard to the east line of South Paulina Street; thence south along said east line of South Paulina Street to the south line of West Jackson Boulevard; thence west along said south line of West Jackson Boulevard to the east line of South Wood Street; thence south along said east line of South Wood Street to the southeasterly line of Ogden Avenue; thence southwesterly along said southeasterly line of Ogden Avenue to the north line of West Van Buren Street; thence east along said north line of West Van Buren Street to the east line of South Ashland Avenue: thence south along said east line of South Ashland Avenue to the south line of West Harrison Street; thence northwesterly along a straight line to the intersection of the south line of West Harrison Street with the west line of South Ashland Avenue; thence west along said south line of West Harrison Street to the centerline of the 16.5 foot wide vacated alley west of South Ashland Avenue; thence south along said centerline of the 16.5 foot wide vacated alley west of South Ashland Avenue to the north line of vacated West Flournoy Street; thence west along said north line of vacated West Flournoy Street to the northerly extension of a line 27 feet east of and parallel with the west line of Lot 1 in Block 4 in Sutton's Addition to Chicago in the northeast quarter of the southeast quarter of Section 18-39-14; thence south along the northerly extension of said parallel line to the centerline of vacated West Flournoy Street; thence west along said centerline of vacated West Flournoy Street to the northerly extension of the centerline of the 16.5 foot wide vacated alley west of South Paulina Street; thence south along said centerline of the 16.5 foot

wide vacated alley west of South Paulina Street to the south line of vacated West Flournoy Street; thence west along said south line of vacated West Flournoy Street to the east line of South Wood Street; thence south along said east line of South Wood Street to a point on a line parallel with and 133.5 feet south from the south line of vacated West Flournoy Street; thence west along said parallel line to a point on a line parallel with and 279.0 feet west from the east line of South Wood Street; thence north along said parallel line, a distance of 163.0 feet to a point on a line parallel with and 29.5 feet north from the south line of vacated West Flournoy Street; thence west along said parallel line, a distance of 192.0 feet to a point on a line parallel with and 471.0 feet west from the east line of South Wood Street; thence north along said parallel line, a distance of 32.0 feet to a point on a line parallel with and 61.5 feet north from the south line of vacated West Flournoy Street; thence west along said parallel line to the southeasterly line of Ogden Avenue; thence northeasterly along a straight line to the intersection of the northwesterly line of Ogden Avenue with the west line of Lot 54 in Hall and Brown's Subdivision of Lots 2 and 3 in the subdivision of Lots 13 to 16 in Codwise's Subdivision in Section 18-39-14: thence northeasterly along said northwesterly line of Ogden Avenue to the south line of West Harrison Street; thence west along said south line of West Harrison Street to the west line of South Damen Avenue; thence northeasterly along a straight line to the intersection of the west line of South Damen Avenue with the north line of West Harrison Street; thence north along said west line of South Damen Avenue to the south line of West Van Buren Street; thence west along said south line of West Van Buren Street to the east line of South Western Avenue; thence north along said east line of South Western Avenue and along the east line of North Western Avenue to the south line of West Washington Boulevard; thence west along said north line of West Washington Boulevard to the west line of North Western Avenue; thence north along said west line of North Western Avenue to the southerly line of West Lake Street; thence easterly along said southerly line of West Lake Street to the east line of North Leavitt Street; thence south along said east line of North Leavitt Street to the south line of Lot 60 in Thomas Stenson's Subdivision of Block 54 of the Canal Trustee's Subdivision of Section 7, Township 39 North, Range 14 East of the Third Principal Meridian, said south line of Lot 60 being also the north line of the alley south of West Maypole Avenue; thence east along said north line of the alley south of West Maypole Avenue to the east line of Lot 41 in said Thomas Stenson's Subdivision of Block 54 of the Canal Trustee's Subdivision, said east line of Lot 41 being also the west line of North Hoyne Avenue; thence north along said west line of North Hoyne Avenue to the westerly extension of the north line of Lot 2 in Streger's Resubdivision of Lots 10 to 12 in A. D. Taylor's Subdivision of the southwest quarter of Block 54 of the Canal Trustee's Subdivision of Section 7, Township 39 North, Range 14 East of the Third Principal Meridian, said north line of Lot 2 being also the south line of West Maypole Avenue; thence east along said south line of West Maypole Avenue to the west line of North Damen Avenue; thence north along said west line of North Damen Avenue to the southerly line of West Lake Street; thence easterly along said southerly line of West Lake Street to the west line of North Hermitage Avenue; thence south along said west line of North Hermitage Avenue to the westerly extension of the north line of Lot 6 in Block 1 (north of West Washington Boulevard) in Page & Wood's Subdivision of Outlots 50, 63 and 64 in Canal Trustee's Subdivision of Section 7. Township 39 North, Range 14 East of the Third Principal Meridian, said north line of

Lot 6 being also the southerly line of West Lake Street; thence easterly along said westerly extension and the southerly line of West Lake Street to the southwesterly line of West Randolph Street (formerly Bryan Place); thence southeasterly along said southwesterly line of West Randolph Street (formerly Bryan Place) to the northwesterly line of Odden Avenue: thence southwesterly along said northwesterly line of Odden Avenue to the northwesterly extension of the northeasterly line of Lot 1 in Webster's Subdivision of Lots 6 to 15, inclusive, of Block 2 in Union Park Addition to Chicago, a subdivision of Lots 5 and 6 in the Circuit Court Partition of the southwest quarter of Section 8, Township 39 North, Range 14 East of the Third Principal Meridian; thence southeasterly along said northwesterly extension of the northeasterly line of Lot 1 in Webster's Subdivision to the southeasterly line of said Ogden Avenue; thence southwesterly along said southeasterly line of Ogden Avenue to the west line of Lot 15 in Block 6 in Laflin & Loomis' Resubdivision of Blocks 5, 18, 21, 30, 31, 32, 33 and 41 and the subdivision of Blocks 6, 9, 19 and 20 in the Canal Trustee's Subdivision of the west half and the west half of the northeast quarter of Section 17. Township 39 North, Range 14 East of the Third Principal Meridian, said west line of Lot 15 being also the east line of the alley east of South Ashland Avenue; thence south along said west line of Lot 15 in Block 6 in Laflin & Loomis' Resubdivision of Blocks 5, 18, 21, 30, 31, 32, 33 and 41 and the subdivision of Blocks 6, 9,19 and 20 in the Canal Trustee's Subdivision to the south line of said Lot 15, said south line of Lot 15 being also the north line of the alley south of West Madison Street; thence east along said north line of the alley south of West Madison Street to the east line of Lot 12 in said Block 6 in Laflin & Loomis' Resubdivision of Blocks 5, 18, 21, 30, 31, 32, 33 and 41 and the subdivision of Blocks 6,9,19 and 20 In the Canal Trustee's Subdivision; thence north along said east line of Lot 12 in Block 6 in Laflin & Loomis' Resubdivision of Blocks 5, 18, 21, 30, 31, 32, 33 and 41 and the subdivision of Blocks 6, 9, 19 and 20 in the Canal Trustee's Subdivision and along the northerly extension thereof to the north line of West Madison Street; thence east along said north line of West Madison Street to the northerly extension of the west line of Lot 24 in Block 5 in Laflin & Loomis' Resubdivision of Blocks 5, 18, 21, 30, 31, 32, 33 and 41 and the subdivision of Blocks 6, 9, 19 and 20 in the Canal Trustee's Subdivision, said west line of Lot 24 being also the east line of South Laflin Street; thence south along said east line of South Laflin Street to the north line of West Monroe Street; thence east along said north line of West Monroe Street to the west line of South Loomis Street; thence north along said west line of South Loomis Street to the westerly extension of the south line of Lot 5 in County Clerk's Division of Block 4 of the Canal Trustee's Subdivision of the west half and the west half to the northeast quarter of Section 17, Township 39 North, Range 14 East of the Third Principal Meridian, thence east along said westerly extension and the south line of Lot 5 in County Clerk's Division of Block 4 of the Canal Trustee's Subdivision to a line 90 feet east of and parallel with the east line of South Loomis Street; thence south along said line 90 feet east of and parallel with the east line of South Loomis Street to the north line of West Monroe Street; thence east along said north line of West Monroe Street to the west line of South Racine Avenue; thence north along said west line of South Racine Avenue to the westerly extension of the south line of Lot 25 in Hayes' Subdivision of Block 2 of the Canal Trustee's Subdivision of the west half and the west half to the northeast quarter of Section 17, Township 39 North, Range 14 East of the Third Principal Meridian, said south line of Lot 25 in Hayes' Subdivision, being also the

north line of West Rundell Place; thence east along said westerly extension and along the north line of West Rundell Place to the east line of Lot 8 in said Hayes' Subdivision of Block 2 of the Canal Trustee's Subdivision; thence north along said east line of Lot 8 in Hayes' Subdivision of Block 2 of the Canal Trustee's Subdivision to the south line of West Madison Street; thence east along said south line of West Madison Street to the west line of South Aberdeen Street; thence south along said west line of South Aberdeen Street to the south line of West Monroe Street; thence east along said south line of West Monroe Street to the west line of the east 50 feet of Lot 2 in the Assessor's Subdivision of Block 13 in Canal Trustee's Subdivision of the west half and the west half to the northeast quarter of Section 17, Township 39 North, Range 14 East of the Third Principal Meridian; thence south along said west line of the east 50 feet of Lot 2 in the Assessor's Subdivision of Block 13 in Canal Trustee's Subdivision to the north line of Lot 5 in said Assessor's Subdivision of Block 13 in Canal Trustee's Subdivision; thence east along said north line of Lot 5 and along the north line of Lot 6 in said Assessor's Subdivision of Block 13 in Canal Trustee's Subdivision to the east line of Lot 6 in the Assessor's Division of Lot 1 of Block 13 in Canal Trustee's Subdivision of the west half and the west half to the northeast quarter of Section 17, Township 39 North, Range 14 East of the Third Principal Meridian; thence north along said east line of Lot 6 in the Assessor's Division of Lot 1 of Block 13 in Canal Trustee's Subdivision to the south line of West Monroe Street; thence east along said south line of West Monroe Street to the east line of South Morgan Street; thence north along said east line of South Morgan Street to the south line of Lot 14 in Block 4 in Duncan's Addition to Chicago, a subdivision of the east half of the northeast quarter of Section 17, Township 39 North, Range 14 East of the Third Principal Meridian; thence east along said south line of Lot 14 and along the south line of Lot 3 in said Block 4 in Duncan's Addition to Chicago to the west line of South Sangamon Street; thence south along said west line of South Sangamon Street to the south line of West Monroe Street; thence east along said south line of West Monroe Street to the east line of South Peoria Street; thence south along said east line of South Peoria Street to the south line of West Adams Street; thence west along said south line of West Adams Street to the point of beginning at the east line of South Morgan Street. Excepting from the foregoing all that part of the south half of Section 7 and the north half of Section 18, all in Township 39 North, Range 14 East of the Third Principal Meridian bounded and described as follows:

beginning at the point of intersection of the east line of South Seeley Avenue with the south line of West Madison Street; thence east along said south line of West Madison Street to the southerly extension of the east line of the west 3.00 feet of Lot 74 of the plat of subdivision of Block 61 of the Canal Trustee's Subdivision of Section 17, Township 39 North, Range 14 East of the Third Principal Meridian; thence north along said southerly extension and the east line of the west 3.00 feet of Lot 74 of said plat of subdivision of Block 61 of the Canal Trustee's Subdivision of Section 17 to a line 47.5 feet north of and parallel with the north line of West Madison Street; thence west along said line 47.5 feet north of and parallel with the north line of West Madison Street to the east line of North Damen Avenue; thence north along said east line of North Damen Avenue to the south line of West Warren Avenue; thence east along said south line of West Warren Avenue to the south line of the west line of Lot 28 of said

plat of subdivision of Block 61 of the Canal Trustee's Subdivision of Section 17: thence north along said southerly extension and the west line of Lot 28 of the plat of subdivision of Block 61 of the Canal Trustee's Subdivision of Section 17 to the north line thereof, said north line of Lot 28 being also the south line of the alley north of West Warren Avenue; thence east along said south line of the alley north of West Warren Avenue to the east line of South Wolcott Avenue; thence north along said east line of South Wolcott Avenue to the south line of West Washington Boulevard; thence east along said south line of West Washington Boulevard to the west line of North Wood Street; thence south along said west line of North Wood Street to the south line of West Warren Avenue; thence east along said south line of West Warren Avenue to the west line of the east 30.1 feet of Lot 5 in Block 4 (south of Washington Boulevard) in Page & Wood's Subdivision of Outlots 50, 63 and 64 in the Canal Trustee's Subdivision of Section 7, Township 39 North, Range 14 East of the Third Principal Meridian; thence south along said west line of the east 30.1 feet of Lot 5 in Block 4 (south of Washington Boulevard) in Page & Wood's Subdivision to the south line of said Lot 5; thence southwesterly along a straight line to the northwest corner of Lot 8 in said Block 4 (south of Washington Boulevard) in Page & Wood's Subdivision; thence south along the west line of said Lot 8 in said Block 4 (south of Washington Boulevard) in Page & Wood's Subdivision to the north line of West Madison Street; thence east along said north line of West Madison Street to the northerly extension of the west line of the parcel of land bearing Permanent Index Number 17-18-501-012, said west line being the west line of Lot 4 in Block 22 in Samuel F. Smith's Subdivision of the northeast quarter of the northeast quarter of Section 18, Township 39 North, Range 14 East of the Third Principal Meridian; thence south along said northerly extension and the west line of Lot 4 in Block 22 in Samuel F. Smith's Subdivision and along the southerly extension thereof to the centerline of the alley lying south of and adjoining the south line of said Lot 4; thence east along said alley centerline to the northerly extension of the east line of Lot "A" in Garrett's Consolidation of sundry lots in Blocks 4, 22 and 24 in Samuel F. Smith's Subdivision, also sundry lots in Circuit Court Subdivision, all in the northeast quarter of the northeast quarter of Section 18, Township 39 North, Range 14 East of the Third Principal Meridian; thence south along said northerly extension and the east line of Lot "A" in Garrett's Consolidation and along the southerly extension thereof to the centerline of Arcade Place; thence west along said centerline of Arcade Place to the northerly extension of the east line of the west 14.77 feet of Lot 4 in Block 28 in said Samuel F. Smith's Subdivision of the northeast quarter of the northeast quarter of Section 18, Township 39 North, Range 14 East of the Third Principal Meridian; thence south along said northerly extension and the east line of the west 14.77 feet of Lot 4 in Block 28 in said Samuel F. Smith's Subdivision and along the southerly extension thereof to the south line of West Monroe Street; thence east along said south line of West Monroe Street to the west line of South Paulina Street: thence south along said west line of South Paulina Street to the south line of Lot 1 in the Assessor's Division of Lots 8, 9 and 10 of Blocks 12 and 13 in Samuel F. Smith's Subdivision of the northeast quarter of the northeast quarter of Section 18, Township 39 North, Range 14 East of the Third Principal Meridian, said south line of Lot 1 in the Assessor's Division being also the north line of the alley south of West Monroe Street; thence west along said north line of the alley south of West Monroe Street to the northerly extension of the east line of Lot 53 in Block 12 in H. H. Walker's Resubdivision of Blocks 12 and 13 in said Samuel F. Smith's Subdivision, said east line of Lot 53 being also the west line of the alley west of South Paulina Street; thence south along said northerly extension and the east line of Lot 53 in Block 12 in H. H. Walker's Resubdivision to the south line of said Lot 53, said south line of Lot 53 being also the north line of the alley north of West Adams Street; thence west along said north line of the alley north of West Adams Street to the northerly extension of the west line of the east 6.00 feet of Lot 40 in Block 13 in said H. H. Walker's Resubdivision; thence south along said northerly extension and the west line of the east 6.00 feet of Lot 40 in Block 13 in H. H. Walker's Resubdivision to the north line of West Adams Street; thence west along said north line of West Adams Street to the east line of Lot 18 in Block 5 in Ashland's Second Addition to Chicago, a subdivision of the west half of the northeast quarter of Section 18, Township 39 North, Range 14 East of the Third Principal Meridian; thence north along said east line of Lot 18 in Block 5 in Ashland's Second Addition to Chicago and along the northerly extension thereof to the south line of Lot 6 in Bowen's Subdivision of Lots 12 to 16 in Block 5 of Ashland's Second Addition to Chicago, a subdivision of the west half of the northeast quarter of Section 18, Township 39 North, Range 14 East of the Third Principal Meridian, said south line of Lot 6 being also the north line of the alley north of West Adams Street; thence west along said north line of the alley north of West Adams Street to the east line of South Damen Avenue; thence north along said east line of South Damen Avenue to the north line of West Monroe Street; thence west along said north line of West Monroe Street to the east line of South Seeley Avenue; thence north along said east line of South Seeley Avenue to the point of beginning for this exception parcel at the south line of West Madison Street, all in the city of Chicago, Cook County, Illinois.

Appendix 2.
(To Amendment No. 1 To Central West Redevelopment Area Project And Plan)

Historically Significant Properties.

The following properties within the Central West RPA have been identified as historically or architecturally significant by the Chicago Historic Resources Survey, and have been designated as "red" or "orange" buildings in that survey.

1020 -- 1064 West Adams Street

1052 -- 1052 West Adams Street

1458 -- 1458 West Adams Street

1628 -- 1628 West Adams Street

```
1630 -- 1630 West Adams Street
```

1743 -- 1743 West Adams Street

1839 -- 1839 West Adams Street

1841 -- 1841 West Adams Street

1935 -- 1939 West Adams Street

William McKinley High School, 2034 -- 2058 West Adams Street

2235 -- 2235 West Adams Street

2237 -- 2237 West Adams Street

2238 -- 2238 West Adams Street

2302 -- 2302 West Adams Street

2327 -- 2327 West Adams Street

Union Park Congregational Church, 46 -- 60 North Ashland Avenue

32 -- 40 South Ashland Avenue

The Salvation Army, 101 -- 101 South Ashland Avenue

YWCA, 105 -- 107 South Ashland Avenue

Church of the Epiphany, 201 -- 209 South Ashland Avenue

234 -- 234 South Ashland Avenue

236 -- 236 South Ashland Avenue

238 -- 238 South Ashland Avenue

213 -- 213 South Bell Avenue

215 -- 215 South Bell Avenue

217 -- 217 South Bell Avenue

Cook County Hospital, 1801 -- 1855 West Harrison Street

Pasteur Monument, 1820 -- 1820 West Harrison Street

1706 -- 1706 West Jackson Boulevard

Crane Technical High School, 2237 -- 2259 West Jackson Boulevard

Carter Harrison Statue, 1545 -- 1545 West Lake Street

Union Park Gymnasium, 1545 -- 1545 West Lake Street

Union Park Fieldhouse, 1545 -- 1545 West Lake Street

22 -- 22 South Leavitt Street

1720 -- 1720 West Madison Street

2014 -- 2020 West Madison Street

2346 -- 2346 West Madison Street

West Town State Bank, 2354 -- 2354 West Madison Street

1458 -- 1458 West Monroe Street

1524 -- 1524 West Monroe Street

1526 -- 1526 West Monroe Street

1528 -- 1528 West Monroe Street

1913 -- 1915 West Monroe Street

1943 -- 1943 West Monroe Street

2023 -- 2023 West Monroe Street

2050 -- 2050 West Monroe Street

2148 -- 2148 West Monroe Street

2150 -- 2150 West Monroe Street

2152 -- 2152 West Monroe Street

2230 -- 2230 West Monroe Street

- 2236 -- 2236 West Monroe Street
- 2251 -- 2251 West Monroe Street
- 2253 -- 2253 West Monroe Street
  - 2255 -- 2255 West Monroe Street
  - 2257 -- 2257 West Monroe Street
  - 2259 -- 2259 West Monroe Street
  - 2300 -- 2300 West Monroe Street
  - 2301 -- 2301 West Monroe Street
  - 2302 -- 2302 West Monroe Street
  - 2304 -- 2304 West Monroe Street
  - 2306 -- 2306 West Monroe Street
  - 2307 -- 2307 West Monroe Street
  - 2308 -- 2308 West Monroe Street
  - 2309 -- 2309 West Monroe Street
  - 2310 -- 2310 West Monroe Street
  - 2312 -- 2312 West Monroe Street
  - 2316 -- 2316 West Monroe Street
  - 2320 -- 2320 West Monroe Street
  - 15 -- 15 South Oakley Avenue
  - 17 -- 17 South Oakley Avenue
  - 19 -- 19 South Oakley Avenue
  - 21 -- 21 South Oakley Avenue
  - 23 -- 23 South Oakley Avenue

- 25 -- 25 South Oakley Avenue
- 111 -- 111 South Oakley Avenue
- 113 -- 113 South Oakley Avenue
- 107 -- 107 South Paulina Street
- 227 -- 227 South Racine Avenue
- 123 -- 135 South Sangamon Street
- Union Park Hotel, 1519 -- 1525 West Warren Boulevard
- 1616 -- 1618 West Warren Boulevard
- 1650 -- 1650 West Warren Boulevard
- 1652 -- 1654 West Warren Boulevard
- 1952 -- 1956 West Warren Boulevard
- 2014 -- 2014 West Warren Boulevard
- 2017 -- 2017 West Warren Boulevard
- 2018 -- 2018 West Warren Boulevard
- 2020 -- 2020 West Warren Boulevard
- 2100 -- 2100 West Warren Boulevard
- 2137 -- 2137 West Warren Boulevard
- 2141 -- 2141 West Warren Boulevard
- 2209 -- 2209 West Warren Boulevard
- 2210 -- 2210 West Warren Boulevard
- 2211 -- 2211 West Warren Boulevard
- 2212 -- 2212 West Warren Boulevard
- 2214 -- 2214 West Warren Boulevard

2215 -	- 2217	West	Warren	Boulevard	ł
--------	--------	------	--------	-----------	---

- 2216 -- 2216 West Warren Boulevard
- 2220 -- 2220 West Warren Boulevard
  - 2222 -- 2222 West Warren Boulevard
  - 2224 -- 2224 West Warren Boulevard
  - 2226 -- 2226 West Warren Boulevard
  - 2228 -- 2228 West Warren Boulevard
  - 2234 -- 2234 West Warren Boulevard
  - 2235 -- 2235 West Warren Boulevard
  - 2240 -- 2240 West Warren Boulevard
  - 2242 -- 2246 West Warren Boulevard
  - 2252 -- 2252 West Warren Boulevard
  - 2318 -- 2318 West Warren Boulevard
  - 2319 -- 2319 West Warren Boulevard
  - 2320 -- 2320 West Warren Boulevard
  - 2322 -- 2322 West Warren Boulevard
  - 2324 -- 2324 West Warren Boulevard
  - 2326 -- 2326 West Warren Boulevard
  - 2333 -- 2333 West Warren Boulevard
  - 2335 -- 2335 West Warren Boulevard
  - 1635 -- 1635 West Washington Boulevard
  - 1703 -- 1703 West Washington Boulevard
  - 1705 -- 1705 West Washington Boulevard

- 1927 -- 1927 West Washington Boulevard
- Eighth Presbyterian Church, 2000 -- 2004 West Washington Boulevard
- 2001 -- 2001 West Washington Boulevard
- 2029 -- 2029 West Washington Boulevard
- 2048 -- 2048 West Washington Boulevard
- 2050 -- 2050 West Washington Boulevard
- 2110 -- 2110 West Washington Boulevard
- 2113 -- 2113 West Washington Boulevard
- Third Church of Christ Scientist, 2149 -- 2159 West Washington Boulevard
- 2210 -- 2210 West Washington Boulevard
- 2214 -- 2214 West Washington Boulevard
- 2219 -- 2219 West Washington Boulevard
- 2229 -- 2229 West Washington Boulevard
- 2230 -- 2230 West Washington Boulevard
- 2232 -- 2232 West Washington Boulevard
- 2234 -- 2234 West Washington Boulevard
- 2235 -- 2235 West Washington Boulevard
- 2239 -- 2239 West Washington Boulevard
- St. Malachy Catholic Church, 2242 -- 2246 West Washington Boulevard
- 2251 -- 2251 West Washington Boulevard
- St. Malachy School, 2252 -- 2256 West Washington Boulevard
- 2253 -- 2253 West Washington Boulevard
- 2257 -- 2257 West Washington Boulevard

# Appendix 3. (To Amendment No. 1 To Central West Redevelopment Area Project And Plan)

Central West RPA As Amended.

Assessment Of Housing Impact.

The purpose of this section is to conduct a housing impact study for the Central West RPA and Central West Amendment RPA as set forth in the Tax Increment Allocation Redevelopment Act (the "Act"). The Act, as amended in 1999, states that, if the redevelopment plan for a redevelopment project area would result in the displacement of residents from 10 or more inhabited residential units, or if the redevelopment project area contains 75 or more inhabited residential units and the City is unable to certify that no displacement of residents will occur, the municipality shall prepare a housing impact study and incorporate the study in the separate feasibility report required by the subsection (a) of Section 11-74.4-5 (sic) [Section 11.74-4-4.1], which for the purposes hereof shall also be the "Central West Tax Increment Financing Redevelopment Project and Plan."

Because the Central West RPA was established prior to the amendment of the Tax Increment Allocation Redevelopment Act in 1999, a Housing Impact Study was not prepared as part of the original Redevelopment Project and Plan. The primary goals of the Redevelopment Plan include the creation of new retail, commercial, public/institutional and residential development on vacant and underutilized sites, the rehabilitation of existing residential buildings, and the development of a variety of housing types to meet the needs of households with a wide range of income levels. It is not the City's intent to displace existing residential units, and it is unlikely that any inhabited residential units will be removed. However, the City has elected to prepare a Housing Impact Study in order to assess the potential impact of the Amended Redevelopment Plan on residents of the Central West RPA and Central West Amendment RPA.

As set forth in the Act, Part I of the housing impact study shall include:

- (i) Data as to whether the residential units are single family or multi-family units;
- (ii) The number and type of rooms within the units, if that information is available;
- (iii) Whether the units are inhabited or uninhabited, as determined not less than 45 days before the date that the ordinance or resolution required by subsection (a) of Section 11-74.4-5 of the Act is passed; and
- (iv) Data as to the racial and ethnic composition of the residents in the inhabited residential units, which data requirement shall be deemed to be fully satisfied if based on data from the most recent federal census.

Part II of the housing impact study identifies the inhabited residential units in the proposed redevelopment project area that are to be or may be removed. If inhabited residential units are to be removed, then the housing impact study shall identify:

i. The number and location of those units that will be or may be removed;

- ii. The municipality's plans for relocation assistance for those residents in the proposed redevelopment project area whose residencies are to be removed;
- iii. The availability of replacement housing for those residents whose residences are to be removed, and identification of the type, location, and cost of the replacement housing; and
- iv. The type and extent of relocation assistance to be provided.

This information is presented below.

#### **PARTI**

#### (i) Number and Type of Residential Units

The number and type of residential buildings in the area was identified during the building condition and land use survey conducted as part of the eligibility analysis for the area. This survey, completed on February 21, 2007, revealed that the Central West RPA as amended contain 902 residential or mixed-use residential buildings containing a total of 5,757 units. The number of residential units by building type is illustrated in the table below.

	# of Buildings	# of Units
Single Family	458	458
Two-, Three- and Four-Unit Buildings	370	1,057
Multi-Unit Buildings (5+ Units)	72	4,042
Single-Room Occupancy Hotels	2	200
Total	902	5,757

#### (ii) Number and Type of Rooms within Units

In order to describe the distribution of residential units by number and type of rooms within the Central West RPA as amended, S. B. Friedman & Company analyzed 2000 Census data. These data show the distribution of units by the number of rooms within each unit and by bedroom type. The distribution of apartment sizes and bedroom types from the 2000 Census was then applied to the total number of units identified by the survey. The estimated distribution of units by bedroom type and number of rooms is summarized in the tables below.

Units by Number of Rooms	Percent, 2000 Census	Current Estimate for Central West RPA & Amendment RPA
1 room	9.7%	557
2 rooms	21.4%	1,230
3 rooms	21.5%	1,238
4 rooms	19.2%	1,103
5 rooms	13.3%	765
6 rooms	8.4%	482
7 rooms	2.5%	146
8 rooms	1.1%	66
9 or more rooms	3.0%	170
Total	100.0%	5,757

Units by Number of Bedrooms	Percent, 2000 Census	Current Estimate for Central West RPA as Amended
No bedroom	12.6%	723
1 bedroom	38.3%	2,205
2 bedrooms	27.0%	1,552
3 bedrooms	16.2%	935
4 bedrooms	3.9%	223
5 or more bedrooms	2.1%	119
Total	100.0%	5,757

ra in terrespondente de la compansión de l

#### (iii) Number-of-Inhabited-Units

According to data compiled from the survey completed by S. B. Friedman & Company on February 21, 2007, the Central West RPA as amended contain an estimated 5,757 residential units of which 313 (5.4%) are believed to be vacant. Therefore, there are approximately 5,444 total inhabited units within the redevelopment area. As required by the Act, this information was ascertained as of February 21, 2007, which is a date not less than 45 days prior to the date that the resolution required by subsection (a) of Section 11-74.4-5 of the Act was or will be passed (the resolution setting the public hearing and Joint Review Board meeting dates).

#### (iv) Race and Ethnicity of Residents

According to ESRI, a national provider of demographic data, there were an estimated 9,278 residents living within the boundaries of the Central West RPA in 2006. The race and ethnic composition of these residents is described below, per ESRI estimates.

Race	Percent, 2000 Census	Current Estimate for Central West RPA & Amendment RPA
Black or African-American Alone	83.2%	7,716
White Alone	6.9%	636
Asian Alone	7.4%	686
American Indian or Alaskan Native Alone	0.2%	15
Some Other Race Alone	1.5%	137
Two or More Races	0.9%	88
Total	100.0%	9,278

Hispanic Origin	Percent, 2000 Census	Current Estimate for Central West RPA & Amendment RPA
Hispanic	3.3%	303
Non-Hispanic	96.7%	8,975
Total	100.0%	9,278

In addition, the distribution of moderate-, low-, very low-, and very, very low-income households residing in the Central West RPA as amended was estimated using data provided by ESRL As determined by HUD, the definitions of the above-mentioned income categories, adjusted for family size, are as follows:

- i. A very, very low-income household has an adjusted income of less than 30% of the area median income;
- ii. A very low-income household earns between 30% and 50% of the area median income;
- iii. A low-income household earns between 50% and 80% of the area median; and
- iv. A moderate-income household earns between 80% and 120% of the area median.

The estimated distribution of households by income category is summarized below.

Іпсоте Капде	Percent of Households (ESRI)	Number of Households	Household Income Range (3-Person Households)
Very, very low (up to 30% AMI)	51%	2,788	\$0 - \$20,350
Very low (30% to 50% AMI)	14%	758	\$20,351 - \$33,350
Low (50% to 80% AMI)	11%	602	\$33,351 - \$53,650
Moderate (80% to 120% AMI)	10%	523	\$53,651 - \$81,480
Over 120% AMI	14%	773	\$81,481+
Total	100%	5,444	

#### PART II

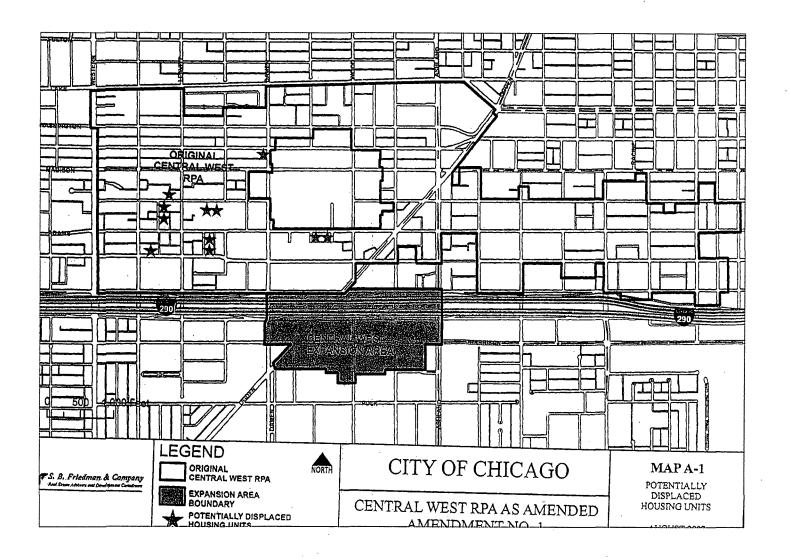
#### (i) Number and Location of Units to be Removed

The primary goals of the Redevelopment Plan include the creation of new development on vacant and underutilized sites, the rehabilitation of existing residential buildings, and the development of new housing for households with a wide range of incomes. Because of this, it is unlikely that displacement of inhabited residential units will take place. However, it is conceivable that during the remaining 16-year life of the RPA, some displacement may occur that is not anticipated at this time. Therefore, S. B. Friedman & Company employed the following three-step methodology to estimate the number of inhabited units that could potentially be removed due to redevelopment or new development over the remaining 16-year life of the Central West RPA as amended.

- i. Step one counts all inhabited residential units identified on any acquisition lists or maps included in the Central West Redevelopment Plan. No active acquisition list was identified within the Central West RPA. Therefore, it was assumed that no inhabited residential units are likely to be removed due to City acquisitions.
- ii. Step two counts the number of inhabited residential units located in buildings that are dilapidated or seriously deteriorated as defined by the Act. A survey of the Central West RPA completed in February 2007 identified nine inhabited buildings which were dilapidated or seriously deteriorated. These buildings contained a total of 17 residential units. Therefore it is possible that 17 residential units may be removed due to demolition or rehabilitation of dilapidated or seriously deteriorated buildings.
- iii. Step three counts the number of inhabited residential units that exist where the future land use indicated by the Redevelopment Plan will not include residential uses. After reviewing the Proposed Future Land Use for the Central West RPA as amended, we determined that no units will be impacted by changes to existing land uses. Therefore, the number of inhabited residential units that may be removed due to future land use change is zero.

Based on the methodology described above, S. B. Friedman & Company estimates that up to 17 inhabited residential units may be removed as a result of redevelopment projects that are undertaken in accordance with the Redevelopment Plan. The location of these units is illustrated in Map A-1 on the following page.

Based on the income distributions in and around the RPA, it is reasonable to assume that approximately 86% of households that may be displaced during the remaining life of the RPA are of moderate, low, very low, or very, very low income (i.e., 15 households). However, it is possible that up to 100% of potentially displaced households lie within these income brackets. Part II, subpart (iii) of this section discusses in detail the availability of replacement housing for households of low income or lower.



#### (ii) Relocation Plan

The City's plan for relocation assistance for those qualified residents in the Central West RPA and Central West Amendment RPA whose residences may be removed shall be consistent with the requirements set forth in Section 11-74.4-3(n)(7) of the Act. The terms and conditions of such assistance are described in subpart (iv) below. No specific relocation plan has been prepared by the City as of the date of this report.

#### (iii) Replacement Housing

In accordance with Subsection 11-74.4-3(n)(7) of the Act, the City shall make a good faith effort to ensure that affordable replacement housing located in or near the Central West RPA as amended is available for any qualified displaced residents.

To promote development of affordable housing, the Redevelopment Plan requires that developers who receive tax increment financing assistance for market-rate housing are to set aside at least 20 percent of the units to meet affordability criteria established by the City's Department of Housing. Generally, this means that income-restricted rental units should be affordable to households earning no more than 60 percent of the area median income (adjusted for family size) and for-sale units should be affordable to households earning no more than 100 percent of area median income. If, during the remaining 16-year life of the Central West RPA and Central West Amendment RPA, the acquisition plans change, the City shall make every effort to ensure that appropriate replacement housing will be found in the Redevelopment Project Area or the surrounding Near West Side, West Town, Lower West Side and East Garfield Park Community Areas.

In order to determine the availability of replacement housing for those residents who may potentially be displaced by redevelopment activity, S. B. Friedman & Company examined several data sources, including vacancy data from the 2000 U.S. Census, apartment listings from local newspapers, and housing sales data from Multiple Listing Service.

#### **Vacancy Data**

According to the 2000 Census, the 29 Block Groups surrounding and encompassing the Central West RPA as amended contained 5,320 housing units, of which 529 (9.9%) were vacant. Of these, approximately 228 were for-sale or for-rent, and 168 were rented or sold but unoccupied. For the purposes of this analysis, the term "RPA Vicinity" refers to these Block Groups. The following table shows the distribution of vacant residential units in the RPA by vacancy status, as compared to the City of Chicago as a whole.

Vacancy Status	Share of All Housing Units (RPA Vicinity)	Citywide Percentage
For rent	3.8%	3.4%
For sale	0.5%	0.8%
Rented/sold, not occupied	3.2%	0.9%
Seasonal/recreational/occasional/migrant	0.0%	0.5%
Other	2.5%	3.0%
TOTAL VACANT UNITS	9.9%	8.6%

The percentage of residential units that are vacant and awaiting rental in the RPA Vicinity is slightly more than that of the City of Chicago (3.8% vs. 3.4%), suggesting that a reasonable supply of replacement rental housing exists in the RPA Vicinity. The percentage of ownership housing units that are vacant and awaiting sale in the RPA Vicinity is comparable to that of the City as a whole, while the overall rate of residential vacancy in the RPA is slightly more than that of the City.

#### **Replacement Rental Housing**

According to information obtained from the City of Chicago by S. B. Friedman & Company, there are no current projects located within the Central West RPA as amended that will result in a loss of housing units. However, the possibility remains that some existing units may be removed in the future as a result of redevelopment activity over the remaining 16-year life of the RPA. Therefore, our firm has defined a sample of possible replacement rental housing units located within the Near West Side, West Town, Lower West Side and East Garfield Park Community Areas.

The location, type, and cost of this sample were determined through the examination of classified advertisements from the *Chicago Tribune*, *Chicago Sun Times* and *Chicago* Reader during late February and early March 2007. It is important to note that the Chicago metro-area has a rental cycle where apartments turn over at a greater rate on May 1 and October 1 of each year. These higher turnover times would likely reflect a wider variety of rental rates, unit sizes, and locations than those available in the months surveyed for this study.

The range of maximum affordable monthly rents, according to HUD standards, is shown in the following table in comparison with the advertised rents found in the above-mentioned newspaper listings.

Number of	Implied Maximum Monthly Rent (Including Utilities)  Affordable to Income Bracket					Observed	Units in
Bedrooms	Size*	Very, Very Low	Very Low	Low	Moderate	Range**	Sample
Studio	i	\$396	\$660	\$1,043	\$1,583	\$430 - \$1,163	11
1	1.5	\$424	\$707	\$1,118	\$1,697	\$417 - \$1,912	37
2	3	\$509	\$848	\$1,341	\$2,036	\$397 - \$2,547	101
3	4.5	\$588	\$980	\$1,550	\$2,352	\$706 - \$2,856	38
4	6	\$655	\$1,093	\$1,728	\$2,624	\$1,069 - \$10,559	7
. 5	7.5	\$723	\$1,206	\$1,907	\$2,895	N/A	0
6	9	\$791	\$1,320	\$2,086	\$3,167	N/A	0
Total	· · · · · · · · · · · · · · · · · · ·	/			·		. 194

Source: HUD, Chicago Tribune, Chicago Sun-Times, Chicago Reader, S. B. Friedman & Company

The table on the following page provides a detailed summary of the apartment listings found in the Chicago Tribune, Chicago Sun Times and Chicago Reader during late February and early March 2007. Since HUD affordability standards state that monthly rent, including utilities, should equal no more than 30% of gross household income, S.B. Friedman & Company has adjusted the monthly rents listed below to include utility payments using Section 8 utility cost estimates for various apartment unit sizes developed by the Chicago Housing Authority.

The sample collected by S. B. Friedman & Company contains a greater proportion of two-bedroom apartments than expected based on 2000 Census data. Approximately 53% of apartments in the sample above contain two bedrooms, as compared to 27% in the RPA Vicinity in 2000. The sample also contains fewer studios and one-bedroom apartments (29%) than expected based on the 2000 Census (51%). Overall, the sample indicates that many of these units are not affordable to very, very low-income households.

<sup>\*</sup>Derived from the number of bedrooms using HUD formulas.

<sup>\*\*</sup>Based on a random sample of apartments located in the Near West Side, West Town, Lower West Side and East Garfield Park Community Areas and advertised in the *Chicago Tribune*, *Sun Times* and Reader during late February and early March, 2007.

Central West RPA Amendment No.1
Survey of Apartment Listings in/near Central West RPA & Central West Amendment RPA

191 179 174	Street Address 1810 W. Jackson	Beds	1	Total Reat	1	Adjusted for Family and Unit Size,
179	1010 51 5 1		Heat Included	(incl Utilities)	Source	Affordable To:
179		0		\$145	Chicago Sun-Times	Very, Very Low Income or higher
	622 N. California	<del>  0</del>	<del> </del>	\$430	Chicago Sun-Times	Very Low Income or higher
1/4	1327 W. 18th	1 0	<del> </del>	\$528	Chicago Sun-Times	Very Low Income or higher
67		1 0	<del> </del>			
57	Grand & Ashland		И	\$558	Chicago Reader	Very Low Income or higher
166	1705 W. Joaquil	0_		\$580	Chicago Sun-Times	Very Low Income or higher
173	1810 W. Jackson	0		\$605	Chicago Sun-Times	Very Low Income or higher
136	Spaulding & Fullerton	0	Y	\$775	Chicago Reader	Low Income or higher
172	Washington & Kilpatrick	0	<u> </u>	\$780	Chicago Sun-Times	Low Income or higher
152	Spaulding & Potomac	0		0882	Chicago Sun-Times	Low Income or higher
140	River West	0		\$1,125	Chicago Reader	Moderate Income or higher
24	Tri-Taylor	0	N	\$1,163	Chicago Reader	Moderate Income or higher
175	1401 W. Roosevelt	1 1	Y	\$417	Chicago Sun-Times	Very, Very Low Income or higher
27	Harrison & Racine	1	Y	\$537	Chicago Reader	Very Low Income or higher
26	Harrison & Loomis	1	N	\$557	Chicago Reader	Very Low Income or higher
7	2725 S. Bonfield	1 -	Y	\$637	Chicago Reader	Very Low Income or higher
171	2700 W. Lake	1		\$637	Chicago Sun-Times	Very Low Income or higher
168	Kedzie & Chicago	1		\$647	Chicago Sun-Times	Very Low Income or higher
8	1707 S. Racine	1	N	\$672	Chicago Reader	Very Low Income or higher
187	3059 W. Flournoy	1		\$687	Chicago Sun-Times	Very Low Igcome or higher
53	Warren & Damen	1 1	N	\$782	Chicago Reader	Low Income or higher
54	Warren & Damen	1	N	\$782	Chicago Reader	Low Income or higher
55	Warren & Damen	<del>                                     </del>	N	\$782	Chicago Reader	Low Income or higher
71	1647 W. Beach	<del>                                     </del>	<del> </del>	\$802	Chicago Reader	Low Income or higher
93	Bosworth & Blackhawk	1 1	<del> </del>	\$812	Chicago Reader	Low Income or higher
141	Ukrainian Village	1 1	<del> </del>	\$832	Chicago Reader	Low Income or higher
	3401 S. Claremont	<del>                                     </del>	Y	\$837	Chicago Reader	Low Income of higher
<u>1</u> 51	1111 W. 15th St.	<del>                                     </del>	Ÿ	\$837	Chicago Reader	Low Income or higher
74	River West	+	Y	\$837		Low Income or nigner  Low Income or higher
	Wicker Park	1 1	<u> </u>		Chicago Reader	Low Income or higher
113	***************************************	<del></del>	L	\$837	Chicago Reader	<u> </u>
	Division & Damen	1 1	<del></del>	\$837	Chicago Reader	Low Income or higher
	Taylor & Leavitt	1_1_	Y	\$862	Chicago Reader	Low Income or higher
	Medical Center	1	<b> </b>	\$862	Chicago Tribune	Low Income or higher
	1738 W. Division		И	\$897	Chicago Reader	Low Income or higher
	Loomis & Greenview	1	Y	\$962	Chicago Reader	Low Income or higher
	Thomas & Greenview	1	Y	\$962	Chicago Reader	Low Income or higher
	Erie & Damen	1	N	\$982	Chicago Reader	Low Income or higher
	Ogden & Ohio	1	Y	\$1,017	Chicago Reader	Low Income or higher
36	Nobel & Chestnut	<u> </u>	· Y	\$1,017	Chicago Reader	Low Income or higher
. 14	Near West	1	Y	\$1,087	Chicago Reader	Low Income or higher
185	West Loop	1		\$1,087	Chicago Tribune	Low Income or higher
183	University Village	1		\$1,137	Chicago Tribune	Moderate Income or higher
82	Bosworth & Blackhawk	1		\$1,187	Chicago Reader	Moderate Income or higher
	Nobel & Augusta	1	N	\$1,282	Chicago Reader	Moderate Income or higher
	Paulina & Potomac	1		\$1,532	Chicago Reader	Moderate Income or higher
	933 W. Van Buren	1		\$1,537	Chicago Tribune	Moderate Income or higher
	Greektown	- i	N	\$1,632	Chicago Reader	Moderate Income or higher
	Madison & Morgan	i	N N	\$1,677	Chicago Reader	Moderate Income or higher
<del>- ''</del>	comment or mixeball	<del>                                     </del>	<del></del>	\$1,077	CHICAGO NEGUES	Not affordable to households of
132	Milwaukee & Hogore	1 . 1	Y	¢1 012	Chicago Beader	moderate income or less
	Chicago & Leavitt	2	- <del>1</del>	\$1,912 \$397	Chicago Reader Chicago Reader	Very, Very Low Income or higher

Central West RPA Amendment No.1
Survey of Apartment Listings in/near Central West RPA & Central West Amendment RPA

	T	<del></del>		Total Reat	<del></del>	Adjusted for Family and Unit Size,
	Street Address	Beds	Heat Included	(ind Villides)	Source	Affordable To:
159	310 N. Pinc	2		\$415	Chicago Sun-Times	Very, Very Low Income or higher
155	1253 S. Kedzie	2		\$597	Chicago Sun-Times	Very Low Income or higher
156	1337 N. Kildaire	2		\$622	Chicago Sun-Times	Very Low Income or higher
102	Ashland & Division	2		\$647	Chicago Reader	Very Low Income or higher
157	2900 W. Madison	2		\$697	Chicago Sun-Times	Very Low Income or higher
192	2900 W. Madison	2		\$697	Chicago Sun-Times	Very Low Income or higher
160	318 N. Pinc	2	1	\$700	Chicago Sun-Times	Very Low Income or higher
4	Pilsen	2	Y	\$747	Chicago Reader	Very Low Income or higher
170	2700 W. Lake	2		\$747	Chicago Sun-Times	Very Low Income or higher
124	Damen & North	2		\$772	Chicago Reader	Very Low Income or higher
100	856 N. Mozart	2		\$797	Chicago Reader	Very Low Income or higher
169	1520 S. Christiana	2		\$797	Chicago Sun-Times	Very Low Income or higher
193	2901 W. Madison	2		\$797	Chicago Sun-Times	Very Low Income or higher
5	Pilsen	2	N	\$802	Chicago Reader	Very Low Income or higher
128	651 N. Paulina	2	1	\$822	Chicago Reader	Very Low Income or higher
40	Huron & Leavitt	2	Y	\$847	Chicago Reader	Very Low Income or higher
188	3059 W. Flourney	2	t	\$847	Chicago Sun-Times	Very Low Income or higher
61	734 N. Throop	2	N	\$852	Chicago Reader	Low Income or higher
68	North & Oakley	2	N	\$852	Chicago Reader	Low Income or higher
105	Campbell & Chicago	2		\$877	Chicago Reader	Low Income or higher
96	Ohio & Noble	2	Y	\$897	Chicago Reader	Low Income or higher
119	2149 W. Walton	. 2	· · · · · ·	\$897	Chicago Reader	Low Income or higher
163	2140 W. Race	2		\$897	Chicago Sun-Times	Low Income or higher
176	1401 W. Roosevelt	2	Y	\$897	Chicago Sun-Times	Low Income or higher
133	530 N. Ashland	2		\$922	Chicago Reader	Low Income or higher
42	Maplewood & Chicago	2	, Y	\$937	Chicago Reader	Low Income or higher
2	Archer & Halsted	2	N	\$952	Chicago Reader	Low Income or higher
49	Iowa & Campbell	2	N	\$952	Chicago Reader	Low Income or higher
130	1231 N. Grecaview	2	Y	\$992	Chicago Reader	Low Income or higher-
115	Western & Division	2		\$997	Chicago Reader	Low Income or higher
167	Near United Center	2		\$997	Chicago Sun-Times	Low Income or higher
189	Near United Center	2		\$997	Chicago Sun-Times	Low Income or higher
47	2651 W. Thomas	2	N	\$997	Chicago Reader	Low Income or higher
92	942 N. Washtenaw	2		\$1,027	Chicago Reader	Low Income or higher
146	1839 W. Wabansia	. 2		\$1,027	Chicago Reader	Low Income or higher
112	Damen & Augusta	2	Y	\$1,037	Chicago Reader	Low Income or higher
114	Wicker Park	2		\$1,047	Chicago Reader	Low Income or higher
9	18th & Throop	2	N	\$1,052	Chicago Reader	Low Income or higher
50	University Village	2	N	\$1,052	Chicago Reader	Low Income or higher
65	Near United Center	2	N	\$1,052	Chicago Sun-Times	Low Income or higher
15	Huron & Noble	2	N	\$1,077	Chicago Reader	Low Income or higher
23	1333 S. California	2	N	\$1,077	Chicago Reader	Low Income or higher
38	Hoyne & Chicago	2	Y	\$1,097	Chicago Reader	Low Income or higher
46	Hoyne & Chicago	2	Y	\$1,097	Chicago Reader	Low Income or higher
143	Western & Superior	2		\$1,097	Chicago Reader	Low Income or higher
3	Pilsen	2	N	\$1,102	Chicago Reader	Low Income or higher
76	Division & Hermitage	1 2		\$1,122	Chicago Reader	Low Income or higher
118	1449 W. Huroa	2	Y	\$1,142	Chicago Reader	Low Income or higher
127	2432 W. Cortez	2	<del></del> }	\$1,142	Chicago Reader	Low Income or higher

Central West RPA Amendment No.1
Survey of Apartment Listings in/near Central West RPA & Central West Amendment RPA

				Total Rent		Adjusted for Family and Unit Siz
Stree	t Address	Beds	Heat Included	(ind Utilities)	Source	Affordable To:
94 542 1	V. Ashland	2	Y	\$1,147	Chicago Reader	Low Income or higher
	N. Oakley	2		\$1,147	Chicago Reader	Low Income or higher
	d & North	2		\$1,147	Chicago Reader	Low Income or higher
	er Park	2	<u> </u>	\$1,147	Chicago Reader	Low Income or higher
	V. Ashland	2		\$1,242	Chicago Reader	Low Income or higher
	itt & Thomas	2	Y	\$1,247	Chicago Reader	Low Income or higher
	W. Huroa	2		\$1,247	Chicago Reader	Low Income or higher
	W. Division	2	Y	\$1,247	Chicago Reader	Low Income or higher
	en & lowa	2		\$1,272	Chicago Reader	Low lacome or higher
	on & Washtenaw	2		\$1,297	Chicago Reader	Low Income or higher
77 Marsi	hfield & Hadden	2	Y	\$1,297	Chicago Reader	Low Income or higher
	N. Hermitage	2		\$1,297	Chicago Reader	Low Income or higher
	itt & Cortez	2	Y	\$1,297	Chicago Reader	Low Income or higher
	l, Elston	2		\$1,347	Chicago Reader	Moderate Income or higher
	n & Washtenaw	2		\$1,347	Chicago Reader	Moderate Income or higher-
	W. Washborne	2	1	\$1,347	Chicago Tribune	Moderate Income or higher
110 2027	W. Division	2		\$1,397	Chicago Reader	Moderate Income or higher
	tenaw & Augusta	2	И	\$1,402	Chicago Reader	Moderate Income or higher
86 River		2	Y	\$1,422	Chicago Reader	Moderate Income or higher
33 Wind	hester & Augusta	2	Y	\$1,447	Chicago Reader	Moderate Income or higher
78 2207	W. Walton	2		\$1,447	Chicago Reader	Moderate Income or higher
80 1471	N. Milwaukee	2		\$1,447	Chicago Reader	Moderate Income or higher
129 1810	N. Wood	2		\$1,447	Chicago Reader	Moderate Income or higher
81 Noble	& Greenview	2	Y	\$1,497	Chicago Reader	Moderate Income or higher
122 Wind	bester & Bloomingdale	2	Υ	\$1,497	Chicago Reader	Moderate Income or higher
62 847 N	l. Marshfield	2	N	\$1,502	Chicago Reader	Moderate Income or higher
43 Oakle	ry & Chicago	2	Y	\$1,507	Chicago Reader	Moderate Income or higher
	& Evergreen	2		\$1,522	Chicago Reader	Moderate Income or higher
***	N. Damen	2	Y	\$1,542	Chicago Reader	Moderate Income or higher
	S. Blue Island Avenue	2	Y	\$1,547	Chicago Reader	Moderate Income or higher
	ukke & North	2	Y	\$1,597	Chicago Reader	Moderate Income or higher
	een & Lake	2	Y	\$1,697	Chicago Reader	Moderate Income or higher
	N. Cleaver	2	Y	\$1,697	Chicago Reader	Moderate Income or higher
	& Augusta	2	Y	\$1,697	Chicago Reader	Moderate Income or higher
	nukee & Chicago	2	N	\$1,702	Chicago Reader	Moderate Income or higher
	ot & Bloomingdale	2		\$1,747	Chicago Reader	Moderate Income or higher
	& Potomac	2	Y	<b>\$1,797</b>	Chicago Reader	Moderate Income or higher
	een & Lake	2	Y	\$1,847	Chicago Reader	Moderate Income or higher
126 Buckt		2	Y	\$1,847	Chicago Reader	Moderate Income or higher
	W. Eric	2		\$1,847	Chicago Reader	Moderate Income or higher
	ta & Leavitt	2	Y	\$1,897	Chicago Reader	Moderate Income or higher
	ukee & Division	2	N	\$1,902	Chicago Reader	Moderate Income or higher
22 Halsto	d & Grand	2	N	\$2,002	Chicago Reader	Moderate Income or higher
1				1		Not affordable to households of
97 Ashlar	nd & Division	2		\$2,047	Chicago Reader	moderate income or less
}			1	}		Not affordable to households of
20 Racino	& Grand	2	N	\$2,202	Chicago Reader	moderate income or less
1	1	- 1	l			Not affordable to households of
125 2132 V	W. Evergrees	2		\$2,247	Chicago Reader	moderate income or less
1			1	1		Not affordable to households of
34 Milwa	ukce & Division	2	N	\$2,302	Chicago Readei	moderate income or less
- 1	1		ı	j		Not affordable to households of
135 Milwa	ukee & Division	2	Y	\$7,347	Chicago Reader	moderate income or less
			T		- · · -	Not affordable to households of
142 Racine	& Grand	2	l	\$2,347	Chicago Reader	moderate income or less
- T						Not affordable to households of
II Rooses	relt & Racine	2	N	\$2,352	Chicago Reader	moderate income or less
						Not affordable to households of
37 Bishop	& Ohio	2	Y	\$2,547	Chicago Reader	moderate income or less
	. Kodzie	3		\$706	Chicago Sun-Times	Very Low Income or higher
	V. Madison	3		\$806	Chicago Sun-Times	Very Low Income or higher
	. Komensky	3	Y	\$956	Chicago Sun-Times	Very Low Income or higher

Central West RPA Amendment No.1
Survey of Apartment Listings in/near Central West RPA & Central West Amendment RPA

	<del></del>			Total Rent		Adjusted for Family and Unit Size,
ł	Street Address	Beds	Heat lactuded	(iacl Utilities)	Source	Affordable To:
164	2707 W. Lexington	3		\$1,106	Chicago Sun-Times	Low Income or higher
90	Ukrainian Village	3		\$1,151	Chicago Reader	Low Income or higher
29	Western & Ashland	3	Y	\$1,156	Chicago Reader	Low Income or higher
30	Western & Roosevelt	3	Y	\$1,156	Chicago Reader	Low Income or higher
161	1234 S. Karlov	3	1	\$1,156	Chicago Sun-Times	Low Income or higher
162	Ukrainian Village	3	1	\$1,156	Chicago Sun-Times	Low Income or higher
180	Medical Center	3		\$1,156	Chicago Tribune	Low Income or higher
184	Near West	3		\$1,156	Chicago Tribune	Low Income or higher
186	740 S. California	3	Y	\$1,231	Chicago Sun-Times	Low Income or higher
66	740 S. California	3	N	\$1,297	Chicago Sun-Times	Low Income or higher
28	Lexington & Washtenaw	3	Y	\$1,356	Chicago Reader	Low Income or higher
41	Chicago & Leavitt	3	Y	\$1,356	Chicago Reader	Low Income or higher
91	1043 W. Grand	3		\$1,405	Chicago Reader	Low Income or higher
10	1835 S. Loomis	3	Y	\$1,406	Chicago Reader	Low Income or higher
. 70	Damen & Division	3		\$1,456	Chicago Reader	Low Income or higher
75	1104 N. Oakley	3	1	\$1,456	Chicago Reader	Low Income or higher
120	1500 W. Chestnut	3	Y	\$1,456	Chicago Reader	Low Income or higher
31	Walton & Ashland	3	N	\$1,522	Chicago Reader	Low Income or higher
149	Madison & Western	3	Y	\$1,606	Chicago Reader	Moderate Income or higher
18	Walton & Greenwood	3	Y	\$1,656	Chicago Reader	Moderate Income or higher
85	Leavitt & Cortez	3	Y	\$1,756	Chicago Reader	Moderate Income or higher
95	2123 W. Schiller	3	<del>`</del>	\$1,851	Chicago Reader	Moderate Income or higher
98	2024 W. Potomac	3		\$1,856	Chicago Reader	Moderate Income or higher
148	2001 W. Washington	3	· · · · · ·	\$1,856	Chicago Reader	Moderate Income or higher
137	Division & Damen	3	Y	\$2,006	Chicago Reader	Moderate Income or higher
56	Fulton & Morgan	3	Ÿ	\$2,056	Chicago Reader	Moderate Income or higher
177	712 S. Western	3	<del></del>	\$2,056	Chicago Sun-Times	Moderate Income or higher
16	Ada & Grand	3	N	\$2,072	Chicago Reader	Moderate Income or higher
1111	131 N. Maryland	3		\$2,106	Chicago Reader	Moderate Income or higher
13	Sangamon & Fulton	3	N	\$2,122	Chicago Reader	Moderate Income or higher
39	Motzart & Division	3	N	\$2,222	Chicago Reader	Moderate Income or higher
		<del></del>			C	Not affordable to households of
116	Chicago & Damen	3	Y	\$2,556	Chicago Reader	moderate income or less
	Calco Bo Co De Calco	1 -		42,550		Not affordable to households of
87 ·	Wicker & Damen	3	Y }	\$2,756	Chicago Reader	moderate income or less
		<del>  </del>		V-5,139	THE PARTY AND ADDRESS OF THE PARTY OF THE PA	Not affordable to households of
84	Wolcott & Augusta	3	1	\$2,856	Chicago Reader	moderate income or less
190	3113 W. Roosevelt	4		\$1,069	Chicago Sun-Times	Very Low Income or higher
165	1400 S. Spaulding	4		\$1,344	Chicago Sun-Times	Low Income or higher
6	1908 S. Canalport	4	N	\$1,751	Chicago Reader	Moderate Income or higher
178	2810 W. Warren	4		\$1,769	Chicago Sun-Times	Moderate Income or higher
150	Leavitt & Jackson	1 4	Y	\$1,919	Chicago Reader	Moderate Income or higher
134	Eventure of Sevendul	1		91,515	CHICAGO MEMBER	Not affordable to households of
73	1433 N. Leavitt	1 4 1	į	\$2,669	Chicago Reader	moderate income or less
	1433 In Ecariti	<del>- </del>		<b>32,007</b>	Cucugo Neurer	Not affordable to households of
147	Huron & Grand	1 , 1	1	\$10.550	Chicago Pander	moderate income or less
21		N/A	- N	\$10,559	Chicago Reader	N/A
· 21	Hubbard & Hermitage	NVA ]		\$1,500	Chicago Reader	liav

S. B. Friedman & Company has also researched the availability of subsidized and income-restricted housing in and near the Central West RPA as amended. According to data provided by the Illinois Housing Development Authority (IHDA), there are at least 1,668 units of income-restricted housing in the Near West Side, West Town, Lower West Side and East Garfield Park Community Areas.

#### Replacement For-Sale Housing

In order to determine the availability of replacement for-sale housing for those home owners who may potentially be displaced, S. B. Friedman & Company reviewed data available from the Multiple Listing Service (MLS) of Northern Illinois which lists most of the currently active for-sale properties in the Northern Illinois region, as well as historical data listing housing sales within the region over the past three years. The following table summarizes housing sales for detached and attached (condominium and town home) residential units within the Near West Side, West Town, Lower West Side and East Garfield Park Community Areas since January 1, 2005. As the table illustrates, the number of units recently sold in or near the Central West RPA as Amended far exceeds the number of potentially displaced units calculated above.

	Comple	Completed Sales				
Year	Detached	Attached				
2005	270	3,481				
2006	246	3,792				
2007	53	902				
Total	569	8,175				

In addition, S. B. Friedman & Company researched those properties which are currently listed for sale through the MLS of Northern Illinois in the same Community Areas identified above. Detail regarding the asking price for these units is provided in the table below:

	Currently Active Properties (as of May 8, 2007)		
Price Range	Detached Attache		
<b>\$50,000-\$99,99</b> 9	1.	2	
\$100,000-\$149,999	3	9	
<b>\$150,000-\$</b> 199,999	3	61	
<b>\$200,000-\$</b> 249,999	7	236	
\$250,000-\$299,999	23	385	
\$300,000-\$349,999	16	355	
<b>\$350,000-\$399,99</b> 9	18	351	
<b>\$400,000-\$449,99</b> 9	15	256	
<b>\$450,000</b> - <b>\$</b> 499,999	16	169	
\$500,000+	143	334	
Total	245	2,158	

Based on the available data, it appears that there are a wide range of for-sale housing options available at a variety of price points in the immediate vicinity of the Central West RPA as Amended. Therefore, it can be reasonably assumed that the rental and for-sale residential markets for the Community Areas in and around the Central West RPA as amended should be adequate to furnish needed replacement housing for those residents that may potentially be displaced because of redevelopment activity within the RPA. There are no planned redevelopment projects that will reduce the number of residential units within the RPA, and those types of mixed-use projects

which might be proposed in accordance with the Redevelopment Plan may include new residential units. Therefore, it is assumed that any displacement caused by activities as part of the Redevelopment Plan could potentially occur simultaneously with the development of new housing, either rental or for-sale. As a result, there could potentially be a net gain of residential units within the RPA. Furthermore, it is likely that any displacement of units would occur incrementally over the remaining 16-year life of the RPA as individual development projects are initiated.

#### (iv) Relocation Assistance

In the event that the implementation of the Plan results in the removal of residential housing units in the Project Area occupied by low-income households or very low-income households, or the displacement of low-income households or very low-income households from such residential housing units, such households shall be provided affordable housing and relocation assistance not less than that which would be provided under the federal Uniform Relocation Assistance and Real Property Acquisition Policies Act of 1970 and the regulations hereunder, including the eligibility criteria. Affordable housing may be either existing or newly constructed housing. The City shall make a good faith effort to ensure that this affordable housing is located in or near the Project Area.

As used in the above paragraph, "low-income households," "very low-income households," and "affordable housing" have the meanings set forth in Section 3 of the Illinois Affordable Housing Act, 310 ILCS 65/3 et seq., as amended. As of the date of this study, these statutory terms are defined as follows:

- (i) "Low-income household" means a single person, family, or unrelated persons living together whose adjusted income is more than 50% but less than 80% of the median income of the area of residence, adjusted for family size, as such adjusted income and median income are determined from time to time by the United States Department of Housing and Urban Development ("HUD") for purposes of Section 8 of the United States Housing Act of 1937;
- (ii) "Very low-income household" means a single person, family, or unrelated persons living together whose adjusted income is not more than 50% of the median income of the area of residence, adjusted for family size, as so determined by HUD; and
- (iii) "Affordable housing" means residential housing that, so long as the same is occupied by low-income households or very low-income households, requires payment of monthly housing costs, including utilities other than telephone, of no more than 30% of the maximum allowable income for such households, as applicable.

The City of Chicago will make a good faith effort to relocate these households to affordable housing located in or near the Central West RPA as amended, and will provide relocation assistance not less than that which would be provided under the federal Uniform Relocation Assistance and Real Property Policies Act of 1970.

#### Central West Expansion RPA.

### 2006 Equalized Assessed Values. (Page 1 of 104)

No.	No. Draf		06 Assessed	2006 Equalized		
	PIN		Value	+	sessed Value	
1_	17-18-234-010-0000	\$	<del>_</del>	\$		
2	17-18-234-023-0000	\$	<u> </u>	\$		
3	17-18-235-011-0000	\$	<u> </u>	\$		
4	17-18-235-014-0000	\$		\$	<u> </u>	
5	17-18-235-025-0000	\$	<u>-</u> _	\$	· · -	
6	17-18-235-026-0000	\$		\$	<u> </u>	
7	17-18-236-015-0000	\$.		\$	. <u>-</u>	
8	17-18-238-001-0000	\$		\$		
9	17-18-239-007-0000	\$	· <u>-</u>	\$	<u>-</u>	
10	17-18-239-017-0000	\$	· -	\$	·	
11	17-18-239-019-0000	\$	255,134	\$	690,801	
12	17-18-239-020-0000	.\$		\$	<u> </u>	
13	17-18-240-009-0000	\$	· <u> </u>	\$		
14	17-18-240-025-0000	\$	<u> </u>	\$	·	
15	17-18-240-026-0000	\$	-	\$		
16	17-18-241-006-0000	\$	-	\$		
17_	17-18-241-013-0000	-\$	-	\$	<u> </u>	
18	17-18-241-014-0000	\$	-	\$		
19	17-18-242-021-0000	\$	<del>-</del>	\$		
20	17-18-242-022-0000	\$		\$		
21	17-18-242-023-0000	\$		\$		
22	17-18-242-024-0000	\$		\$		
23	17-18-243-006-0000	\$		\$	• •	
24	17-18-243-014-0000	\$	-	\$	-	
25	17-18-243-019-0000	\$	-	\$	:_	
26	17-18-243-020-0000	\$	-	\$	-	
27	17-18-243-021-0000	\$		\$		
28	17-18-243-022-0000	\$	-	\$	-	
29	17-18-244-042-0000	\$	1,921,704	\$	5,203,206	
30	17-18-246-001-0000	\$	196,703	\$	532,593	
31	17-18-247-001-0000	\$	-	\$	-	
32	17-18-247-002-0000	\$	_	\$		
33	17-18-247-005-0000	\$		\$		
34	17-18-247-006-0000	S		\$	-	
35	17-18-248-001-0000	\$		\$		
36	17-18-248-002-0000	\$	<del></del>	\$	<del></del>	
<del></del>	17-18-248-003-0000	\$	106.019	\$	207.054	
37	17-18-248-003-0000	\$	106,018	<u> </u>	287,054	

#### Central West Expansion RPA.

### 2006 Equalized Assessed Values. (Page 2 of 104)

No.	PIN	2006 Assessed Value	2006 Equalized Assessed Value
39	17-18-249-001-0000	\$ -	\$ -
40	17-18-249-002-0000	\$ -	\$ -
41	17-18-249-003-0000	s -	\$ -
42	17-18-249-005-0000	\$ -	\$ -
43	17-18-249-006-0000	\$ -	\$ -
44	17-18-249-007-0000	\$ -	\$ -
45	17-18-250-001-0000	\$ -	<u> </u>
46	17-18-250-002-0000	\$ -	<u> </u>
47	17-18-250-003-0000	\$ -	\$ -
48	17-18-250-004-0000	\$ -	<del></del>
49	17-18-250-005-0000	\$	\$ -
50	17-18-250-006-0000	\$ -	\$ -
51	17-18-250-007-0000	\$ -	\$ -
52	17-18-250-008-0000	\$ -	\$ -
53	17-18-250-010-0000	\$ -	\$
54	17-18-250-015-0000	\$ -	<u> </u>
55	17-18-250-016-0000	\$ -	\$ -
56	17-18-250-017-0000	\$ -	·\$ -
57	17-18-251-003-0000	\$ -	\$ -
58	17-18-252-001-0000	\$ -	\$ -
59	17-18-252-005-0000	\$ -	\$ -
60	17-18-252-009-0000	\$ -	\$
61	17-18-252-010-0000	\$ -	\$ -
62	17-18-401-064-0000	\$ -	\$ -
63	17-18-401-065-0000	\$ -	\$ -
64.	17-18-402-001-0000	\$ -	\$ -
65	17-18-402-002-0000	\$ -	\$ -
66	17-18-402-010-0000	\$ -	\$ -
67	17-18-402-021-0000	\$ -	\$ -
68	17-18-402-025-0000	\$ -	\$ -
69	17-18-402-026-0000	\$ -	\$ -
70	17-18-402-032-0000	\$ -	\$ -
71	17-18-402-033-0000	-	\$ -
72	17-18-402-034-0000	\$ -	\$ -
73	17-18-402-035-0000	-	\$ -
74	17-18-402-036-0000	\$ -	\$ -
75	17-18-402-038-0000	\$ -	\$ -
76	17-18-403-001-0000	\$ -	\$ -
77	17-18-404-001-0000	\$ -	\$ -
78	17-18-404-002-0000	\$ -	\$ -
79	17-18-404-003-0000	\$ -	\$ -
80	17-18-404-004-0000	\$ -	\$ -
81	17-18-404-005-0000	\$ -	\$ -
82	17-18-404-006-0000	\$ -	•
83	17-18-404-008-0000	\$ -	,
<del></del>	17-18-404-009-0000	\$ -	-

Central West Expansion RPA.

### 2006 Equalized Assessed Values. (Page 3 of 104)

No.	No. PIN		06 Assessed Value	2006 Equalized Assessed Value	
85	17-18-404-010-0000	\$		\$	-
86	17-18-404-011-0000	\$		\$	······································
87	17-18-404-012-0000	\$		\$	
88	17-18-404-013-0000	\$		\$	
89	17-18-404-014-0000	\$		\$	
90	17-18-404-015-0000	\$		s	<del> </del>
91	17-18-404-017-0000	\$	<del></del>	\$	
92	17-18-404-018-0000	\$		\$	
93	17-18-405-016-0000	\$	· .	\$	<del>-</del> ,
94	17-18-405-022-0000	\$		\$	
95	17-18-405-023-0000	\$		.\$	<del></del>
96	17-18-405-024-0000	\$		\$	
. 97	17-18-405-025-0000	\$		\$	-
98	17-18-405-026-0000	\$		\$	<del></del>
99	17-18-405-027-0000	\$		\$	<del> </del>
100	17-18-405-031-0000	\$	1,793,547	\$	4,856,208
101	17-18-405-032-0000	\$	7,055	\$	19,102
102	17-18-405-034-0000	\$	-	\$	-
103	17-18-405-035-0000	\$		\$	-
104	17-18-405-036-0000	\$	1,751,854	\$	4,743,320
105	17-18-405-037-0000	\$	1,401,843	\$	3,795,630
106	17-18-405-038-0000	\$	1,195,698	\$	3,237,472
107	17-18-406-027-0000	\$	-	\$	-
108	17-18-406-028-0000	\$		\$	<u>-</u>
109	17-18-406-029-0000	\$	-	\$	_
110	17-18-407-032-0000	\$	-	\$	_
111	17-18-408-027-0000	-\$	-	\$	-
112	17-18-408-032-0000	\$	-	\$	
113	17-18-409-034-0000	\$	_	\$	-
114	17-18-500-020-0000	\$		\$	
115	17-18-500-021-0000	\$	-	\$	-
116	17-18-500-022-0000	\$		\$	
117	17-18-500-023-0000	\$	-	\$	-
118	17-18-500-024-0000	\$	-	\$	<u>-</u>
119	17-18-500-025-0000	\$	-	\$	_
120	17-18-500-026-0000	\$		\$	
121	17-18-500-027-0000	\$	-	\$	
122	17-18-500-028-0000	\$	_	\$	-
123	17-18-500-029-0000	\$	-	\$	
124	17-18-500-030-0000	\$	-	\$	-
125	17-18-500-031-0000	\$	_	\$	-
126	17-18-500-032-0000	\$	_	\$	-
127	17-18-500-033-0000	\$		\$	
128	17-18-500-034-0000	\$		\$.	_
129	17-18-500-035-0000	\$		\$	
130	17-18-500-036-0000	\$		\$	

Central West Expansion RPA.

#### 2006 Equalized Assessed Values. (Page 4 of 104)

No.	PIN	2006 Assessed 2006 Equalize PIN Value Assessed Value			
131	17-18-500-037-0000	\$	-	\$	
132	17-18-500-038-0000	\$	-	\$	-
133	17-18-500-039-0000	\$	-	\$	_
134	17-18-500-040-0000	\$		\$	
135	17-18-500-041-0000	\$	-	\$	_
136	17-18-500-042-0000	\$		\$	-
137	17-18-500-043-0000	\$	-	\$	-
138	17-18-500-044-0000	\$	-	\$	
139	17-18-502-001-0000	\$	<u>-</u>	\$	-
140	17-18-502-002-0000	\$		\$	
141	17-18-502-003-0000	\$		\$	<del>-</del>
142	17-18-502-004-0000	\$		\$	
143	17-18-502-005-0000	\$		\$	-
144	17-18-502-006-0000	\$	<u> </u>	\$	
	TOTAL:	\$	8,629,556	\$	23,365,386

#### Original Central West RPA Certified Base Equalized Assessed Values (2006 Report)

			Equalized
No.	PIN		sed Value
1	17-07-316-001-0000	\$	9,855
2	17-07-316-002-0000	\$	6,149
. 3	17-07-316-003-0000	\$	76,405
4	17-07-316-004-0000	\$	18,305
5	17-07-316-005-0000	\$	2,154
6	17-07-316-006-0000	\$	2,160
7.	17-07-316-007-0000	\$	2,010
8	17-07-316-008-0000	\$	2,010
9	17-07-316-009-0000	\$	14,468
10	17-07-316-010-0000	\$	36,313
11	17-07-316-011-0000	\$	-
12	17-07-316-022-0000	\$	7,941
13	17-07-316-023-0000	\$	6,289
14	17-07-316-024-0000	\$	4,061
15	17-07-316-025-0000	\$	4,286
16	17-07-316-026-0000	\$	4,076
17	17-07-316-027-0000	\$	3,974
18	17-07-316-028-0000	\$	2,418
19	17-07-316-029-0000	\$	- 1
20	17-07-316-030-0000	\$	-
21	17-07-316-031-0000	\$	-
22	17-07-316-032-0000	\$	-
23	17-07-316-042-0000	\$	-
24	17-07-316-043-0000	\$_	
25	17-07-316-048-0000	\$	

Central West Expansion RPA.

2006 Equalized Assessed Values. (Page 5 of 104)

<del></del>	T	Rase	Equalized
No.	PIN		ssed Value
26	17-07-316-052-0000	\$	-
27	17-07-316-053-0000	\$	<del></del>
28	17-07-316-054-0000	\$	<del>-</del>
29	17-07-316-055-0000	\$	
30	17-07-316-056-0000	\$	
31	17-07-320-002-0000	\$	5,190
32	17-07-320-003-0000	\$	6,801
33	17-07-320-004-0000	\$	1,831
34	17-07-320-005-0000	\$	6,589
35	17-07-320-006-0000	-   \$	13,581
36	17-07-320-007-0000	\$	8,723
37	17-07-320-009-0000	- <del>-</del> \$	9,464
	17-07-320-010-0000	\$	3,494
38	17-07-320-011-0000	\$	2,694
40	17-07-320-012-0000	\$	2,729
41	17-07-320-013-0000	\$	2,744
41	17-07-320-013-0000	\$	· 2,779
42	17-07-320-015-0000	\$.	2,117
44	17-07-320-016-0000	\$	
45	17-07-320-017-0000	\$	<del></del>
46	17-07-320-021-0000	\$	8,388
47	17-07-320-022-0000	\$	7,810
48	17-07-320-022-0000	\$	2,091
49	17-07-320-024-0000	\$	1,979
50	17-07-320-025-0000	\$	1,979
51	17-07-320-026-0000	\$	8,499
52	17-07-320-027-0000	\$	13,278
53	17-07-320-028-0000	\$	9,129
54	17-07-320-029-0000	\$	23,398
55	17-07-320-032-0000	\$	
56	17-07-320-033-0000	\$	
57	17-07-320-034-0000	\$	·
58	17-07-320-036-0000	\$	58,986
59	17-07-320-038-0000	\$	196,629
60	17-07-320-041-1001	\$	755
	17-07-320-041-1002	\$	755
61	17-07-320-041-1003	\$	1,133
	17-07-320-041-1004	\$	1,133
63	17-07-320-041-1005	\$	660
<del></del>	17-07-320-041-1006	\$	621
65	17-07-320-041-1007	\$	574
66	17-07-321-002-0000	\$	3/4
. 67			
68	17-07-321-022-0000	\$	
69	17-07-321-023-0000	\$	
<del></del> -	17-07-321-024-0000	\$	
71	17-07-321-025-0000	\$	

Central West Expansion RPA.

### 2006 Equalized Assessed Values. (Page 6 of 104)

No.	PIN		Equalized sed Value
72	17-07-321-026-0000	S	scu value
73	17-07-321-027-0000	\$	1,905
74	17-07-321-028-0000	\$	1,505
	17-07-321-029-0000		
75		\$	
76	17-07-321-030-0000 17-07-321-031-0000	\$	6,673
77		-   \$	9,423
78	17-07-321-032-0000	\$	14,310
79	17-07-321-033-0000	\$	13,833
80	17-07-321-036-0000	\$	
81	17-07-321-037-0000	\$	
82	17-07-321-038-0000	\$	
. 83	17-07-321-039-0000	\$	<del></del>
84	17-07-321-040-0000	\$.	
85	17-07-321-041-0000	\$	
86	17-07-321-042-0000	\$	<del></del>
87	17-07-321-043-0000	\$	
88	17-07-321-044-0000	. \$	
89	17-07-321-045-0000	\$	
90	17-07-321-046-0000	\$	
91	17-07-321-047-0000	\$	-
92	17-07-322-020-0000	\$	
93	17-07-322-021-0000	\$	
94	17-07-322-022-0000	\$	
95	17-07-322-023-0000	\$	-
96	17-07-322-024-0000	\$	
97	17-07-322-025-0000	\$	
98	17-07-322-026-0000	\$	
99	17-07-322-027-0000	\$	91,264
100	17-07-322-028-0000	\$	11,610
101	17-07-322-029-0000	\$	2,860
102	17-07-322-030-0000	\$	91,813
103	17-07-322-031-0000	\$	2,860
104	17-07-322-032-0000	\$	-
105	17-07-322-033-0000	\$	-
106	17-07-322-035-0000	\$	-
107	17-07-322-036-0000	\$	
108	17-07-322-037-0000	\$	-
109	17-07-322-038-0000	\$	
110	17-07-322-039-0000	\$	27,489
111	17-07-322-040-0000	\$	2,860
112	17-07-322-041-0000	\$	
113	17-07-323-024-0000	\$	6,992
114	17-07-323-025-0000	\$	11,431
115	17-07-323-026-0000	\$	2,034
	17-07-323-027-0000	\$	8,281
116			
117	17-07-323-028-0000	. \$	6,958

#### Central West Expansion RPA.

#### 2006 Equalized Assessed Values. (Page 7 of 104)

Γ	T	Base	Equalized
No,	PIN	Asse	ssed Value
118	17-07-323-029-0000	\$	2,431
119	17-07-323-030-0000	\$	
120	17-07-323-031-0000	\$	-
121	17-07-323-045-0000	\$	-
122	17-07-323-050-0000	\$	-
123	17-07-323-051-0000	\$	-
124	17-07-323-052-0000	\$	
125	17-07-323-053-0000	\$	<del>-</del>
126	17-07-323-054-0000	\$	
127	17-07-323-055-0000	\$	-
128	17-07-323-056-0000	\$	
.129	17-07-324-002-0000	\$	
130	17-07-324-003-0000	\$	
131	17-07-324-004-0000	\$	2,302
132	17-07-324-005-0000	\$	
133	17-07-324-006-0000	\$	27,467
134	17-07-324-007-0000	\$	12,355
135	17-07-324-008-0000	\$	9,255
136	17-07-324-009-0000	\$	-
137	17-07-324-010-0000	\$	2,302
138	17-07-324-011-0000	\$	2,302
139	17-07-324-012-0000	\$	-
140	17-07-324-013-0000	\$	- 1
141	17-07-324-014-0000	\$	-
142	17-07-324-015-0000	\$	-
143	17-07-324-016-0000	\$	-
144	17-07-324-017-0000	\$	- :
145	17-07-324-018-0000	\$	
146	17-07-324-019-0000	\$	1,726
147	17-07-324-020-0000	\$	1,955
148	17-07-324-021-0000	\$	4,475
149	17-07-324-022-0000	\$	122,064
150	17-07-324-023-0000	\$	38,170
151	17-07-324-024-0000	\$	38,325
152	17-07-324-025-0000	\$	
153	17-07-324-026-0000	\$	
154	17-07-324-027-0000	\$	1,918
155	17-07-324-028-0000	\$	
156	17-07-324-029-0000	\$	
157	17-07-324-030-0000	\$	3,967
158	17-07-324-031-0000	\$	8,467
	17-07-324-032-0000	\$	10,515
159	17-07-324-032-0000	\$	10,13
160	17-07-324-034-0000	\$	5 667
161			5,667
162	17-07-324-035-0000	\$	8,382
163	17-07-324-037-0000	\$	6,059

Central West Expansion RPA.

### 2006 Equalized Assessed Values. (Page 8 of 104)

		Base Equalized	
No.	PBN		ssed Value
164	17-07-324-038-0000	\$	7,280
165	17-07-324-039-0000	\$	<u> </u>
166	17-07-324-040-0000	\$	16,075
167	17-07-324-044-0000	\$	137,124
168	17-07-324-045-0000	\$	154,106
169	17-07-324-046-0000	\$	5,306
170	17-07-324-047-0000	\$	5,667
171	17-07-324-048-1001	\$	20,003
.172	17-07-324-048-1002	\$	18,232
173	17-07-324-048-1003	\$	22,364
174	17-07-324-048-1004	\$	20,593
175	17-07-324-048-1005	\$	17,058
176	17-07-324-048-1006	\$	18,232
177	17-07-324-048-1007	\$	17,642
178	17-07-324-048-1008	· \$	20,592
179	17-07-325-001-0000	\$	
180	17-07-325-002-0000	\$	
181	17-07-325-003-0000	\$	-
. 182	17-07-325-004-0000	\$	20,623
183	17-07-325-005-0000	\$	-
184	17-07-325-006-0000	\$	21,546
185	17-07-325-007-0000	\$	-
186	17-07-325-008-0000	\$	12,881
187	17-07-325-011-0000	\$	12,096
188	17-07-325-013-0000	\$	2,477
189	17-07-325-014-0000	\$	17,177
190	17-07-325-015-0000	\$	20,395
191	17-07-325-016-0000	\$	2,860
192	17-07-325-017-0000	\$	11,250
193	17-07-325-018-0000	\$	6,094
194	17-07-325-019-0000	\$	6,094
195	17-07-325-020-0000	\$	4,673
196	17-07-325-021-0000	\$	
197	17-07-325-022-0000	\$	
198	17-07-325-023-0000	\$	-
199	17-07-325-024-0000	\$	2,659
200	17-07-325-025-0000	\$	
201	17-07-325-026-0000	\$	1,362
202	17-07-325-027-0000	\$	11,880
203	17-07-325-028-0000	\$	-
204	17-07-325-030-0000	\$	14,147
205	17-07-325-031-0000	\$	1,905
206	17-07-325-032-0000	\$	12,726
	17-07-325-033-0000	\$	10,553
208	17-07-325-034-0000	\$	10,890
	17-07-325-035-0000	\$	15,205
209	11-01-323-033-0000		13,203

Central West Expansion RPA.

### 2006 Equalized Assessed Values. (Page 9 of 104)

			Equalized,
No.	PIN		ssed Value
210	17-07-325-036-0000	\$	7,582
211	17-07-325-037-0000	\$	
212	17-07-325-038-0000	\$	10,142
213	17-07-325-039-0000	\$	14,618
214	17-07-325-040-0000	\$	14,618
215	17-07-325-041-0000	\$	2,176
216	17-07-325-042-0000	\$	18,978
217	17-07-325-043-0000	\$	25,245
218	17-07-325-044-0000	\$	11,474
219	17-07-325-045-0000	\$	
220	17-07-325-046-0000	\$	7,687
221	17-07-325-047-0000	\$	7,688
222	17-07-325-048-0000	\$	7,688
223	17-07-326-001-0000	\$	-
224	17-07-326-002-0000	\$	-
225	17-07-326-003-0000	\$	-
226	17-07-326-004-0000	\$	-
227	17-07-326-005-0000	\$	-
228	17-07-326-006-0000	\$	4,428
229	17-07-326-009-0000	\$	-
230	17-07-326-010-0000	\$	-
231	17-07-326-011-0000	\$	1,951
232	17-07-326-012-0000	\$	21,590
233	17-07-326-019-0000	\$	
234	17-07-326-020-0000	\$	8,675
235	17-07-326-021-0000	\$	1,454
236	17-07-326-022-0000	\$	_
237	17-07-326-023-0000	\$	3,396
238	17-07-326-024-0000	\$	-
239	17-07-326-025-0000	\$	-
240	17-07-326-026-0000	\$	
241	17-07-326-027-0000	\$	
242	17-07-326-029-0000	\$	2,919
243	17-07-326-030-0000	\$	14,557
244	17-07-326-031-0000	\$	2,919
245	17-07-326-032-0000	\$	2,919
246	17-07-326-033-0000	<u> </u>	2,437
247	17-07-326-034-0000	\$	
248	17-07-326-035-0000	\$	
	17-07-326-036-0000	\$	
249	17-07-326-039-0000	\$	960,575
250	17-07-326-039-0000	\$	300,373
251			
	17-07-327-002-0000	\$	
	17-07-327-003-0000	\$	
	17-07-327-004-0000	\$	<del>-</del>
255	17-07-327-005-0000	\$	-

Central West Expansion RPA.

### 2006 Equalized Assessed Values. (Page 10 of 104)

		Base Equalized	
No.	PEN		ssed Value
256	17-07-327-007-0000	\$	12,892
257	17-07-327-008-0000	\$	18,032
258	17-07-327-009-0000	\$	5,755
259	17-07-327-010-0000	\$	2,877
260	17-07-327-014-0000	.\$	1,918
261	17-07-327-015-0000	\$	1,918
262	17-07-327-016-0000	\$	14,185
263	17-07-327-019-0000	\$	3,837
264	17-07-327-020-0000	\$	2,391
265	17-07-327-021-0000	\$	-
266	17-07-327-022-0000	\$	2,877
267	17-07-327-023-0000	\$	6,893
268	17-07-327-024-0000	\$	10,825
269	17-07-327-025-0000	\$	2,877
270	17-07-327-026-0000	\$	2,877
271	17-07-327-027-0000	\$	14,507
_ 272	17-07-327-028-0000	\$	
273	17-07-327-029-0000	\$	5,613
274	17-07-327-030-0000	\$	2,670
275	17-07-327-031-0000	\$	2,877
276	17-07-327-032-0000	\$	2,125
277	17-07-327-033-0000	\$	16,901
278	17-07-327-034-0000	\$	19,486
279	17-07-327-035-0000	\$	2,110
280	17-07-327-036-0000	. \$	14,623
281	17-07-327-037-0000	\$	14,599
282	17-07-327-038-0000	\$	5,489
283	17-07-327-039-0000	. \$	5,489
284	17-07-327-040-0000	\$	8,127
285	17-07-327-041-0000	\$	-
286	17-07-327-042-0000	\$	
287	17-07-327-043-0000	\$	_
288	17-07-327-044-0000	\$	7,316
289	17-07-327-045-0000	\$	9,031
290	17-07-327-046-0000	\$	-
291	17-07-327-047-0000	\$	-
292	17-07-327-048-0000	\$	-
293	17-07-327-049-0000	\$	
294	17-07-327-050-0000	\$	
295	17-07-328-010-0000	\$	1,954
296	17-07-328-011-0000	\$	10,622
297	17-07-328-012-0000	\$	8,425
298	17-07-328-013-0000	\$	10,853
	17-07-328-014-0000	,\$	,
300	17-07-328-015-0000	\$	15,981
	17-07-328-016-0000	\$	9,332
301	A. 01-320-010-0000		7,232

Central West Expansion RPA.

2006 Equalized Assessed Values. (Page 11 of 104)

No,	PIN		Equalized ssed Value
302	17-07-328-017-0000	\$	14,601
303	17-07-328-018-0000	\$	9,918
304	17-07-328-019-0000	\$	
305	17-07-328-020-0000	\$	-
306	17-07-328-021-0000	\$	
307	17-07-328-039-0000	\$	9,788
308	17-07-328-040-0000	\$	12,098
309	17-07-328-041-0000	\$	59,642
310	17-07-328-042-0000	\$	79,213
311	17-07-328-043-0000	\$	4,314
312	17-07-328-044-0000	\$	1,694
313	17-07-328-045-0000	\$	-
314	17-07-328-046-0000	\$	17,744
315	17-07-328-048-0000	\$	325,825
316	17-07-328-049-0000	\$	
317	17-07-328-050-0000	\$	
318	17-07-329-002-0000	\$	
319	17-07-329-003-0000	\$	3,435
320	17-07-329-004-0000	\$	8,338
321	17-07-329-005-0000	\$	13,890.
322	17-07-329-006-0000	\$	1,905
323	17-07-329-007-0000	\$	
324	17-07-329-009-0000	\$	
325	17-07-329-010-0000	\$	15,318
326	17-07-329-015-0000	\$	13,849
327	17-07-329-016-0000	\$	9,116
328	17-07-329-017-0000 17-07-329-018-0000	\$	
329		\$	3,239
330	17-07-329-019-0000 17-07-329-021-0000	-\\\\\\\\\\\\\\\\\\\\\\\\\\\\\\\\\\\\\	2,383
331	17-07-329-021-0000	\$	12,994
332	17-07-329-022-0000	\$	25,245
333	17-07-329-026-0000	\$	38,863 4,360
334	17-07-329-027-0000	\$	4,300
335	17-07-329-028-0000	<del>-   3</del>	
336	17-07-329-030-0000	-   3	
337	17-07-329-030-0000	\$	
338	17-07-329-031-0000	-\frac{s}{s}	
339	17-07-329-032-0000	<del></del>	
340	·	<del></del>	
	17-07-329-034-0000	<del>  \$</del>	6,006
342	17-07-329-035-0000	\$	
343	17-07-329-036-0000		
344	17-07-329-037-0000	\$	
345	17-07-329-038-0000	\$	
346	17-07-329-039-0000	\$	76.000
347	17-07-329-040-0000	\$	36,202
	1		

Central West Expansion RPA.

#### 2006 Equalized Assessed Values. (Page 12 of 104)

No.	PIN		Equalized sed Value
348	17-07-329-041-0000	\$	1,890
349	17-07-329-042-1001	\$	10,922
350	17-07-329-042-1002	\$	12,062
351	17-07-329-042-1003	\$	12,062
352	17-07-329-042-1004	\$	10,922
353	17-07-329-042-1005	\$	12,062
354	17-07-329-042-1006	\$	12,062
355	17-07-329-042-1007	- \$	12,062
356	17-07-329-042-1008	\$	12,062
357	17-07-329-042-1009	\$	12,062
358	17-07-329-042-1010	\$	12,062
359	17-07-329-042-1011	\$	12,062
360	17-07-329-042-1012	\$	12,063
361	17-07-329-043-1001	\$	12,003
362	17-07-329-043-1002	\$	
363	17-07-329-043-1003	<u> </u>	
364	17-07-329-044-0000	\$	7;037
365	17-07-329-045-1001	\$	1,300
366	17-07-329-045-1002	\$	605
367	17-07-330-001-0000	\$	
368	17-07-330-002-0000	\$	2,302
369	17-07-330-003-0000	\$	2,302
370	17-07-330-004-0000	\$	15,739
371	17-07-330-005-0000	\$	2,302
372	17-07-330-006-0000	\$	664
373	17-07-330-007-0000	\$	14,041
374	17-07-330-008-0000	\$	2,867
375	17-07-330-009-0000	\$	
376	17-07-330-010-0000	\$	-
377	17-07-330-011-0000	\$	· -
378	17-07-330-012-0000	\$	10,567
379	17-07-330-013-0000	\$	1,466
380	17-07-330-014-0000	\$	1,910
381	17-07-330-015-0000	\$	12,737
382	17-07-330-016-0000	\$	5,265
383	17-07-330-017-0000	\$	
384	17-07-330-018-0000	\$	-
385	17-07-330-019-0000	\$	16,199
386	17-07-330-020-0000	\$	
387	17-07-330-021-0000	\$	
388	17-07-330-022-0000	\$	
389	17-07-330-023-0000	\$	265,887
390	17-07-330-024-0000	\$	6,982
391	17-07-330-025-0000	\$	8,863
	17-07-330-025-0000	\$	0,005
392 393	17-07-330-027-0000	\$	
393	17-07-030-027-0000		

Central West Expansion RPA.

### 2006 Equalized Assessed Values. (Page 13 of 104)

No.	PIN	Base Equalize Assessed Valu	
394	17-07-330-028-0000	\$	SSCU VALUE
395	17-07-330-029-0000	\$	
	17-07-330-029-0000	- <del>  \$</del>	
396	17-07-330-030-0000	\$	3,821
397	17-07-330-031-0000	\$	11,468
398	17-07-331-001-0000	\$	5,720
399	17-07-331-001-0000	\$	4,458
400	17-07-331-002-0000	-   \$	5,840
401	17-07-331-003-0000		4,565
402	17-07-331-005-0000	-   \$	1,905
403	17-07-331-006-0000	\$	1,905
404	17-07-331-007-0000	\$	1,905
405	17-07-331-008-0000	-   \$	7,148
406	17-07-331-009-0000	-   3	15,913
407	17-07-331-010-0000	-   <del>\$</del> -	8,636
408	17-07-331-010-0000	\$	9,443
409	17-07-331-011-0000	-   3	2,860
410	17-07-331-013-0000	\$	4,955
411	17-07-331-013-000	\$	4,955
412	17-07-331-015-0000	-   \$	4,955
413	17-07-331-015-0000	\$	2,348
414	17-07-331-017-0000	\$	7,433
415	17-07-331-018-0000	\$	9,443
416	17-07-331-019-0000	\$	2,860
417	17-07-331-020-0000	\$	1,524
418	17-07-331-021-0000	\$	1,524
419	17-07-331-022-0000	\$	1,524
420	17-07-331-023-0000	\$	2,003
421	17-07-331-024-0000	-   \$	2,520
422	17-07-331-025-0000	\$	4,765
423	17-07-331-026-0000	\$	4,703
424	17-07-331-020-0000		2 012
425	17-07-331-028-0000	\$	3,813
426	17-07-331-029-0000		<del></del>
427		\$	
428	17-07-331-030-0000	\$	11 440
429	17-07-331-031-0000	- \$	11,440
430	17-07-331-032-0000	\$	12,652
431	17-07-331-033-0000	\$	14,383
432	17-07-331-034-0000	\$	19,399
433	17-07-331-035-0000	\$	12,486
434	17-07-331-036-0000	\$	9,151
435	17-07-331-037-0000	\$	25,306
436	17-07-331-038-0000	\$	5,720
437	17-07-331-039-0000	\$	4,290
438	17-07-331-042-0000	\$	140,846
439	17-07-416-001-0000	\$	

Central West Expansion RPA.

2006 Equalized Assessed Values. (Page 14 of 104)

		Base Equaliz		Base Equalized	
No.	PIN		ssed Value		
440	17-07-416-002-0000	\$	_		
441	17-07-416-003-0000	\$	• -		
442	17-07-416-004-0000	\$			
443	17-07-416-005-0000	\$			
444	17-07-416-006-0000	\$	-		
445	17-07-416-007-0000	\$			
446	17-07-416-008-0000	\$			
447	17-07-416-009-0000	\$			
448	17-07-416-010-0000	\$	50,774		
449	17-07-416-011-0000	\$	49,652		
450	17-07-416-012-0000	\$	18,799		
451	17-07-416-013-0000	\$	5,953		
451	17-07-416-014-0000	\$	5,953		
453	17-07-416-015-0000	\$	8,927		
454	17-07-416-016-0000	\$	26,811		
455	17-07-416-017-0000	\$	9,592		
456	17-07-416-018-0000	\$	7,372		
457	17-07-416-019-0000	<u> </u>			
458	17-07-416-020-0000	\$			
459	17-07-416-021-0000	\$			
460	17-07-416-022-0000	\$			
461	17-07-416-023-0000	- <del>  \$</del> -	<del></del>		
462	17-07-416-024-0000	\$			
463	17-07-416-025-0000	\$			
464	17-07-416-026-0000	\$	<u>-</u>		
465	17-07-416-027-0000	\$	<u>-</u>		
466	17-07-416-028-0000	\$			
	17-07-416-029-0000	\$	<del></del>		
467	17-07-416-030-0000	\$	<u> </u>		
468	17-07-416-031-0000	<del>  \$</del>	-		
469	17-07-416-032-0000	\$			
470	17-07-416-033-0000	\$	<del></del>		
471	17-07-416-034-0000	\$			
472	17-07-416-035-0000		<del></del>		
473		\$			
474	17-07-416-036-0000	\$	<del></del>		
475	17-07-416-040-0000	\$	<del>-</del>		
476	17-07-417-032-0000	\$	<del>-</del>		
477	17-07-417-033-0000	\$	<del>-</del>		
478	17-07-417-036-0000	\$			
479	17-07-417-037-0000	\$	-		
480	17-07-417-038-0000	\$	<u> </u>		
	17-07-417-039-0000	\$	_		
	17-07-419-016-0000	\$	15,713		
483	17-07-419-019-0000	\$	-		
484	17-07-420-031-0000	\$	-		
485	17-07-420-034-0000	\$			

Central West Expansion RPA.

2006 Equalized Assessed Values. (Page 15 of 104)

			Equalized
No.	PIN	Assess	ed Value
486	17-07-420-035-0000	\$	29,406
487	17-07-420-036-0000	.\$	87,722
488	17-07-420-037-0000	\$	, 48,472
489	17-07-420-038-0000	\$	11,623
490	17-07-421-001-0000	\$	
491	17-07-421-002-0000	\$	<del></del>
492	17-07-421-003-0000	\$	
493		<u>                                     </u>	
494	17-07-421-005-0000	\$	<del></del>
495	17-07-421-006-0000	\$	
496	17-07-421-007-0000	1 \$	
497	17-07-421-008-0000	\$	<del></del>
498	17-07-421-009-0000	\$	
	17-07-421-010-0000	\$	<del></del>
499	17-07-421-011-0000	-   \$	<del></del>
500	17-07-421-012-0000	\$	<del>-</del>
501	17-07-421-012-0000	\$	
502	17-07-421-013-0000		<del></del>
503		\$	<del></del>
504	17-07-421-015-0000	\$	
505	17-07-421-016-0000	\$	
506	17-07-421-017-0000	\$ .	
507	17-07-421-018-0000	\$	
508	17-07-421-019-0000	\$	
509	17-07-421-020-0000	\$	<u> </u>
510	17-07-421-021-0000	\$	
511	17-07-421-022-0000	\$	
512	17-07-421-023-0000	\$	
513	17-07-421-024-0000	\$	<u> </u>
514	17-07-421-025-0000	\$	
515	17-07-421-026-0000	\$	-
516	17-07-421-027-0000	\$	
. 517	17-07-421-028-0000	\$	
518	17-07-421-029-0000	\$	
519	17-07-421-030-0000	\$	-
520	17-07-421-031-0000	\$	-
521	17-07-421-032-0000	\$	-
522	17-07-421-033-0000	\$	-
523	17-07-421-034-0000	1.\$	-
524	17-07-421-035-0000	\$	
525	17-07-421-036-0000	\$	
526	17-07-421-037-0000	\$	
527	17-07-421-038-0000	\$	
	17-07-421-039-0000	\$	
528	17-07-421-040-0000	*	
529	17-07-421-040-0000		
530		\$	<del>-</del> _
531	17-07-422-001-0000	\$	

Central West Expansion RPA.

### 2006 Equalized Assessed Values. (Page 16 of 104)

		Base Equalized
No.	PIN	Assessed Value
532	17-07-422-002-0000	- \$
533	17-07-422-003-0000	\$ -
534	17-07-422-004-0000	\$
535	17-07-422-005-0000	\$
536	17-07-422-006-0000	\$
537	17-07-422-007-0000	\$ -
538.	17-07-422-008-0000	\$ .
539	17-07-422-009-0000	\$
540	17-07-422-010-0000	\$
541	17-07-422-011-0000	\$
542	17-07-422-012-0000	\$
543	17-07-422-013-0000	\$
544	17-07-422-014-0000	\$
545	17-07-422-015-0000	\$
546	17-07-422-016-0000	\$
547	17-07-422-018-0000	\$
548	17-07-422-019-0000	\$
549	17-07-422-020-0000	\$ -
550	17-07-422-021-0000	\$
551	17-07-422-022-0000	\$
552	17-07-422-023-0000	\$
	17-07-422-024-0000	\$
553	17-07-422-025-0000	\$ -
554	17-07-422-025-0000	\$ ,
555	17-07-422-027-0000	\$
556	17-07-422-028-0000	
557	17-07-422-029-0000	\$ -
558		
559	17-07-422-035-0000	\$ -
560	17-07-422-038-0000	\$ -
561	17-07-423-014-0000	\$ -
562	17-07-423-015-0000	\$ -
563	17-07-423-016-0000	\$ -
564	17-07-423-017-0000	- \$
565	17-07-423-018-0000	- \$
566	17-07-423-019-0000	\$ -
567	17-07-424-006-0000	\$ .
568	17-07-424-007-0000	\$ -
569	17-07-424-008-0000	\$ -
570	17-07-424-009-0000	\$ -
571	17-07-424-010-0000	\$ 4,375
572	17-07-424-011-0000	\$ -
573	17-07-424-012-0000	\$ -
574	17-07-424-013-0000	\$ -
	17-07-424-014-0000	\$ -
575	17-07-424-015-0000	\$ -
576	17-07-424-016-0000	
577	17-07-424-010-0000	- \$

Central West Expansion RPA.

### 2006 Equalized Assessed Values. (Page 17 of 104)

		Base	Equalized
No.	PIN		ssed Value
578	17-07-424-017-0000	\$	
579	17-07-424-021-0000	\$	-
580	17-07-424-022-0000	\$	
581	17-07-424-023-0000	\$	-
582	17-07-425-001-0000	\$	-
583	17-07-425-002-0000	\$	-
584	17-07-425-009-0000	\$	-
585	17-07-425-010-0000	\$	-
586	17-07-425-011-0000	\$	
587	17-07-426-001-0000	, \$	187,127
588	17-07-426-002-0000	\$	
589	17-07-426-003-0000	\$	3,597
590	17-07-426-004-0000	\$	2,398
591	17-07-426-005-0000	\$	6,237
592	17-07-426-006-0000	\$	2,398
593	17-07-426-007-0000	\$	14,782
594	17-07-426-008-0000	\$	6,237
595	17-07-426-009-0000	\$	8,329
596	17-07-426-010-0000	\$	10,339
597	17-07-426-011-0000	\$	1,918
598	17-07-426-012-0000	\$	1,918
599	17-07-426-013-0000	\$	1,918
600	17-07-426-014-0000	\$	1,918
601	17-07-426-015-0000 .	\$	11,325
602	17-07-426-016-0000	\$	8,287
603	17-07-426-017-0000	\$	4,556
604	17-07-426-018-0000	\$	4,556
. 605	17-07-426-019-0000	\$	1,918
606	17-07-426-020-0000	\$	
607	17-07-426-021-0000	\$	
608	17-07-428-001-0000	\$	
609	17-07-428-013-0000	\$	
610	17-07-428-014-0000	\$	
611	17-07-428-015-0000	\$	
612	17-07-429-001-0000	\$	16,212
613	17-07-429-002-0000	\$	4,826
	17-07-429-003-0000	\$	7,020
614	17-07-429-005-0000	\$	
615	17-07-429-005-0000	\$	16,515
616	17-07-429-007-0000	\$	19,860
617	<del></del>		
618	17-07-429-008-0000	\$	19,948
619	17-07-429-011-0000	\$	10.400
620	17-07-429-013-0000	\$	10,433
621	17-07-429-014-0000	\$	4,148
622	17-07-429-015-0000	\$	4,523
623	17-07-429-016-0000	\$	-

Central West Expansion RPA.

#### 2006 Equalized Assessed Values. (Page 18 of 104)

		Base	Equalized
No.	PIN	Asses	sed Value
624	17-07-129-017-0000	\$ .	49,444
625	17-07-429-019-0000	\$	3,248
626	17-07-429-023-0000	\$	5,803
627	17-07-429-024-0000	\$	3,913
628	17-07-429-026-0000	\$	4,384
629	17-07-429-027-0000	\$	
630	17-07-429-028-0000	\$	3,619
631	17-07-429-029-0000	\$	-
632	17-07-429-030-0000	\$	
633	17-07-430-001-0000	\$	-:
634	17-07-430-002-0000	\$	
635	17-07-430-003-0000	\$	-
636	17-07-430-004-0000	\$	1,910
637	17-07-430-005-0000	\$.	-
638	17-07-430-006-0000	\$	-
639	17-07-430-007-0000	\$	2,864
640	17-07-430-008-0000	\$	
641	17-07-430-009-0000	\$	-
642	17-07-430-010-0000	\$	_
643	17-07-430-011-0000	\$	2,864
644	17-07-430-012-0000	\$	
645	17-07-430-013-0000	\$	
646	17-07-430-014-0000	. \$	<u>-</u>
647	17-07-430-015-0000	\$	
648	17-07-430-016-0000	\$	
649	17-07-430-017-0000	\$	12,305
650	17-07-430-018-0000	\$	
651	17-07-430-022-0000	\$	8,499
652	17-07-430-023-0000	\$	8,327
653	17-07-430-024-0000	\$	2,869
654_	17-07-430-025-0000	\$	
655	17-07-430-026-0000	\$	12,467
656	17-07-430-027-0000	\$	11,133
657	17-07-430-029-0000	\$	2,869
658	17-07-430-030-0000	\$	16,035
659	17-07-430-031-0000	\$	11,623
660	17-07-430-032-0000	. \$	8,978
661	17-07-430-035-0000	\$	11,206
662	17-07-430-036-0000	\$	-
663	17-07-430-037-0000	\$	_
664	17-07-430-040-1001	\$	8,688
665	17-07-430-040-1002	\$	9,328
666	17-07-430-040-1003	\$	9,647
667	17-07-430-040-1004	\$	10,608
668	17-07-430-040-1005	\$	11,249
669	17-07-430-040-1006	\$	11,569
669	17-07-430-040-1006	1.3	11,569

Central West Expansion RPA.

### 2006 Equalized Assessed Values. (Page 19 of 104)

No,	PIN			PIN Base Equalize Assessed Valu	
670	17-07-430-040-1007	\$	10,608		
671	17-07-430-040-1008	\$	11,249		
672	17-07-430-040-1009	\$	11,569		
673	17-07-430-040-1010	\$	8,047		
	17-07-430-040-1011	-   <del>*</del>	8,688		
674	17-07-430-040-1012	\$	9,008		
675	17-07-430-040-1012	\$	767		
676	17-07-430-040-1014	- <del>  \$</del> -	767		
677	17-07-430-040-1015	-   \$	767		
678	17-07-430-040-1016	\$	767		
679	17-07-430-040-1017	\$	767		
680	17-07-430-040-1017	\$	1,052		
681	17-07-430-041-1002	\$	860		
682	17-07-430-042-1001	\$	3,736		
683	17-07-430-042-1002	\$			
684	17-07-430-042-1002	\$	4,692 5,144		
685	17-07-430-042-1003	\$	1,407		
686	17-07-430-043-1001	\$	713		
687	17-07-430-043-1002		713		
688	17-07-431-054-0000	\$	30,974		
689	17-07-431-034-0000	\$	14,915		
690	17-07-434-005-0000	\$			
691	17-07-434-005-0000	\$	10,132		
692	17-07-434-007-0000	\$	50,179		
693	17-07-434-010-0000	-   3	12,659		
694	17-07-134-017-0000	\$	12,039		
695	17-07-434-018-0000	\$	445		
696	17-07-434-019-8001	\$	443		
697	17-07-434-019-8002	<del>                                   </del>	4,624		
698	17-07-434-020-0000	\$	4,024		
699		\$			
700	17-07-434-021-0000		6 607		
701	17-07-434-022-0000	\$	6,697		
702	17-07-434-023-0000	\$	160.050		
703	17-07-135-001-0000	\$	160,959		
704	17-07-135-002-0000	\$ .	11,477		
705	17-07-435-003-0000	\$	1,912		
706	17-07-435-004-0000	\$	1,912		
707	17-07-435-005-0000	\$	13,101		
708	17-07-435-006-0000	\$	7,612		
709	17-07-435-009-0000	\$	2,873		
710	17-07-435-010-0000	\$	31,981		
711	17-07-435-011-0000	\$	<u> </u>		
712	17-07-435-012-0000	\$			
713	17-07-435-013-0000	\$	-		
714	17-07-435-018-0000	\$	11,658		
715	17-07-435-020-0000	\$	26,261		

Central West Expansion RPA.

### 2006 Equalized Assessed Values. (Page 20 of 104)

		Equalized
No.	PIN	 ssed Value
716	17-07-435-021-0000	\$ 9,592
717	17-07-435-022-0000	\$ 
718	17-07-135-023-0000	\$ 201,368
719	17-07-435-024-0000	\$ 7,610
720	17-07-435-026-0000	\$ -
721	17-07-435-027-0000	\$
722	17-07-435-028-0000	\$ 7,610
723	17-07-435-029-0000	\$ 8,240
724	17-07-435-030-0000	\$ 26,024
725	17-07-435-031-0000	\$ 13,860
726	17-07-435-032-0000	\$ 32,559
727	17-07-435-033-1001	\$ 5,553
728	17-07-435-033-1002	\$ 6,297
729	17-07-135-033-1003	\$ 6,297
730	17-07-435-033-1004	\$ 6,296
731	17-07-435-034-1001	\$ 5,110
732	17-07-435-034-1002	\$ 4,002
733	17-07-135-034-1003	\$ 5,500
734	17-18-100-001-0000	\$ 12,637
735	17-18-100-002-0000	\$ 22,117
736	17-18-100-003-0000	\$ 38,881
737	17-18-100-004-0000	\$ 38,881
738	17-18-100-005-0000	\$ 5,210
739	17-18-100-006-0000	\$ 5,293
740	17-18-100-008-0000	\$ 
741	17-18-100-009-0000	\$ 24,999
742	17-18-100-010-0000	\$ 11,678
743	17-18-100-011-0000	\$ 
744	17-18-100-012-0000	\$ 10,224
745	17-18-100-013-0000	\$ 4,057
746	17-18-100-014-0000	\$ 52,394
747	17-18-100-015-0000	\$ 2,156
748	17-18-100-016-0000	\$ 765
749	17-18-100-017-0000	\$ 705
750	17-18-100-017-0000	\$ 82,806
	17-18-100-019-0000	\$ 2,782
751	17-18-100-019-0000	\$ 1,729
752	17-18-100-021-0000	\$ 1,729
753	17-18-100-021-0000	\$
754		 1,729
755	17-18-100-023-0000	\$ 1,988
756	17-18-100-024-0000	\$ 16,923
757	17-18-100-025-0000	\$ 2,646
758	17-18-100-026-0000	\$ 3,115
	17-18-100-027-0000	\$ -
	17-18-100-028-0000	\$ -
761	17-18-100-029-0000	\$ 16,661

Central West Expansion RPA.

2006 Equalized Assessed Values. (Page 21 of 104)

No.	PIN	Base Equalize Assessed Value	
762	17-18-100-030-0000	\$	- 1440
763	17-18-100-031-0000	\$	12,957
763	17-18-100-032-0000	\$	12,757
765	17-18-100-032-0000	\$	<del></del>
	17-18-100-033-0000	\$	12 170
766	17-18-100-034-0000	\$	12,179 12,164
767	17-18-100-035-0000	\$	7,516
768	17-18-100-037-0000	\$	5,005
769	17-18-100-037-0000	\$	7,908
770	17-18-100-039-0000	\$	
771	17-18-100-039-0000	\$	15,861
772	17-18-100-041-0000	\$	13,025
773	L		A 752
774	17-18-101-001-0000	\$	4,752
775	17-18-101-002-0000 17-18-101-003-0000	\$	6,330
776	17-18-101-003-0000	\$	3,170 16,330
777			10,330
778	17-18-101-005-0000 17-18-101-006-0000	\$	
779	17-18-101-006-0000 17-18-101-011-0000	. \$	- 0 272
780		\$	8,273
781	17-18-101-012-0000	\$	8,271
782	17-18-101-013-0000	\$	14,128
783	17-18-101-014-0000	\$	7,194
784	17-18-101-015-0000	\$	13,156
785	17-18-101-016-0000	\$	10,158
786	17-18-101-017-0000	\$	10,158
787	17-18-101-018-0000	\$	6,426
788	17-18-101-019-0000	\$	4 951
789	17-18-101-020-0000	\$	4,851
790	17-18-101-021-0000	\$	4,861
791	17-18-101-022-0000	\$	
792	17-18-101-024-0000	\$	8,139
793	17-18-101-026-0000	·\$	4,711
794	17-18-101-027-0000	\$	
795	17-18-101-028-0000	\$	2,723
796	17-18-101-029-0000	\$	<u>-</u>
797	17-18-101-030-0000	\$	<u>-</u>
798	17-18-101-031-0000	\$	23,093
799	17-18-101-032-0000	\$	10,092
800	17-18-101-033-0000	\$	22,926
801	17-18-101-034-0000	\$	18,684
802	17-18-101-035-0000	\$	10,892
803	17-18-101-036-0000	\$	2,758
804	17-18-101-038-0000	\$	-
805	17-18-101-039-0000	\$	8,477
806	17-18-101-040-0000	\$	1,033
807	17-18-101-046-0000	\$	10,145
- 507		<u></u>	

Central West Expansion RPA.

### 2006 Equalized Assessed Values. (Page 22 of 104)

	· ·	Base Equalized	
No.	PIN	Asse	sed Value
808	17-18-101-049-0000	\$	_ <del>.</del>
809	17-18-101-052-0000	\$	8,289
810	17-18-101-053-0000	\$	8,289
811	17-18-101-054-0000	\$	29,076
812	17-18-101-055-1001	\$	565
813	17-18-101-055-1002	\$ .	565
814	17-18-101-055-1003	\$	565
815	17-18-101-055-1004	\$	565
816	17-18-101-055-1005	\$	430
817	17-18-101-056-1001	\$	4,760
818	17-18-101-056-1002	\$	4,762
819	17-18-101-056-1003	\$	4,761
820	17-18-101-057-1001	\$	811
821	17-18-101-057-1002	\$	811
822	17-18-101-057-1003	\$	485
823	17-18-101-057-1004	\$	485
824	17-18-101-057-1005	\$	485
825	17-18-101-057-1006	\$	485
826	17-18-101-057-1007	\$	485
827	17-18-101-057-1008	\$	485
828	17-18-102-002-0000	\$	11,102
829	17-18-102-003-0000	\$	9,546
830	17-18-102-004-0000	\$	9,546
831	17-18-102-005-0000	\$	5,552
832	17-18-102-006-0000	\$	3,957
833	17-18-102-007-0000	\$	-
834	17-18-102-009-0000	\$	2,533
835	17-18-102-011-0000	\$	-
836	17-18-102-012-0000	\$	4,362
837	17-18-102-013-0000	\$	2,162
838	17-18-102-014-0000	\$	2,162
839	17-18-102-015-0000	\$	2,162
840	17-18-102-016-0000	\$	2,162
841	17-18-102-017-0000	\$	6,713
842	17-18-102-018-0000	\$	1,620
843	17-18-102-019-0000	\$	1,620
844	17-18-102-020-0000	\$	
845	17-18-102-021-0000	\$	14,457
846	17-18-102-022-0000	\$	2.4,427
847	17-18-102-023-0000	\$	
	17-18-102-024-0000	<del> </del>	2,071
848	17-18-102-027-0000		9,823
849		\$	
850	17-18-102-028-0000	\$	11,690
851	17-18-102-029-0000	\$	759
	17-18-102-030-0000	.\$	2,559
853 [_	17-18-102-031-0000	\$	4,141

Central West Expansion RPA.

#### 2006 Equalized Assessed Values. (Page 23 of 104)

		Base Equalize	
No.	PIN		sed Value
<u>854</u>	17-18-102-032-0000	\$	7,109
<u>855</u>	17-18-102-037-0000	\$	
856	17-18-102-047-0000	\$	20,408
857	17-18-102-048-0000	\$	1,092
858	17-18-102-049-0000	\$	-
859	17-18-102-050-0000	\$	-
860	17-18-102-051-0000	\$	-
861	17-18-102-052-0000	\$	23,292
862	17-18-102-053-0000	\$	
863	17-18-102-054-0000	\$	
864	17-18-102-055-1001	. \$	746
865	17-18-102-055-1002	\$	749
866	17-18-102-055-1003	\$	749
867	17-18-102-055-1004	\$	721
868	17-18-102-055-1005	\$	749
869	17-18-102-055-1006	\$	512
870	17-18-102-055-1007	\$	665
871	17-18-102-055-1008	\$	611
872	17-18-102-055-1009	\$	731
873	17-18-102-055-1010	\$	552
874	17-18-102-055-1011	\$	584
875	17-18-102-055-1012	. \$	601
876	17-18-102-055-1013	\$	749
877	17-18-102-055-1014	\$	749
878	17-18-102-055-1015	\$	698
879	17-18-102-055-1016	\$	625
880	17-18-102-056-1001	\$	2,625
881	17-18-102-056-1002	\$	2,780
882	17-18-102-056-1003	\$	3,707
883	17-18-102-056-1004	\$	2,549
884	17-18-102-056-1005	\$	1,545
885	17-18-102-057-1001	\$	457
886	17-18-102-057-1002	\$	415
887	17-18-102-057-1003	\$	415
888	17-18-102-057-1004	\$	582
889	17-18-102-057-1005	\$	498
890	17-18-102-057-1006	\$	415
891	17-18-102-057-1007	\$	707
	17-18-102-057-1008	<u> </u>	311
892	17-18-102-057-1009	\$	
893	17-18-102-057-1010	\$	540
894		\$	
895	17-18-102-057-1011	\$	197
896	17-18-102-057-1012		394
897	17-18-102-057-1013	\$	477
898	17-18-102-057-1014	\$	436
899	17-18-102-057-1015	[ \$ ]	436

#### Central West Expansion RPA.

#### 2006 Equalized Assessed Values. (Page 24 of 104)

· · · · · · · · · · · · · · · · · · ·	·	Base F	Equalized
No.	PIN	Assess	ed Value
900	17-18-102-057-1016	\$	498
901	17-18-102-057-1017	\$	436
902	17-18-102-057-1018	\$	282
903	17-18-102-057-1019	\$	561
904	17-18-102-057-1020	\$	331
905	17-18-102-057-1021	\$	415
906	17-18-102-057-1022	\$	561
907	17-18-102-057-1023	\$	352
908	17-18-102-057-1024	\$	415
909	17-18-102-057-1025	\$	519
910	17-18-102-057-1026	\$	457
911	17-18-102-057-1027	\$	. 457
912	17-18-102-057-1028	\$	540
913	17-18-102-057-1029	\$	728
914	17-18-102-057-1030	\$	603
915	17-18-102-057-1031	\$	352
916	17-18-102-057-1032	\$	415
917	17-18-102-057-1033	\$	603
918	17-18-102-057-1034	\$	630
919	17-18-102-057-1035	\$	31
920	17-18-102-057-1036	\$	31
921	17-18-102-057-1037	\$	31
922	17-18-102-057-1038	\$	31
923	17-18-102-057-1039	\$	31
924	17-18-102-057-1040	\$	31
925	17-18-102-057-1041	\$	31
926	17-18-102-057-1042	\$	31
927	17-18-102-057-1043	\$	31
928	17-18-102-057-1044	\$	31
929	17-18-102-057-1045	\$	31
930	17-18-102-057-1046	\$	. 31
931	17-18-102-057-1047	\$	31
932	17-18-102-057-1048	\$	31
933	17-18-102-057-1049	\$	31
934	17-18-102-057-1050	\$	31
935	17-18-102-057-1051	\$	31
936	17-18-102-057-1052	\$	31
937	17-18-102-057-1053	\$	31
938	17-18-102-057-1054	\$	31
939	17-18-102-057-1055	\$	31
940	17-18-102-057-1056	\$	31
941	17-18-102-057-1057	\$	31
942	17-18-102-057-1058	\$	-31
943	17-18-102-057-1059	\$	31
944	17-18-102-057-1060	\$	31
945	17-18-102-057-1061	\$	31
747		<del></del>	

Central West Expansion RPA.

2006 Equalized Assessed Values. (Page 25 of 104)

·	<del></del>	1 -	
No,	PIN		Equalized sed Value
946	17-18-102-057-1062	\$	31
947	17-18-102-057-1063	\$	31
948	17-18-102-057-1064	\$	31
949	17-18-102-057-1065	\$	31
950	17-18-102-057-1066	\$	31
951	17-18-102-057-1067	\$	31
952	17-18-102-057-1068	\$	31
953	17-18-102-058-1001	\$	1,052
954	17-18-102-058-1002	. \$	1,056
955	17-18-103-003-0000	\$	81,448
956	17-18-103-004-0000	\$	707
957	17-18-103-005-0000	\$	-
958	17-18-103-006-0000	\$	-
959	17-18-103-007-0000	\$	11,170
960	17-18-103-008-0000	\$	1,657
961	17-18-103-009-0000	\$	
962	17-18-103-010-0000	\$	12,255
963	17-18-103-011-0000	\$	12,255
964	17-18-103-012-0000	\$	1,659
965	17-18-103-013-0000	\$	9,046
966	17-18-103-014-0000	\$	9,663
967	17-18-103-015-0000	\$	3,165
968	17-18-103-016-0000	\$	9,436
969	17-18-103-017-0000	\$	2,110
970	17-18-103-018-0000	\$	7,824
971	17-18-103-019-0000	\$	2,110
972	17-18-103-020-0000	\$	2,110
973	17-18-103-021-0000	\$	17,482
974	17-18-103-022-0000	\$	14,982
975	17-18-103-023-0000	\$	-
976	17-18-103-024-0000	\$	-
977	17-18-103-025-0000	\$	-
978	17-18-105-003-0000	\$	9,068
979	17-18-105-004-0000	\$	17,175
980	17-18-105-005-0000	\$	-
981	17-18-105-006-0000	\$	2,444
982	17-18-105-007-0000	\$	-
983	17-18-105-008-0000	\$	13,071
984	17-18-105-009-0000	. \$	15,878
985	17-18-105-010-0000	\$	30,708
986	17-18-105-011-0000	\$	-
987	17-18-105-012-0000	\$	
988	17-18-105-014-0000	\$	4,307
989	17-18-105-015-0000	\$	
990	17-18-105-016-0000	\$	
991	17-18-105-017-0000	\$	4,438
771	11-10-103-011-0000		7,730

Central West Expansion RPA.

#### 2006 Equalized Assessed Values. (Page 26 of 104)

[		Base	Equalized
No.	PIN		sed Value
992	17-18-105-018-0000	\$	2,217
993	17-18-105-019-0000	\$	
994	17-18-105-020-0000	\$	_
995	17-18-105-021-0000	\$	7,228
996	17-18-105-022-0000	\$	7,839
997	17-18-105-023-0000	\$	7,839
998	17-18-105-024-0000	\$	7,836
999	17-18-105-025-0000	. \$	7,833
1,000	17-18-105-026-0000	\$	7,833
1,001	17-18-105-027-0000	\$	7,793
1,002	17-18-105-028-1001	\$	3,469
1,003	17-18-105-028-1002	\$	4,163
1,004	17-18-105-028-1003	\$	4,628
1,005	17-18-106-001-0000	\$	8,340
1,006	17-18-106-002-0000	\$	8,124
1,007	17-18-106-003-0000	\$	23,576
1,008	17-18-106-004-0000	\$	12,687
1,009	17-18-106-005-0000	\$	8,722
1,010	17-18-106-006-0000	\$	7,865
1,011	17-18-106-007-0000	\$	-
1,012	17-18-106-008-0000	\$	16,724
1,013	17-18-106-009-0000	\$	27,678
1,014	17-18-106-017-0000	\$	10,123
1,015	17-18-106-018-0000	\$	3,403
1,016	17-18-106-019-0000	\$	3,324
1,017	17-18-106-020-0000	\$	4,115
1,018	17-18-106-021-0000	\$	19,196
1,019	17-18-106-024-0000	\$	3,731
1,020	17-18-106-025-1001	\$	1,120
1,021	17-18-106-025-1002	\$	2,100
1,022	17-18-106-025-1003	\$	2,100
1,023	17-18-106-025-1004	\$	2,287
1,024	17-18-106-025-1005	\$ .	2,287
1,025	17-18-106-025-1006	\$ .	2,100
1,026	17-18-106-025-1007	\$	2,100
1,027	17-18-106-025-1008	\$	2,100
1,028	17-18-106-025-1009	\$	2,147
1,029	17-18-106-025-1010	\$	2,333
1,030	17-18-106-025-1011	\$	2,287
1,031	17-18-106-025-1012	\$	2,287
1,032	17-18-106-025-1013	\$	2,427
1,032	17-18-106-025-1014	\$	2,427
	17-18-106-025-1015	\$	2,287
1,034	17-18-106-025-1016	\$	2,287
1,035	17-18-106-025-1017	\$	2,474
1,036	17-18-106-025-1017		
1,037	17-10-100-023-1018	\$	2,521

Central West Expansion RPA.

#### 2006 Equalized Assessed Values. (Page 27 of 104)

			Equalized
No.	PIN	Asses	sed Value
1,038	17-18-106-025-1019	. \$	2,287
1,039	17-18-106-025-1020	\$	2,287
1,040	17-18-106-025-1021	\$	2,521
1,041	17-18-106-025-1022	. \$	2,474
1,042	17-18-106-025-1023	\$	2,333
1,043	17-18-106-025-1024	\$	2,333
1,044	17-18-106-025-1025	\$	2,333
1,045	17-18-106-025-1026	\$	2,333
1,046	17-18-106-025-1027	\$	2,333
1,047	17-18-106-025-1028	\$	2,333
1,048	17-18-106-025-1029	\$	2,333
1,049	17-18-106-025-1030	\$	2,338
1,050	17-18-107-001-0000	\$	6,895
1,051	17-18-107-002-0000	\$	7,215
1,052	17-18-107-003-0000	\$	3,337
1,053	17-18-107-004-0000	\$	2,990
1,054	17-18-107-005-0000	\$	11,987
1,055	17-18-107-006-0000	\$	1,478
1,056	17-18-107-008-0000	\$	-
1,057	17-18-107-009-0000	. \$	1,426
1,058	17-18-107-010-0000	\$	
1,059	17-18-107-012-0000	\$	2,862
1,060	17-18-107-013-0000	\$	2,890
1,061	17-18-107-014-0000	\$	-
1,062	17-18-107-015-0000	\$	<del>`-</del>
1,063	17-18-107-020-0000	\$	
1,064	17-18-107-021-0000	\$	3,474
1,065	17-18-107-022-0000	\$	-
1,066	17-18-107-025-0000	\$	1,382
1,067	17-18-107-026-0000	\$	2,790
1,068	17-18-107-027-0000	\$	
1,069	17-18-107-028-0000	\$	1,382
1,070	17-18-107-029-0000	\$	<del></del>
1,071	17-18-107-030-0000	\$	
1,072	17-18-107-031-0000	\$	_
1,073	17-18-107-032-0000	\$	933
1,074	17-18-107-033-0000	\$	861
1,075	17-18-107-034-0000	\$	815
	17-18-107-035-0000	\$	3,588
1,076	17-18-107-039-0000	\$	
1,077	17-18-107-041-1001	\$	1,927
1,078	17-18-107-041-1002	\$	
1,079	17-18-107-041-1002		1,927
1,080		\$	1,927
1,081	17-18-107-041-1004	\$	1,928
1,082	17-18-107-041-1005	\$	1,928
1,083	17-18-107-042-0000	\$	· · · -

Central West Expansion RPA.

#### 2006 Equalized Assessed Values. (Page 28 of 104)

		1	l næd	Eviamizen
	No.	PIN		ssed Value
_	1,084	17-18-107-043-0000	\$	
	1,085	17-18-107-044-0000	\$	
	1,086	17-18-107-045-1001	\$	2,838
	1,087	17-18-107-045-1002	\$	3,055
	1,088	17-18-107-045-1003	\$	3,104
	1,089	17-18-107-045-1004	\$	3,153
	1,090	17-18-107-045-1005	\$	2,838
	1,091	17-18-107-045-1006	\$	3,055
	1,092	17-18-107-045-1007	\$	3,104
_	1,093	17-18-107-045-1008	\$	3,153
	1,094	17-18-107-045-1009	\$	4,285
	1,095	17-18-107-045-1010	\$	2,978
	1,096	17-18-107-045-1011	\$	3,027
	,097	17-18-107-045-1012	\$	2,838
1	,098	17-18-107-045-1013	\$	2,929
$\vdash$	,099	17-18-107-045-1014	\$	2,978
_	,100	17-18-107-045-1015	\$.	3,027
	,101	17-18-107-045-1016	\$	2,838
	,102	17-18-107-045-1017	\$	2,929
	,103	17-18-107-045-1018	\$	2,978
	,104	17-18-107-045-1019	\$	3,027
	,105	17-18-107-045-1020	\$	2,838
	,106	17-18-107-045-1021	\$	2,929
	,107	17-18-107-045-1022	\$	2,978
<u> </u>	,108	17-18-107-045-1023	\$ .	3,019
	,109	17-18-107-046-1001	\$	3,318
	,110	17-18-107-046-1002	\$	3,317
	,111	17-18-107-047-1001	\$	` 429
	,112	17-18-107-047-1002	\$	284
	113	17-18-107-047-1003	\$	444
_	,114	17-18-107-047-1004	\$	474
	115	17-18-108-001-0000	\$	2026
_	116	17-18-108-002-0000	\$	7,936
	117	17-18-108-006-0000	\$	21,071
	118	17-18-108-007-0000	\$	17,733
	119	17-18-108-008-0000	\$ .	10,618
	120	17-18-108-012-0000	\$	
	121	17-18-108-013-0000	\$	<u> </u>
	122	17-18-108-022-0000	\$.	30,374
		17-18-108-024-0000	\$	4,183
	<del></del> -	17-18-108-025-0000	\$	
1,1		17-18-108-029-0000	\$	·
1,1	~~~;	17-18-108-030-0000	\$	
		17-18-108-031-0000	\$	5,090
1.1	128	17-18-108-032-0000	\$	
		17-18-108-033-0000	\$	

Central West Expansion RPA.

#### 2006 Equalized Assessed Values. (Page 29 of 104)

No	DIN	Base Equalized Assessed Value	
No.	PIN 17-18-108-034-0000		
1,130		\$	281
1,131	17-18-108-035-0000	\$	270
1,132	17-18-108-036-0000	\$	-
1,133	17-18-108-037-0000	\$	
1,134	17-18-108-039-0000	. \$	874
1,135	17-18-108-040-0000	\$	13,535
1,136	17-18-108-041-0000	\$	6,714
1,137	17-18-108-042-0000	\$	11,889
1,138	17-18-108-043-0000	\$	12,098
1,139	17-18-108-044-0000	\$	
1,140	17-18-108-045-0000	\$	30,372
1,141	17-18-108-046-0000	\$	30,372
1,142	17-18-108-048-0000	\$	30,051
1,143	17-18-108-049-0000	\$	1,878
1,144	17-18-108-050-0000	\$	1,878
1,145	17-18-108-053-0000	\$	14,954
1,146	17-18-108-054-0000	\$	14,954
1,147	17-18-108-055-0000	\$	14,036
1,148	17-18-108-056-0000	\$	1,681
1,149	17-18-108-057-0000	\$	
1,150	17-18-108-058-1001	\$	720
1,151	17-18-108-058-1002	\$	720
1,152	17-18-108-058-1003 17-18-108-058-1004	\$	466
1,153	17-18-108-058-1005		466
1,154	17-18-108-058-1005	\$	521 521
1,155	17-18-108-059-1001	\$	712
1,156	17-18-108-059-1002	\$	555
1,157	17-18-108-059-1002	\$	
1,158	17-18-108-060-1001	\$	582 578
1,159	17-18-108-060-1002	\$	
1,160	17-18-108-060-1002	\$	607
1,161	17-18-109-002-0000	\$	
1,162	17-18-109-002-0000	- <del>  3</del> -	
1,163	17-18-109-004-0000	\$	
1,164	17-18-109-008-0000	\$	1 247
1,165			1,347
1,166	17-18-109-009-0000	\$	-
1,167	17-18-109-010-0000	\$	10
1,168	17-18-109-011-0000	\$	13,515
1,169	17-18-109-012-0000	\$	1,798
1,170	17-18-109-013-0000	\$	14,258
1,171	17-18-109-014-0000	\$	
1,172	17-18-109-015-0000	\$	8,270
1,173	17-18-109-016-0000	\$ .	-
1,174	17-18-109-017-0000	\$	
1,175	17-18-109-024-0000	\$	- 1

Central West Expansion RPA.

#### 2006 Equalized Assessed Values. (Page 30 of 104)

<u>.                                    </u>		·····	<u>.</u>
	n,		Equalized
No,	PIN 17-18-109-025-0000	\$	sed Value
1,176		\$	
1,177	17-18-109-027-0000		<u>-</u>
1,178	17-18-109-028-0000	\$	
1,179	17-18-109-030-0000	\$	
1,180	17-18-109-031-0000	\$	<del></del>
1,181	17-18-109-032-0000	\$	<u>-</u> _
1,182	17-18-109-033-0000	\$	
1,183	17-18-109-034-0000	\$	
1,184	17-18-109-035-0000	\$	<del></del>
1,185	17-18-109-036-0000	\$	<del>-</del>
1,186	17-18-109-037-0000	\$	
1,187	17-18-109-038-0000	\$	
1,188	17-18-109-039-0000	\$	
1,189	17-18-109-040-0000	\$	
1,190	17-18-109-041-0000	\$	
1,191	17-18-110-005-0000	\$	<u> </u>
1,192	17-18-110-006-0000	\$	
1,193	17-18-110-007-0000	\$	<del></del>
1,194	17-18-110-008-0000	\$	
1,195	17-18-110-009-0000	\$	
1,196	17-18-110-019-0000	\$	-
1,197	17-18-110-024-0000	\$	
1,198	17-18-110-025-0000	\$	<del></del>
1,199	17-18-110-026-0000	\$	
1,200	17-18-111-001-0000	\$	
1,201	17-18-111-002-0000	\$	<u> </u>
1,202	17-18-111-003-0000	\$	
1,203	17-18-111-004-0000	\$	- '
1,204	17-18-111-005-0000	\$	
1,205	17-18-111-006-0000	\$	-
1,206	17-18-111-007-0000	\$	
1,207	17-18-111-008-0000	\$	
1,208	17-18-111-009-0000	\$	-
1,209	17-18-111-010-0000	\$	-
1,210	17-18-111-011-0000	\$	
1,211	17-18-111-012-0000	\$	_
1,212	17-18-111-013-0000	\$	
1,213	17-18-111-014-0000	\$	
1,214	17-18-112-001-0000	\$	5,672
1,215	17-18-112-002-0000	\$	2,461
1,216	17-18-112-003-0000	. \$	1,134
1,217	17-18-112-004-0000	\$	4,148
1,218	17-18-112-005-0000	\$	4,148
1,219	17-18-112-006-0000	\$	2,705
1,220	17-18-112-007-0000	\$	6,230
1,221	17-18-112-008-0000	\$	1,445

Central West Expansion RPA.

2006 Equalized Assessed Values. (Page 31 of 104)

		Base	Equalized
No.	PIN		sed Value
1,222	17-18-112-009-0000	. \$	10,843
1,223	17-18-112-010-0000	\$	2,899
1,224	17-18-112-011-0000	\$	19,896
1,225	17-18-112-014-0000	\$	9,112
1,226	17-18-112-015-0000	\$	6,252
1,227	17-18-112-016-0000	\$	5,317
1,228	17-18-112-017-0000	\$	5,528
1,229	17-18-112-018-0000	\$	6,544
1,230	17-18-112-019-0000	\$	10,309
1,231	17-18-112-020-0000	\$	6,241
1,232	17-18-112-021-0000	\$	14,634
1,233	17-18-112-022-0000	\$	8,661
1,234	17-18-112-023-0000	\$	5,881
1,235	17-18-112-024-0000	\$	1,511
1,236	17-18-112-025-0000	\$	5,775
1,237	17-18-112-026-0000	\$	13,624
1,238	17-18-112-027-0000	\$	2,228
1,239	17-18-112-028-0000	\$	10,422
1,240	17-18-112-029-0000	\$	8,567
1,241	17-18-112-032-0000	\$	9,450
1,242	17-18-112-033-0000	\$	3,292
1,243	17-18-112-034-0000	\$	3,769
1,244	17-18-113-001-0000	\$	27,053
1,245	17-18-113-002-0000	\$	2,354
1,246	17-18-113-003-0000	\$	3,841
1,247	17-18-113-004-0000	\$	80,765
1,248	17-18-113-005-0000	\$	19,767
1,249	17-18-113-006-0000	\$	878
1,250	17-18-113-007-0000	\$	32,201
1,251	17-18-113-008-0000	\$	3,146
1,252	17-18-113-009-0000	\$	7,549
	17-18-113-010-0000	\$	1,846
1,253 1,254	17-18-113-011-0000	<del>                                      </del>	1,040
	17-18-113-012-0000	\$	
1,255	17-18-113-013-0000	\$	
1,256	17-18-113-014-0000	-   3	
1,257	17-18-113-017-0000	\$	11.400
1,258	17-18-113-024-0000	\$	11,409
1,259		- <del>  3</del> -	1 000
1,260	17-18-113-025-0000		1,009
	17-18-113-026-0000	-  \$	1,009
1,262	17-18-113-027-0000	\$	
1,263	17-18-113-028-0000	\$	
1,264	17-18-113-029-0000	. \$	
1,265	17-18-113-030-0000	\$	898
1,266	17-18-113-031-0000	\$	1,579
1,267	17-18-113-032-0000	\$	1,863

#### Central West Expansion RPA.

### 2006 Equalized Assessed Values. (Page 32 of 104)

PIN 18-113-033-0000 18-113-034-0000 18-113-035-0000 18-113-036-0000 18-113-042-0000 18-113-043-0000 18-113-044-0000 18-113-045-0000 18-113-046-0000 18-113-048-0000 18-113-049-0000 18-113-050-0000 18-113-051-0000 18-113-051-0000	\$ \$ \$ \$ \$ \$ \$ \$ \$ \$ \$ \$ \$ \$ \$ \$ \$ \$ \$	2,978 16,335 - - 5,504
18-113-034-0000 18-113-035-0000 18-113-036-0000 18-113-042-0000 18-113-043-0000 18-113-044-0000 18-113-045-0000 18-113-046-0000 18-113-048-0000 18-113-049-0000 18-113-050-0000 18-113-051-0000	\$ \$ \$ \$ \$ \$ \$ \$ \$ \$ \$ \$ \$ \$ \$ \$ \$ \$ \$	16,335 - - -
18-113-035-0000 18-113-036-0000 18-113-042-0000 18-113-043-0000 18-113-044-0000 18-113-045-0000 18-113-046-0000 18-113-047-0000 18-113-048-0000 18-113-049-0000 18-113-050-0000 18-113-051-0000	\$ \$ \$ \$ \$ \$ \$ \$ \$ \$ \$ \$ \$ \$ \$ \$ \$ \$ \$	-
18-113-036-0000 18-113-042-0000 18-113-043-0000 18-113-044-0000 18-113-045-0000 18-113-046-0000 18-113-047-0000 18-113-048-0000 18-113-049-0000 18-113-050-0000 18-113-051-0000	\$ \$ \$ \$ \$ \$ \$ \$ \$ \$ \$ \$ \$ \$ \$ \$ \$ \$ \$	5,504 - -
18-113-042-0000 18-113-043-0000 18-113-044-0000 18-113-045-0000 18-113-046-0000 18-113-047-0000 18-113-048-0000 18-113-049-0000 18-113-050-0000 18-113-051-0000	\$ \$ \$ \$ \$ \$ \$ \$ \$ \$ \$ \$ \$ \$ \$ \$ \$ \$ \$	5,504 - -
18-113-043-0000 18-113-044-0000 18-113-045-0000 18-113-046-0000 18-113-047-0000 18-113-048-0000 18-113-049-0000 18-113-050-0000 18-113-051-0000	\$ \$ \$ \$ \$	5,504
18-113-044-0000 18-113-045-0000 18-113-046-0000 18-113-047-0000 18-113-048-0000 18-113-049-0000 18-113-050-0000 18-113-051-0000	\$ \$ \$ \$	-
18-113-045-0000 18-113-046-0000 18-113-047-0000 18-113-048-0000 18-113-049-0000 18-113-050-0000 18-113-051-0000	\$ \$ \$	
18-113-046-0000 18-113-047-0000 18-113-048-0000 18-113-049-0000 18-113-050-0000 18-113-051-0000	\$	<u>-</u>
18-113-047-0000 18-113-048-0000 18-113-049-0000 18-113-050-0000 18-113-051-0000	\$	
18-113-048-0000 18-113-049-0000 18-113-050-0000 18-113-051-0000		8,720
18-113-049-0000 18-113-050-0000 18-113-051-0000	\$	0,720
18-113-050-0000 18-113-051-0000		4 426
18-113-051-0000	\$	4,436
	\$	3,431
	\$	3,499
	\$	7,704
18-113-053-0000	\$	1,295
18-113-054-0000	\$	14,084
8-113-055-0000	\$	1,262
8-113-056-0000	\$	1,831
8-113-057-0000	\$	1,269
8-113-058-0000	\$	
8-113-059-0000	\$	
8-113-060-0000	_   \$	
8-113-061-0000	\$	14.006
8-113-062-0000	\$	14,226
8-113-063-0000	- \$	37
8-114-001-0000	- \$	14,322
8-114-002-0000	\$	9,764
8-114-003-0000	\$	
8-114-004-0000	\$	<u>-</u>
8-114-005-0000	\$	-
8-114-006-0000	\$	15,680
8-114-008-0000	\$	6,838
8-114-011-0000	\$	1,700
8-114-012-0000	\$	5,691
8-114-013-0000	\$	7,830
8-114-014-0000	\$	13,162
8-114-015-0000	\$	514
8-114-016-0000	\$	-
3-114-017-0000	\$	
3-114-018-0000	\$	
3-114-019-0000	\$	-
		-
)-114 <del>-</del> U&U-UUU		1,367
		2
3-114-021-0000		8,831
8	8-114-018-0000 8-114-019-0000 8-114-020-0000 8-114-021-0000 8-114-022-0000	8-114-019-0000 \$ 8-114-020-0000 \$ 8-114-021-0000 \$

Central West Expansion RPA.

#### 2006 Equalized Assessed Values. (Page 33 of 104)

			Equalized
No.	PIN		ssed Value
1,314	17-18-114-024-0000	\$	
1,315	17-18-114-025-0000	\$	1,966
1,316	17-18-114-026-0000	\$	29,241
1,317	17-18-114-027-0000	\$	1,966
1,318	17-18-114-030-0000	\$	
1,319	17-18-114-031-0000	\$	12,443
1,320		\$	.5,590
1,321		\$	34,736
1,322	17-18-114-034-0000	\$	. 27,414
1,323	17-18-114-035-0000	\$	27,440
1,324	17-18-114-036-0000	\$	27,606
1,325	17-18-114-037-0000	\$	27,427
1,326	17-18-115-001-0000	\$	8,924
1,327	17-18-115-002-0000	\$	7,130
1,328	17-18-115-003-0000	\$	7,123
1,329	17-18-115-004-0000	\$	7,117
1,330	17-18-115-005-0000	\$	
1,331	17-18-115-006-0000	\$	1,038
1,332	17-18-115-007-0000	\$	
1,333	17-18-115-011-0000	\$	6,328
1,334	17-18-115-014-0000	\$	21,944
1,335	17-18-115-015-0000	\$	
1,336	17-18-115-016-0000	<u> </u>	
1,337	17-18-115-017-0000	\$	
1,338	17-18-115-018-0000	\$	22,269
1,339	17-18-115-019-0000	\$	1,469
1,340	17-18-115-020-0000	\$	
1,341	17-18-115-021-0000	\$	
1,342	17-18-115-022-0000	\$	
1,343	17-18-115-023-0000	\$	9,850
	17-18-115-024-0000	\$	18,708
1,344	17-18-115-025-0000	\$	12,981
1,345	17-18-115-026-0000	\$	
1,346	17-18-115-027-0000	-   \$	14,191 15,595
1,347	17-18-115-028-0000	\$	
1,348	17-18-115-029-0000	\$	8,062
1,349			16,968
1,350	17-18-115-030-0000	\$	14,574
1,351	17-18-116-001-0000	\$	2,302
1,352	17-18-116-002-0000	\$	
1,353	17-18-116-003-0000	\$	
1,354	17-18-116-004-0000	\$	
1,355	17-18-116-005-0000	\$	<u> </u>
1,356	17-18-116-006-0000	\$	2,309
1,357	17-18-116-010-0000	\$	50,286
1,358	17-18-116-011-0000	\$	49,634
1,359	17-18-116-012-0000	\$	49,298

Central West Expansion RPA.

#### 2006 Equalized Assessed Values. (Page 34 of 104)

		Base Equalized	
No,	PIN		ssed Value
1,360	17-18-116-013-0000	\$	49,172
1,361	17-18-116-014-0000	\$	49,172
1,362	17-18-116-016-0000	\$	13,038
1,363	17-18-116-019-0000	\$	8,983
1,364	17-18-116-020-0000	·\$	1,737
1,365	17-18-116-027-0000	\$	14,574
1,366	17-18-116-028-0000	\$	21,574
1,367	17-18-116-029-0000	\$	14,574
1,368	17-18-116-030-1001	\$	2,056
1,369	17-18-116-030-1002	\$	4,174
1,370	17-18-116-031-1001	\$	2,530
1,371	17-18-116-031-1002	\$	5,138
1,372	17-18-116-032-1001	\$	537
1,373	17-18-116-032-1002	\$	512
1,374	17-18-116-033-1001	\$	4,136
1,375	17-18-116-033-1002	\$	8,398
1,376	17-18-116-034-1001	\$	2,609
1,377	17-18-116-034-1002	\$	5,298
1,378	17-18-116-034-1003	\$	40
1,379	17-18-116-035-1001	\$	4,045
1,380	17-18-116-035-1002	\$	8,213
1,381	17-18-116-036-1001	\$	881
1,382	17-18-116-036-1002	\$	. 477
1,383	17-18-116-036-1003	\$	477
1,384	17-18-116-037-1001	\$	765
1,385	17-18-116-037-1002	\$	765
1,386	17-18-116-037-1003	\$	441
1,387	17-18-116-037-1004	\$	441
1,388	17-18-116-037-1005	\$	557
1,389	17-18-116-037-1006	\$	
1,390	17-18-116-038-1001	\$	3,036
1,391	17-18-116-038-1002	\$	1,449
1,392	17-18-116-038-1003	\$	4,829
	17-18-116-038-1004	\$	3,036
1,393	17-18-116-038-1005	\$	1,448
1,394	17-18-116-039-1001	\$	322
1,395	17-18-116-039-1002	\$	322
1,396	17-18-116-039-1002	\$	322
1,397		\$	320
1,398	17-18-116-039-1004		320
1,399	17-18-117-001-0000	\$	1 000
1,400	17-18-117-002-0000	\$	1,958
1,401	17-18-117-003-0000	\$	7,291
1,402	17-18-117-004-0000	\$	1,567
1,403	17-18-117-005-0000	\$	-
1,404	17-18-117-006-0000	\$	5,550
1,405	17-18-117-007-0000	\$	9,750

#### Central West Expansion RPA.

#### 2006 Equalized Assessed Values. (Page 35 of 104)

			Equalized
No.	PIN		ssed Value
1,406		\$	4,660
1,407		\$	13,212
1,408		\$	6,046
1,409		\$	<u>-</u>
1,410		\$	3,875
1,411	17-18-117-013-0000	\$	8,329
1,412		\$	944
1,413		\$	680
1,414		\$	<del>-</del>
1,415	17-18-117-021-0000	\$	3,483
1,416		\$	
1,417	17-18-117-031-0000	\$	
1,418	17-18-117-033-0000	\$	14,816
1,419	17-18-117-034-0000	\$	14,816
1,420	17-18-117-035-0000	\$	17,535
1,421	17-18-117-036-0000	\$	14,540
1,422	17-18-117-037-0000	\$	14,540
1,423	17-18-117-038-0000	\$	17,040
1,424	17-18-117-039-0000	\$	21,540
1,425	17-18-118-001-0000	\$	7,893
1,426	17-18-118-002-0000	\$	54,593
1,427	17-18-118-003-0000	\$	54,593
1,428	17-18-118-004-0000	\$	54,593
1,429	17-18-118-005-0000	\$	19,305
1,430	17-18-118-006-0000	\$	93,928
1,431	17-18-118-007-0000	\$	96,947
1,432	17-18-118-008-0000	\$	5,210
1,433	17-18-118-009-0000	\$	53,937
1,434	17-18-118-010-0000	\$	54,726
1,435	17-18-118-011-0000	\$	54,611
1,436	17-18-118-012-0000	\$	20,759
1,437	17-18-118-013-0000	\$	8,981
1,438	17-18-118-014-0000	\$	24,463
1,439	17-18-118-015-0000	\$	24,463
1,440	17-18-118-016-0000	\$	24,463
1,441	17-18-118-017-0000	\$	24,463
1,442	17-18-118-018-0000	\$ .	24,463
1,443	17-18-118-019-0000	\$	24,463
1,444	17-18-118-020-0000	\$	3,340
1,445	17-18-118-021-0000	\$	25,256
1,446	17-18-118-022-0000	\$	28,624
1,447	17-18-118-023-0000	\$ .	6,023
1,448	17-18-118-024-0000	\$	5,984
1,449	17-18-118-025-0000	\$	10,660
1,450	17-18-118-026-0000	\$	35,024
1,451	17-18-118-027-0000	\$	30,931
A, -V.A		<u> </u>	

#### Central West Expansion RPA.

#### 2006 Equalized Assessed Values. (Page 36 of 104)

No,	PIN		Base Equalized Assessed Value	
	17-18-118-028-0000	\$	12,343	
1,452	17-18-119-013-0000	\$		
1,453			841,428	
1,454	17-18-120-055-0000	\$	4,580	
1,455	17-18-120-089-0000	-   \$	219,655	
1,456	17-18-120-090-0000	\$	29,370	
1,457	17-18-120-091-0000	\$	715,986	
1,458	17-18-120-092-0000	\$	715,825	
1,459	17-18-120-093-0000	\$	77,312	
1,460	17-18-120-094-0000	\$	81,639	
1,461	17-18-120-095-0000	\$	50,892	
1,462	17-18-120-096-0000	\$	1 14,689	
1,463	17-18-120-097-0000	\$	475,216	
1,464	17-18-120-098-0000	\$	985,954	
1,465	17-18-121-001-0000	\$	-	
1,466	17-18-122-040-0000	\$		
1,467	17-18-122-041-0000	\$		
1,468	17-18-123-002-0000	\$	2,872	
1,469	17-18-123-003-0000	\$	11,782	
1,470	17-18-123-004-0000	\$	2,443	
1,471	17-18-123-005-0000	\$	21,191	
1,472	17-18-123-006-0000	\$	11,713	
1,473	17-18-123-007-0000	\$	6,902	
1,474	17-18-123-008-0000	\$	13,463	
1,475	17-18-123-009-0000	\$	30,073	
1,476	17-18-123-010-0000	\$	14,483	
1,477	17-18-123-011-0000	\$	3,478	
1,478	17-18-123-012-0000	\$	32,404	
1,479	17-18-123-013-0000	\$	2,038	
1,480	17-18-123-014-0000	\$	2,038	
1,481	17-18-123-016-0000	\$	1,035	
1,482	17-18-123-017-0000	s	<del></del>	
1,483	17-18-123-018-0000	\$		
1,484	17-18-123-019-0000	\$	8,986	
1,485	17-18-123-020-0000	\$	9,193	
	17-18-123-027-0000	<del>   </del>	23,344	
1,486	17-18-123-028-0000	\$	1,863	
1,487	17-18-123-030-0000	\$	1,603	
1,488	17-18-123-031-0000	\$	10,304	
1,489	17-18-123-032-0000	\$	6,461	
1,490				
1,491	17-18-123-033-0000	\$	14,788	
1,492	17-18-123-034-0000	\$	6,564	
1,493	17-18-123-035-0000	\$	11,643	
1,494	17-18-123-036-0000	\$		
1,495	17-18-123-037-0000	\$		
1,496	17-18-123-038-0000	\$	2,152	
1,497	17-18-123-039-0000	\$	8,212	

Central West Expansion RPA.

2006 Equalized Assessed Values. (Page 37 of 104)

No.	PIN		e Equalized essed Value
1,498	17-18-123-040-0000	\$	2,152
1,499	17-18-123-041-0000	\$	42,682
	17-18-123-042-0000	\$	12,002
1,500	17-18-123-043-0000	\$	
1,501 1,502	17-18-123-044-0000	\$	29,995
	17-18-123-045-0000	\$	15,318
1,503	17-18-123-046-0000	\$	14,466
1,504	17-18-123-047-0000	\$	54,615
1,505	17-18-123-048-0000	\$	5,717
1,506	17-18-123-054-0000	-   \$	3,717
1,507	17-18-123-055-0000	\$	
1,508	17-18-123-056-0000	\$	285,991
1,509	17-18-123-057-0000	\$	119,603
1,510	17-18-123-058-1001	\$	836
1,511	17-18-123-058-1001	\$	449
1,512	17-18-123-058-1002	\$	485
1,513	17-18-123-059-0000	\$	2,018
1,514	17-18-123-060-0000	\$	2,018
1,515	17-18-123-061-1001	\$	827
1,516	17-18-123-061-1002	\$	827
1,517	17-18-123-061-1003	\$	318
1,518	17-18-123-061-1004	\$	416
1,519	17-18-123-061-1005	\$	318
1,520	17-18-123-061-1006	\$	416
1,521	17-18-123-061-1007	\$	359
1,522	17-18-123-061-1008	\$	360
1,523	17-18-124-010-0000	\$	17,027
1,524	17-18-124-011-0000	\$	1,471
1,525	17-18-124-023-0000	\$	1,4/1
1,526	17-18-124-024-0000	\$	<del>-</del>
1,527	17-18-124-025-0000	\$	100 262
1,528	17-18-124-025-0000	\$	109,263
1,529	17-18-124-027-0000	\$	<del> </del>
1,530	<del></del>		54,854
1,531	17-18-124-028-0000	\$	80,923
1,532	17-18-125-034-0000	\$	1,870,925
1,533	17-18-125-035-0000	\$	18,898
1,534	17-18-125-036-0000	\$	381,056
1,535	17-18-125-037-0000	\$	42,339
1,536	17-18-125-038-0000	\$	228,154
1,537	17-18-125-039-0000	\$	197,555
1,538	17-18-125-040-0000	\$	39,194
1,539	17-18-125-041-0000	\$	39,195
1,540	17-18-125-042-0000	\$	265,218
1,541	17-18-126-003-0000	\$	3,141
1,542	17-18-126-004-0000	\$	3,141
1,543	17-18-126-005-0000	\$	6,282

Central West Expansion RPA.

#### 2006 Equalized Assessed Values. (Page 38 of 104)

No.	PIN		Equalized ssed Value
1,544	17-18-126-006-0000	\$	224,486
1,545		\$	224,486
1,546	1 - 10 101 111 10000	\$	11,072
1,547		\$	935
1,548	<del></del>	\$	3,261
1,549	· · · · · · · · · · · · · · · · · · ·	\$	3,913
1,550	+	\$	3,261
1,551	17-18-126-021-0000	\$	3,261
1,552	17-18-126-025-0000	\$	224,667
1,553	1-1-12-12-22-22-22-2	\$	224,667
1,554	17-18-126-027-0000	\$	224,667
1,555	17-18-126-028-0000	\$	5,552
1,556	17-18-126-029-0000	. \$	8,122
1,557	17-18-126-030-0000	\$	14,324
1,558	17-18-126-031-0000	\$	1,192
1,559	17-18-126-032-0000	\$	935
1,560	17-18-126-033-0000	\$	935
1,561	17-18-126-034-0000	\$	935
1,562	17-18-126-035-0000	\$	1,947
1,563	17-18-126-038-0000	\$	3,268
1,564	17-18-126-039-0000	\$	1,195
1,565	17-18-126-040-0000	\$	1,168
1,566	17-18-126-041-0000	\$	1,158
1,567	17-18-126-042-0000	\$	1,166
1,568	17-18-126-043-0000	\$	1,458
1,569	17-18-126-044-0000	\$	558,865
1,570	17-18-126-045-0000	\$	15,089
1,571	17-18-126-046-0000	\$	559,186
1,572	17-18-204-014-0000	\$	9,714
1,573	17-18-204-015-0000	\$	4,508
1,574	17-18-204-016-0000	\$	3,983
1,575	17-18-204-017-0000	\$	16,641
1,576	17-18-204-018-0000	\$	6,775
1,577	17-18-204-019-0000	\$	14,073
1,578	17-18-204-022-0000	\$	14,688
1,579	17-18-204-023-0000	\$	6,830
	17-18-204-024-0000	\$	13,210
1,580	17-18-204-025-0000	\$	8,262
1,581	17-18-204-026-0000	\$	14,315
1,582	17-18-205-015-0000	\$	7,172
1,583	17-18-205-016-0000	\$	
1,584	17-18-205-017-0000	\$	8,441
1,585	17-18-205-017-0000		7,013
1,586		\$	6,976
1,587	17-18-205-019-0000	\$	7,013
1,588	17-18-205-020-0000	\$	9,280
1,589	17-18-205-021-0000	\$	11,761

Central West Expansion RPA.

#### 2006 Equalized Assessed Values. (Page 39 of 104)

			Equalized
No,	PIN		ssed Value
1,590	17-18-206-025-0000	\$	<u> </u>
1,591	17-18-206-026-0000	\$	-
1,592	17-18-206-039-0000	\$	_
1,593	17-18-206-040-0000	\$	
1,594	17-18-206-041-0000	\$	
1 <b>,5</b> 95		\$	
1,596		. \$	
1,597	17-18-207-021-0000	\$	
1,598		\$	
1,599	17-18-208-002-1001	\$	6,349
1,600	17-18-208-002-1002	\$	9,091
1,601	17-18-208-002-1003	\$	6,782
1,602	17-18-208-002-1004	\$	5,916
1,603	17-18-208-002-1005	\$	6,493
1,604	17-18-208-002-1006	\$	9,668
1,605	17-18-208-002-1007	\$	5,287
1,606	17-18-208-002-1008	\$	6,060
1,607	17-18-208-002-1009	\$	6,638
1,608	17-18-208-002-1010	\$	9,235
1,609	17-18-208-002-1011	\$	7,070
1,610	17-18-208-002-1012	\$	6,205
1,611	17-18-208-002-1013	\$_	6,782
1,612	17-18-208-002-1014	\$	10,101
1,613	17-18-208-002-1015	\$	5,095
1,614	17-18-208-002-1016	\$	6,349
1,615	17-18-208-002-1017	\$	5,872
1,616	17-18-208-002-1018	\$	6,506
1,617	17-18-208-002-1019	\$	5,870
1,618	17-18-209-028-0000	\$	_
1,619	17-18-213-024-0000	\$	12,748
1,620	17-18-213-043-0000	\$	187
1,621	17-18-213-044-0000	\$	4,159
1,622	17-18-213-045-0000	\$	258,987
1,623	17-18-213-052-0000	\$	11,974
1,624	17-18-214-001-0000	\$	3,268
1,625	17-18-214-002-0000	\$	3,191
1,626	17-18-214-003-0000	\$	9,852
1,627	17-18-214-004-0000	\$	828
1,628	17-18-214-005-0000	\$	1,548
1,629	17-18-214-006-0000	\$	13,064
1,630	17-18-214-007-0000	\$	12,888
1,631	17-18-214-008-0000	- \$	1,293
	17-18-214-009-0000	\$	12,842
1,632	17-18-214-010-0000	\$	158,867
1,633	17-18-214-013-0000	\$	2,989
1,634	17-18-214-013-000	\$	
1,635	17-10-214-014-000	1 3	3,436

Central West Expansion RPA.

#### 2006 Equalized Assessed Values. (Page 40 of 104)

No.	PIN		Equalized sed Value
1,636	17-18-214-015-0000	\$	80,410
	17-18-214-016-0000	\$	00,410
1,637	17-18-214-017-0000		56,619
1,638	17-18-214-017-0000	\$	1,055
1,639	17-18-214-019-0000	\$	
1,640	<del></del>		1,051
1,641	17-18-214-020-1001 17-18-214-020-1002	\$	9,653
1,642	17-18-214-020-1002		9,653
1,643	17-18-214-020-1004	\$	9,653 8,637
1,644		\$	
1,645	17-18-214-020-1005	\$	13,208
1,646	17-18-215-001-0000	\$	192,400
1,647	17-18-215-002-0000	\$	23,785
1,648	17-18-215-003-0000	\$	16,408
1,649	17-18-215-004-0000	\$	6,694
1,650	17-18-215-005-0000	-   \$	20,567
1,651	17-18-215-008-0000	\$	21,967
1,652	17-18-215-011-0000	\$	14,137
1,653	17-18-215-013-0000	\$	213,175
1,654	17-18-215-014-0000	\$	109,725
1,655	17-18-215-016-1001	\$	26,093
1,656	17-18-215-016-1002	\$	34,920
1,657	17-18-215-016-1003	\$	18,462
1,658	17-18-215-016-1004 17-18-215-016-1005	\$	34,920
1,659		\$	20,096
1,660	17-18-215-016-1006 17-18-215-016-1007	\$	34,920
1,661		\$	26,093
1,662	17-18-215-016-1008	\$	26,893
1,663	17-18-215-016-1009	\$	39,140
1,664	17-18-215-016-1010	\$	24,705
1,665	17-18-215-016-1011	\$	27,244
1,666	17-18-215-016-1012	\$	38,373
1,667	17-18-216-011-0000	\$	-
1,668	17-18-216-041-0000	\$	
1,669	17-18-216-042-0000	\$	
1,670	17-18-216-043-0000	\$	
1,671	17-18-217-033-0000	\$	- 4 - 5 -
1,672	17-18-218-001-0000	\$	4,189
1,673	17-18-218-002-0000	\$	2,404
1,674	17-18-218-003-0000	\$	2,293
1,675	17-18-218-004-0000	\$	2,302
1,676	17-18-218-005-0000	\$	` -
1,677	17-18-218-006-0000	\$	-
1,678	17-18-218-007-0000	\$	-
1,679	17-18-218-008-0000	\$	2,110
1,680	17-18-218-032-0000	\$	6,590
1,681	17-18-218-033-0000	\$	2,479

Central West Expansion RPA.

#### 2006 Equalized Assessed Values. (Page 41 of 104)

	1		Equalized
No,	PIN	Asse	ssed Value
1,682	17-18-218-034-0000	\$	1,245
1,683	17-18-218-035-0000	\$	1,277
1,684	.17-18-218-036-0000	\$	1,665
1,685	17-18-218-041-0000	\$	
1,686	17-18-219-001-0000	\$	5,873
1,687	17-18-219-002-0000	\$	<u>-</u>
1,688	17-18-219-007-0000	\$	1,094
1,689	17-18-219-008-0000	\$ .	-
1,690	17-18-219-009-0000	- \$	-
1,691	17-18-219-010-0000	\$	
1,692	17-18-219-017-0000	\$	2,330
1,693	17-18-219-028-0000	\$	311,466
1,694	17-18-219-034-0000	\$	-
1,695	17-18-219-035-0000	\$	39,663
1,696	17-18-219-036-0000	\$	<del></del>
1,697	17-18-219-037-0000	\$	<del></del>
1,698	17-18-220-001-0000	\$	
1,699	17-18-220-002-0000	\$	
1,700	17-18-220-003-0000	\$	
1,701	17-18-220-004-0000	\$	·
1,702	17-18-220-005-0000	\$	<del></del>
1,703	17-18-220-006-0000	\$	
1,704	17-18-220-007-0000	\$	
1,705	17-18-220-008-0000	\$	
1,706	17-18-220-009-0000	\$	
1,707	17-18-220-010-0000	\$	
1,708	17-18-220-011-0000	\$	
1,709	17-18-220-012-0000	\$	-
1,710	17-18-220-013-0000	\$	
1,711	17-18-220-014-0000	\$	
1,712	17-18-220-015-0000	\$	_
1,713	17-18-220-016-0000	\$	
1,714	17-18-220-017-0000	\$	
1,715	17-18-220-018-0000	\$	1,740
1,716	17-18-220-019-0000	\$	,
	17-18-221-001-0000	\$	-
1,717	17-18-221-002-0000	\$	·-
1,718	17-18-221-003-0000	\$	
1,719 1,720	17-18-221-004-0000	\$	-
<del></del>	17-18-221-005-0000	\$	
1,721	17-18-221-006-0000	\$	_
1,722			
1,723	17-18-221-007-0000		·
1,724	17-18-221-008-0000	\$	-
1,725	17-18-221-009-0000	\$	-
1,726	17-18-221-010-0000	\$	-
1,727	17-18-221-011-0000	\$	-

#### Central West Expansion RPA.

#### 2006 Equalized Assessed Values. (Page 42 of 104)

<u>.</u>	T	Τ_	
No.	PIN		Equalized ssed Value
1,728	17-18-221-012-0000	\$	1,314
1,729	17-18-221-013-0000	\$	
1,730	17-18-221-014-0000	\$	
1,731	17-18-221-015-0000	\$	<del></del>
1,732	17-18-221-016-0000	\$	
1,733	17-18-221-017-0000	\$	
1,734	17-18-221-018-0000	\$	<del></del>
1,735	17-18-221-019-0000	\$	
1,736	17-18-221-020-0000	\$	1,234
1,737	17-18-221-021-0000	\$	5,363
1,738	17-18-221-022-0000	\$	3,917
1,739	17-18-221-023-0000	\$	14,156
1,740	17-18-222-006-0000	\$	,120
1,741	17-18-222-007-0000	\$	<u> </u>
1,742	17-18-222-008-0000	\$	
1,743	17-18-222-009-0000	\$	
1,744	17-18-222-010-0000	\$	· -
1,745	17-18-222-011-0000	\$	
1,746	17-18-222-012-0000	\$	
1,747	17-18-222-013-0000	\$	-
1,748	17-18-222-014-0000	\$	<del>-</del>
1,749	17-18-222-015-0000	\$	
1,750	17-18-223-008-0000	\$	7,998
1,751	17-18-223-009-0000	\$	94,507
1,752	17-18-223-010-0000	\$	5,761
1,753	17-18-223-011-0000	\$	5,761
1,754	17-18-223-012-0000	\$	6,274
1,755	17-18-223-013-0000	\$	4,676
1,756	17-18-223-014-0000	\$	6,865
1,757	17-18-223-015-0000	\$	6,023
1,758	17-18-223-016-0000	\$	7,146
1,759	17-18-223-017-0000	\$	6,585
1,760	17-18-223-018-0000	\$	6,585
1,761	17-18-223-033-0000	\$	3,786
1,762	17-18-223-034-0000	. \$	238,501
1,763	17-18-223-038-0000	\$	12,903
1,764	17-18-223-039-0000	\$	277,434
1,765	17-18-223-040-0000	\$	178,270
1,766	17-18-223-045-0000	\$	8,194
1,767	17-18-223-046-0000	\$	45,821
1,768	17-18-223-047-0000	\$	18,662
1,769	17-18-223-048-0000	\$.	8,347
1,770	17-18-223-049-0000	\$	13,940
1,771	17-18-223-050-0000	s	352,703
1,772	17-18-223-051-0000	\$	65,077
1,773	17-18-223-055-0000	\$	431,073
		ــــــــــــــــــــــــــــــــــــــ	,

Central West Expansion RPA.

2006 Equalized Assessed Values. (Page 43 of 104)

No,	PIN	Equalized ssed Value
	17-18-223-056-0000	\$ 424,884
1,774	17-18-223-057-0000	\$ 88,432
1,775	<u>,                                      </u>	\$
1,776	17-18-223-058-0000	\$ 19,013
1,777	17-18-224-035-0000	 <del>-</del>
1,778	17-18-225-036-0000	\$ 
1,779	17-18-226-026-0000	\$ 
1,780	17-18-227-033-0000	\$ 
1,781	17-18-501-002-0000	\$ 
1,782	17-18-501-003-0000	\$ 
1,783	17-18-501-005-0000	\$ <del>-</del>
1,784	17-18-501-006-0000	\$ <del></del>
1,785	17-18-501-007-0000	\$ 
1,786	17-18-501-008-0000	\$ <u> </u>
1,787	17-18-501-009-0000	\$ 
1,788	17-18-501-010-0000	\$ 
1,789	17-18-501-012-8001	\$ 
1,790	17-18-501-012-8002	\$ 4,238
1,791	17-08-321-001-0000	\$ 
1,792	17-08-332-001-0000	\$ 5,984
1,793	17-08-332-002-0000	\$ 9,432
1,794	17-08-332-003-0000	\$ 9,214
1,795	17-08-332-004-0000	\$ 9,354
1,796	17-08-332-005-0000	\$ 651,661
1,797	17-08-332-006-0000	\$ 7,630
1,798	17-08-332-007-0000	\$ 36,751
1,799	17-08-332-008-0000	\$ 
1,800	17-08-332-010-0000	\$ 
1,801	17-08-332-011-0000	\$ 
1,802	17-08-332-012-0000	\$ <del>-</del>
1,803	17-08-332-013-0000	\$ · <u>-</u>
1,804	17-08-332-014-0000	\$ 
1,805	17-17-100-001-0000	\$ 
1,806	17-17-101-001-0000	\$ 17,374
1,807	17-17-101-008-0000	\$ 63,827
1,808	17-17-101-010-0000	\$ 21,797
1,809	17-17-101-011-0000	\$ 33,126
1,810	17-17-101-020-0000	\$ 19,490
1,811	17-17-101-021-0000	\$ 15,185
1,812	17-17-101-022-0000	\$ 16,266
1,813	17-17-101-023-0000	\$ 17,088
1,814	17-17-101-024-0000	\$ 161,326
1,815	17-17-101-031-0000	\$ 12,290
1,816	17-17-101-032-0000	\$ 28,607
1,817	17-17-101-033-0000	\$ 64,370
1,818	17-17-104-002-0000	\$ 
	17-17-106-001-0000	\$ 
1,819	17-17-100-001-0000	 

Central West Expansion RPA.

#### 2006 Equalized Assessed Values. (Page 44 of 104)

No.	PIN		Equalized ssed Value
1,820	17-17-106-002-0000	\$-	
1,821		\$	-
1,822	1 - 1 - 1 - 1 - 1 - 1 - 1 - 1 - 1 - 1 -	\$	
1,823	17-17-106-017-0000	\$	<del></del>
1,824	17-17-106-018-0000	\$	
1,825	17-17-106-019-0000	\$	-
1,826	17-17-106-020-0000	\$	
1,827	17-17-106-021-0000	\$	
1,828	17-17-106-022-0000	\$	
1,829	17-17-106-023-0000	- s	16,772
1,830	17-17-106-024-0000	\$	65,039
1,831	17-17-106-025-0000	-   s	10,333
1,832	17-17-106-026-0000	i \$	70,694
1,833	17-17-106-027-0000	\$	232,933
1,834	17-17-106-028-0000	\$	53,096
1,835	17-17-106-029-0000	\$	17,533
1,836	17-17-106-030-0000	\$	204,719
1,837	17-17-106-032-0000	\$	
1,838	17-17-106-033-0000	\$	_
1,839	17-17-107-001-0000	\$	-
1,840	17-17-107-002-0000	\$	6,958
1,841	17-17-107-003-0000	\$	3,039
1,842	17-17-107-008-0000	\$	-
1,843	17-17-107-013-0000	\$	
1,844	17-17-107-014-0000	\$	<del></del>
1,845	17-17-107-015-0000	\$	<del></del>
1,846	17-17-107-016-0000	\$	-
1,847	17-17-107-017-0000	\$	<del> </del>
1,848	17-17-107-021-0000	\$	<del></del>
1,849	17-17-107-022-0000	\$	222,845
1,850	17-17-107-023-0000	\$	-
1,851	17-17-107-024-0000	\$	<del>-</del>
1,852	17-17-107-025-0000	\$	
1,853	17-17-107-026-0000	\$	
1,854	17-17-107-027-0000	\$	<del></del>
1,855	17-17-107-040-0000	\$	2,662
1,856	17-17-107-041-0000	\$	-
1,857	17-17-107-042-0000	\$	
	.17-17-107-043-0000	\$	<del> </del>
1,859	17-17-107-048-0000	\$	
1,860	17-17-107-049-0000	\$	
	17-17-107-051-0000	\$	··· <u> </u>
1,861 1,862	17-17-107-052-0000	\$	<del></del>
	17-17-107-053-0000	\$	<del></del>
1,863	17-17-107-054-0000	\$	<del></del>
1,864	17-17-107-055-0000	<del>*</del>	<del></del> -
1,865	17-17-107-053-0000	1 3	<u> </u>

Central West Expansion RPA.

#### 2006 Equalized Assessed Values. (Page 45 of 104)

[		Base Equalize	d
No.	PIN	Assessed Valu	e
1,866	17-17-107-056-0000	\$	
1,867	17-17-107-057-0000	\$	-
1,868	17-17-107-058-0000	\$	-
1,869	17-17-108-001-0000	\$	-
1,870	17-17-109-013-0000	\$ 197,2	48
1,871	17-17-109-016-0000	\$ 110,8	98
1,872	17-17-109-019-0000	\$ 13,4	91
1,873	17-17-109-020-0000	\$ 6,8	12
1,874	17-17-109-021-0000	\$ 6,8	01
1,875	17-17-109-022-0000	\$ 20,7	92
1,876	17-17-109-023-0000	\$ 15,1	13
1,877	17-17-109-024-0000	\$ 27,0	74
1,878	17-17-109-025-0000	\$	-
1,879	17-17-109-026-0000	\$ 300,7	83
1,880	17-17-109-027-0000	\$ 278,8	
1,881	17-17-109-028-0000	\$ 42,7	
1,882	17-17-109-029-0000	\$	_
1,883	17-17-109-030-0000	\$ 14,9	65
1,884	17-17-109-031-0000	\$ 50,4	23
1,885	17-17-111-003-0000	\$	-
1,886	17-17-111-004-0000	\$	-
1,887	17-17-111-005-0000	\$	-
1,888	17-17-111-006-0000	\$	-
1,889	17-17-111-009-0000	\$	-
1,890	17-17-111-010-0000	\$	-
1,891	17-17-111-013-0000	\$	-
1,892	17-17-111-016-0000	\$	_
1,893	17-17-111-019-0000	\$	
1,894	17-17-111-020-0000	\$	_
1,895	17-17-111-021-0000	\$	_
1,896	17-17-111-022-0000	\$	-
1,897	17-17-111-023-0000	\$	-
1,898	17-17-111-024-0000	\$	_
1,899	17-17-111-026-0000	\$	_
1,900	17-17-111-027-0000	\$	_
1,901	17-17-111-031-0000	\$	_
1,902	17-17-111-032-0000	\$	
	17-17-111-035-0000	\$	
1,903	17-17-111-035-0000	\$	_
1,904	17-17-111-037-0000	\$	_
1,905	17-17-111-037-0000	\$	
1,906	17-17-111-046-0000		
1,907		\$	_
1,908	17-17-111-047-0000	\$	_
1,909	17-17-111-048-0000	\$	
1,910	17-17-111-052-0000	\$	_
1,911	17-17-111-053-0000	\$ .	

Central West Expansion RPA.

#### 2006 Equalized Assessed Values. (Page 46 of 104)

		Base Equalized
No.	PIN	Assessed Value
1,912	17-17-111-059-0000	\$ -
1,913	17-17-111-060-0000	\$ -
1,914	17-17-111-061-0000	\$ -
1,915	17-17-111-062-0000	\$ -
1,916		
1,917	17-17-111-064-0000	\$ -
1,918	17-17-111-065-0000	\$ -
1,919	17-17-111-066-0000	\$ -
1,920	17-17-111-067-0000	\$
1,921	17-17-111-068-0000	\$ -
1,922	17-17-111-069-0000	\$ -
1,923	17-17-111-070-0000	\$ -
1,924	17-17-112-003-0000	\$ -
1,925	17-17-112-004-0000	\$ -
1,926	17-17-112-005-0000	\$ -
1,927	17-17-112-006-0000	\$ -
1,928	17-17-112-007-0000	\$ -
1,929	17-17-112-010-0000	\$ -
1,930	17-17-112-013-0000	\$ -
1,931	17-17-112-014-0000	\$ -
1,932	17-17-112-015-0000	\$ -
1,933	17-17-112-016-0000	\$ -
1,934	17-17-112-022-0000	\$ -
1,935	17-17-112-023-0000	\$ -
1,936	17-17-112-034-0000	\$ -
1,937	17-17-112-035-0000	\$ -
1,938	17-17-112-036-0000	\$ -
1,939	17-17-112-037-0000	\$ -
1,940	17-17-112-043-0000	\$ -
1,941	17-17-112-044-0000	\$ -
1,942	17-17-112-045-0000	\$ -
	17-17-112-050-0000	\$
1,943	17-17-112-051-0000	\$ -
1,944	17-17-112-052-0000	\$ -
1,945	17-17-112-053-0000	\$ -
1,946	17-17-112-054-0000	\$ -
1,947	17-17-112-055-0000	\$ -
1,948		
1,949	17-17-112-056-0000	
	17-17-112-057-0000	
1,951	17-17-112-058-0000	-
1,952	17-17-112-059-0000	-
1,953	17-17-112-060-0000	-
1,954	17-17-112-061-0000	\$ -
1,955	17-17-112-062-0000	\$ -
1,956	17-17-113-001-0000	\$ 1,986
1,957	17-17-113-002-0000	\$ 1,842

Central West Expansion RPA.

#### 2006 Equalized Assessed Values. (Page 47 of 104)

		Base	Equalized
No,	PIN		ssed Value
1,958	17-17-113-003-0000	\$	1,842
1,959	17-17-113-004-0000	\$	
1,960	17-17-113-005-0000	\$	-
1,961	17-17-113-006-0000	\$	· ~
1,962	17-17-113-031-0000	\$	63,479
1,963	17-17-113-032-0000	\$	6,618
1,964	17-17-113-033-0000	\$	5,099
1,965	17-17-113-034-0000	\$	9,459
1,966	17-17-113-035-0000	\$	9,459
1,967	17-17-113-036-0000	\$	46,005
1,968	17-17-113-037-0000	\$	58,796
1,969	17-17-113-038-0000	\$	73,081
1,970	17-17-113-039-0000	\$	114,565
1,971	17-17-113-040-0000	\$	258,155
1,972	17-17-113-043-0000	\$	23,103
1,973	17-17-113-044-0000	\$	11,549
1,974	17-17-113-045-0000	\$	8,818
1,975	17-17-113-046-0000	\$	247,654
1,976	17-17-113-047-0000	\$	16,548
1,977	17-17-113-049-0000	\$	17,934
1,978	17-17-113-051-0000	\$	
1,979	17-17-113-054-0000	\$	607,510
1,980	17-17-113-055-0000	\$	2,641
1,981	17-17-113-056-0000	\$	2,558
1,982	17-17-113-057-0000	\$	11,106
1,983	17-17-113-058-0000	\$	9,422
1,984	17-17-113-059-0000	\$	9,422
1,985	17-17-113-060-0000	\$	7,903
1,986	17-17-113-061-0000	\$	7,792
1,987	17-17-113-062-0000	\$	6,337
1,988	17-17-113-063-0000	s	9,397
1,989	17-17-113-064-0000	- <del>'</del> \$	4,020
1,990	17-17-113-065-0000	\$	2,580
1,991	17-17-113-066-0000	\$	2,713
1,992	17-17-113-067-0000	\$	2,719
1,993	17-17-113-068-0000	<u> </u>	2,719
	17-17-113-069-0000	\$	2,719
1,994	17-17-113-070-0000		2,393
1,995	17-17-113-071-0000	\$	2,391
1,996	17-17-113-072-0000		2,717
1,997	17-17-113-072-0000	\$	2,717
1,998	17-17-113-074-0000		
1,999		\$	2,717
2,000	17-17-113-075-0000	\$ .	2,711
2,001	17-17-113-076-0000	\$	9,751
2,002	17-17-113-077-0000	\$	2,473
2,003	17-17-113-078-0000	\$	2,473

Central West Expansion RPA.

#### 2006 Equalized Assessed Values. (Page 48 of 104)

<u></u>	<u> </u>	Rase	Equalized
No,	PIN		sed Value
2,004	17-17-113-079-0000	\$	2,473
2,005	17-17-113-080-0000	\$	2,473
2,006	17-17-113-081-0000	\$	9,395
2,007	17-17-113-082-0000	\$	9,420
2,008	17-17-113-083-0000	\$	9,420
2,009	17-17-113-084-0000	\$	9,395
2,010	17-17-113-085-0000	\$	9,729
2,011	17-17-113-086-0000	\$	9,811
2,012	17-17-113-087-0000	\$	166
2,013	17-17-113-088-0000	\$	373
2,014	17-17-113-090-0000	\$	58
2,015	17-17-113-091-0000	\$	2,580
2,016	17-17-113-092-0000	\$	9,753
2,017	17-17-113-093-0000	\$	9,397
2,018	17-17-113-094-0000	\$	9,397
2,019	17-17-113-095-0000	\$	4,797
2,020	17-17-113-096-0000	\$	7,019
2,021	17-17-113-097-0000	\$	4,977
2,022	17-17-113-098-0000	\$	2,580
2,023	17-17-113-099-0000	\$	2,558
2,024	17-17-113-100-0000	\$.	2,474
2,025	17-17-113-101-0000	\$	101
2,026	17-17-113-102-0000	\$	337
2,027	17-17-113-103-0000	\$	9,729
2,028	17-17-113-104-0000	\$	2,556
2,029	17-17-113-105-0000	\$	2,578
2,030	17-17-113-106-0000	\$	9,417
2,031	17-17-113-107-0000	\$	2,473
2,032	17-17-113-108-0000	\$	2,473
2,033	17-17-113-109-0000	\$	9,354
2,034	17-17-113-110-0000	\$	9,729
2,035	17-17-113-111-0000	\$	2,578
2,036	17-17-113-112-0000	\$	2,578
2,037	17-17-113-113-0000	\$	57
2,038	17-17-113-114-0000	\$_	167
2,039	17-17-113-115-1001	\$	545
2,040	17-17-113-115-1002	\$	545
2,041	17-17-113-115-1003	\$	545
2,042	17-17-113-115-1004	\$	545
2,043	17-17-113-115-1005	\$	545
2,044	17-17-113-115-1006	\$	545
2,045	17-17-113-115-1007	\$	545
2,046	17-17-113-115-1008	\$.	545
2,047	17-17-113-115-1009	\$	545
2,048	17-17-113-115-1010	\$	545
2,049	17-17-113-115-1011	\$	545
		<del>- 1</del>	

Central West Expansion RPA.

#### 2006 Equalized Assessed Values. (Page 49 of 104)

No.	No. PIN		Equalized sed Value
2,050	17-17-113-115-1012	\$	545
2,051	17-17-113-115-1013	\$	545
2,052	17-17-113-115-1014	\$	545
2,053	17-17-113-115-1015	\$	545
2,054	17-17-113-115-1016	\$	545
2,055	17-17-113-115-1017	\$	545
2,056	17-17-113-115-1018	\$	545
2,057	17-17-113-115-1019	\$	545
2,058	17-17-113-115-1020	\$	545
2,059	17-17-113-115-1021	\$	545
2,060	17-17-113-115-1022	\$	545
2,061	17-17-113-115-1023	\$	545
2,062	17-17-113-115-1024	\$	545
2,063	17-17-113-115-1025	\$	545
2,064	17-17-113-115-1026	\$	545
2,065	17-17-113-115-1027	\$	545
2,066	17-17-113-115-1028	\$	545
2,067	17-17-113-115-1029	\$	545
2,068	17-17-113-115-1030	\$	545
2,069	17-17-113-115-1031	\$	545
2,070	17-17-113-115-1032	\$	545
2,071.	17-17-113-115-1033	\$	545
2,072	17-17-113-115-1034	\$	545
2,073	17-17-113-115-1035	\$	545
2,074	17-17-113-115-1036	\$	545
2,075	17-17-113-115-1037	\$	545
2,076	17-17-113-115-1038	\$	545
2,077	17-17-113-115-1039	\$	545
2,078	17-17-113-115-1040	\$	545
2,079	17-17-113-115-1041	\$	545
2,080	17-17-113-115-1042	. \$	545
2,081	17-17-113-115-1043	\$	545
2,082	17-17-113-115-1044 17-17-113-115-1045	\$	545 545
2,083	17-17-113-115-1046	\$	. 545
2,084	17-17-113-115-1047		
2,085		\$	545
2,086	17-17-113-115-1048 17-17-113-115-1049	\$	545 545
2,087	17-17-113-115-1050	\$	545
2,088	17-17-113-115-1051		545
	17-17-113-115-1052	\$	545 545
2,091	17-17-113-115-1053 17-17-113-115-1054	\$	. 545
2,092		\$	545
2,093	17-17-113-115-1055 17-17-113-115-1056	\$	545
2,094		\$	545
2,095	17-17-113-115-1057	\$	545

Central West Expansion RPA.

#### 2006 Equalized Assessed Values. (Page 50 of 104)

No. 2,096 2,097 2,098 2,099 2,100 2,101 2,102 2,103	PIN 17-17-113-115-1058 17-17-113-115-1059 17-17-113-115-1060 17-17-113-115-1061 17-17-113-115-1062 17-17-113-115-1063 17-17-113-115-1064	Asses   \$   \$   \$   \$   \$   \$   \$   \$   \$	852 852 852 852 852
2,097 2,098 2,099 2,100 2,101 2,102 2,103	17-17-113-115-1059 17-17-113-115-1060 17-17-113-115-1061 17-17-113-115-1062 17-17-113-115-1063	\$ \$ \$	852 852
2,098 2,099 2,100 2,101 2,102 2,103	17-17-113-115-1060 17-17-113-115-1061 17-17-113-115-1062 17-17-113-115-1063	\$ \$ \$	852
2,099 2,100 2,101 2,102 2,103	17-17-113-115-1061 17-17-113-115-1062 17-17-113-115-1063	\$	
2,100 2,101 2,102 2,103	17-17-113-115-1062 17-17-113-115-1063	\$	852
2,101 2,102 2,103	17-17-113-115-1063		
2,101 2,102 2,103		9	545
2,102 2,103	17-17-113-115-1064	į •	. 545
2,103		\$	545
	17-17-113-115-1065	\$	545
2,104	17-17-113-115-1066	\$	545
2,105	17-17-113-115-1067	\$	545
2,106	17-17-113-115-1068	\$	102
2,107	17-17-113-115-1069	\$	102
2,108	17-17-113-115-1070	\$	6,548
2,109	17-17-113-115-1071	\$	6,548
2,110	17-17-113-115-1072	\$	5,150
2,111	17-17-113-115-1073	\$	5,150
2,112	17-17-113-115-1074	\$	5,764
2,113	17-17-113-115-1075	\$	5,457
2,114	17-17-113-115-1076	\$	7,162
	17-17-113-115-1077	\$	5,627
2,115	17-17-113-115-1078	\$	5,150
2,116 2,117	17-17-113-115-1079	\$	6,071
	17-17-113-115-1080	\$	7,299
2,118	17-17-113-115-1080	\$	6,855
2,119	17-17-113-115-1082	\$	6,855
2,120	17-17-113-115-1082	\$	5,457
2,121	17-17-113-115-1084	\$	5,627
2,122	17-17-113-115-1085	\$	6,071
2,123		\$	
2,124	17-17-113-115-1086		5,934
2,125	17-17-113-115-1087	\$	7,469
2,126	17-17-113-115-1088	\$	5,934
2,127	17-17-113-115-1089	\$	5,457
2,128	17-17-113-115-1090	\$	5,627
2,129	17-17-113-115-1091	\$	7,810
	17-17-113-115-1092	\$	5,764
	17-17-113-115-1093	\$	7,128
	17-17-113-115-1094	\$	6,821
	17-17-113-115-1095	\$	10,402
2,134	17-17-113-115-1096	\$	10,096
2,135	17-17-113-115-1097	\$	9,209
	17-17-113-115-1098	\$	10,709
	17-17-113-115-1099	\$	6,821
	17-17-113-115-1100	\$	7,299
	17-17-113-115-1101	\$	7,026
	17-17-113-115-1102	\$	6,821
	17-17-113-115-1103	s	6,821

Central West Expansion RPA.

#### 2006 Equalized Assessed Values. (Page 51 of 104)

[ ,,	No. PIN		Equalized
	PIN		sed Value
2,142	17-17-113-115-1104	\$	7,299
2,143	17-17-113-115-1105	\$	8,799
2,144	17-17-113-115-1106	\$	8,629
2,145	17-17-113-115-1107	\$	8,459
2,146	17-17-113-115-1108	\$	8,322
2,147	17-17-113-115-1109	\$	6,787
2,148	17-17-113-115-1110	\$	7,094
2,149	17-17-113-115-1111	\$	8,629
2,150	17-17-113-115-1112	\$	9,133
2,151	17-17-113-116-1001	\$	2,751
2,152	17-17-113-116-1002	\$	2,888
2,153	17-17-113-116-1003	\$	946
2,154	17-17-113-116-1004	\$	818
2,155	17-17-113-116-1005	\$	748
2,156	17-17-113-116-1006	\$	949
2,157	17-17-113-116-1007	\$	760
2,158	17-17-113-116-1008	\$	890
2,159	17-17-113-116-1009	\$	508
2,160	17-17-113-116-1010	\$	537
2,161	17-17-113-116-1011	\$	537
2,162	17-17-113-116-1012	\$	523
2,163	17-17-113-116-1013	\$	881
2,164	17-17-113-116-1014	\$	764
2,165	17-17-113-116-1015	\$	946
2,166	17-17-113-116-1016	\$	818
2,167	17-17-113-116-1017	\$	748
2,168	17-17-113-116-1018	\$	949
2,169	17-17-113-116-1019	\$	760
2,170	17-17-113-116-1020	\$	890
2,171	17-17-113-116-1021	\$	508
2,172	17-17-113-116-1022	\$	537
2,173	17-17-113-116-1023	\$	537
2,174	17-17-113-116-1024	\$	523
2,175	17-17-113-116-1025	\$	881
2,176	17-17-113-116-1026	\$	756
2,177	17-17-113-116-1027	\$	946
2,178	17-17-113-116-1028	\$	818
2,179	17-17-113-116-1029	\$	748
2,180	17-17-113-116-1030	\$	949
2,181	17-17-113-116-1031	\$	760
2,182	17-17-113-116-1032	\$	890
2,183	17-17-113-116-1033	\$	508
2,184	17-17-113-116-1034	\$	537
	17-17-113-116-1035	\$	537
2,185	17-17-113-116-1036	<del>     </del>	523
2,186	17-17-113-116-1037	<del>  3</del>   -	881
2,187	11-11-113-110-1037		<u></u>

#### Central West Expansion RPA.

#### 2006 Equalized Assessed Values. (Page 52 of 104)

No,	PIN		Equalized sed Value
2,188	17-17-113-116-1038	\$	756
	17-17-113-116-1039	Š	946
2,189	17-17-113-116-1040	\$	818
2,190	17-17-113-116-1040	\$	748
2,191	17-17-113-116-1042	\$	949
2,192	17-17-113-116-1042	\$	760
2,193	ļ.,,,	\$	890
2,194	17-17-113-116-1045	\$	508
2,195	17-17-113-116-1045	\$	537
2,196	17-17-113-116-1047	\$	537
2,197	17-17-113-116-1048	\$	5 <b>23</b>
2,198	17-17-113-116-1049	-   \$	594
2,199	17-17-113-116-1050	\$	756
2,200	17-17-113-116-1050	-   \$	946
2,201	17-17-113-116-1052	\$	818
2,202	17-17-113-116-1052	\$	748
2,203	17-17-113-116-1054	- 3	949
2,204	17-17-113-116-1055	\$	760
2,205 2,206	17-17-113-116-1056	\$	890
2,207	17-17-113-116-1057	\$	500
2,208	17-17-113-116-1058	\$	537
2,209	17-17-113-116-1059	- <del>'</del> \$	537
2,210	17-17-113-116-1060	\$	523
2,211	17-17-113-116-1061	\$	881
2,212	17-17-113-116-1062	\$	756
2,213	17-17-113-116-1063	\$	1,169
2,214	17-17-113-116-1064	\$	978
2,215	17-17-113-116-1065	\$	1,292
2,216	17-17-113-116-1066	\$	801
2,217	17-17-113-116-1067	\$	1,074
2,218	17-17-113-116-1068	\$	856
2,219	17-17-113-116-1069	\$	861
2,220	17-17-113-116-1070	\$	1,051
	17-17-113-116-1071	\$	729
2,221	17-17-113-116-1072	\$	1,169
2,222	17-17-113-116-1073	\$	978
2,223	17-17-113-116-1074	\$	1.292
2,224	17-17-113-116-1075	\$	801
2,225	17-17-113-116-1076	\$	1,074
2,226	17-17-113-116-1077	\$	856
2,227	17-17-113-116-1077	\$	
2,228	<del> </del>		861
2,229	17-17-113-116-1079 17-17-113-116-1080	\$	1,051
2,230			511
2,231	17-17-113-116-1081	\$	101
2,232	17-17-113-116-1082	\$	101
2,233	17-17-113-116-1083	\$	101

#### Central West Expansion RPA.

#### 2006 Equalized Assessed Values. (Page 53 of 104)

		Base Equalized	
No.	PIN		ed Value
2,234	17-17-113-116-1084	\$	101
2,235	17-17-113-116-1085	\$	101
2,236	17-17-113-116-1086	\$	101
2,237	17-17-113-116-1087	\$	101
2,238	17-17-113-116-1088	\$	101
2,239	17-17-113-116-1089	\$	101
2,240	17-17-113-116-1090	\$	101
2,241	17-17-113-116-1091	\$	101
2,242	17-17-113-116-1092	\$	101
2,243	17-17-113-116-1093	\$	101
2,244	17-17-113-116-1094	\$	101
2,245	17-17-113-116-1095	\$	101
2,246	17-17-113-116-1096	\$	101
2,247	17-17-113-116-1097	\$	101
2,248	17-17-113-116-1098	\$	101
2,249	17-17-113-116-1099	\$	101
2,250	17-17-113-116-1100	\$	101
2,251	17-17-113-116-1101	\$	101
2,252	17-17-113-116-1102	\$	101
2,253	17-17-113-116-1103	\$	101
2,254	17-17-113-116-1104	\$	101
2,255	17-17-113-116-1105	\$	101
2,256	17-17-113-116-1106	\$	101
2,257	17-17-113-116-1107	\$	101
2,258	17-17-113-116-1108	\$	101
2,259	17-17-113-116-1109	\$	101
2,260	17-17-113-116-1110	\$	101
2,261	17-17-113-116-1111	\$	101
	17-17-113-116-1112	<del>  \$</del>	101
2,262	17-17-113-116-1113	\$	101
2,263	17-17-113-116-1114	\$	101
2,264	17-17-113-116-1115	\$	101
2,265	17-17-113-116-1116	\$	101
2,266	17-17-113-116-1117	\$	101
2,267			
2,268	17-17-113-116-1118 17-17-113-116-1119	\$	101
2,269		\$	101
2,270	17-17-113-116-1120	4	101
2,271	17-17-113-116-1121	\$	101
2,272	17-17-113-116-1122	\$	101
2,273	17-17-113-116-1123	\$	101
2,274	17-17-113-116-1124	\$	101
2,275	17-17-113-116-1125	\$	101
2,276	17-17-113-116-1126	\$	101
2,277	17-17-113-116-1127	\$!	101
2,278	17-17-113-116-1128	\$	101
2,279	17-17-113-116-1129	\$	101

Central West Expansion RPA.

#### 2006 Equalized Assessed Values. (Page 54 of 104)

		Base Equalized	
No.	PIN		ed Value
2,380	17-17-113-116-1130	\$	101
2,381	17-17-113-116-1131	\$	101
2,382	17-17-113-116-1132	\$	101
2,383	17-17-113-116-1133	\$	101
2,384	17-17-113-116-1134	\$	101
2,385	17-17-113-116-1135	\$	101
2,386	17-17-113-116-1136	\$	101
2,287	17-17-113-116-1137	\$	101
2,388	17-17-113-116-1138	\$	101
2,389	17-17-113-116-1139	\$	101
2,290	17-17-113-116-1140	\$	101
2,391	17-17-113-116-1141	\$	101
2,392	17-17-113-116-1142	\$	101
2,393	17-17-113-116-1143	\$	101
2,394	17-17-113-116-1144	\$	101
2,395	17-17-113-116-1145	\$	101
2,296	17-17-113-116-1146	\$	101
2,397	17-17-113-116-1147	\$	101
2,398	17-17-113-116-1148	\$	101
2,399	17-17-113-116-1149	\$	101
2,300	17-17-113-116-1150	\$	101
2,301	17-17-113-116-1151	\$	101
2,302	17-17-113-116-1152	\$	101
2,303	17-17-113-116-1153	\$	101
2,304	17-17-113-116-1154	\$	101
2,305	17-17-113-116-1155	\$	101
2,306	17-17-113-116-1156	. \$	101
2,307	17-17-113-116-1157	\$	101
2,308	17-17-113-116-1158	\$	101
2,309	17-17-113-116-1159	\$	101
2,310	17-17-113-116-1160	\$	101
	17-17-113-116-1161		101
2,311	17-17-113-116-1162	\$	101
2,312	17-17-113-116-1163	\$	101
2,313	17-17-113-116-1164	\$	101
2,314	17-17-113-116-1165	\$	101
2,315	17-17-113-116-1166	- <del>  \$</del>	101
2,316	17-17-113-116-1167	-	
2,317			101
2,318	17-17-113-116-1168	\$	101
2,319	17-17-113-116-1169	-  \$	101
2,320	17-17-113-116-1170	\$	101
2,321	17-17-113-116-1171	\$	101
2,322	17-17-113-116-1172	. \$	101
2,323	17-17-113-116-1173	\$	101
2,324	17-17-113-116-1174	\$	101
2,325	17-17-113-116-1175	\$	153

Central West Expansion RPA.

2006 Equalized Assessed Values. (Page 55 of 104)

No.	PIN		Equalized sed Value
2,326	17-17-115-005-0000	\$	Seu value
2,327	17-17-115-015-0000	\$	<del></del>
2,328	17-17-115-018-0000	\$	
	<del></del>	\$	
2,329	<del></del>	\$	-
2,330	<del></del>	\$	_
2,331 2,332		\$	
2,333	17-17-115-032-0000	\$	<del>-</del>
2,334	17-17-115-034-0000	\$	
2,335		.\$	
2,336	17-17-115-036-0000	\$	
2,337	17-17-115-040-0000	\$	
2,338	17-17-115-041-0000	\$	
2,339	<del></del>	\$	
2,340	17-17-115-046-0000	\$	
2,341	17-17-115-049-0000	\$	
2,342	17-17-115-050-0000	\$	-
2,343	17-17-115-051-0000	\$	<del></del>
2,344	17-17-115-052-0000	\$	<u> </u>
2,345	17-17-115-053-0000	\$	-
2,346	17-17-115-054-0000	\$	_
2,347	17-17-115-055-0000	\$	-
2,348	17-17-115-056-0000	\$	
2,349	17-17-115-057-0000	\$	
<b>2,3</b> 50	17-17-115-058-0000	\$	-
2,351	17-17-115-059-0000	\$	-
2,352	17-17-115-060-0000	\$	_
2,353	17-17-115-061-0000	\$	
2,354	17-17-117-002-0000	\$	8,286
2,355	17-17-117-003-0000	\$	8,286
2,356	17-17-117-004-0000	\$	19,473
2,357	17-17-117-005-0000	\$	9,735
2,358	17-17-117-006-0000	\$	9,735
2,359	17-17-117-007-0000	\$	9,735
2,360	17-17-117-008-0000	\$	9,735
2,361	17-17-117-009-0000	\$	9,735
2,362	17-17-117-010-0000	\$	85,071
2,363	17-17-117-011-0000	\$	10,647
2,364	17-17-117-012-0000	\$	53,998
2,365	17-17-117-031-0000	\$	15,931
2,366	17-17-117-036-1169	\$	701
2,367	17-17-117-036-1170	\$	701
2,368	17-17-117-036-1171	\$	701
2,369	17-17-117-036-1172	\$	701
2,370	17-17-117-036-1173	\$	701
2,371	17-17-117-036-1174	\$	701

Central West Expansion RPA.

#### 2006 Equalized Assessed Values. (Page 56 of 104)

No,	PIN	Base Equalize Assessed Valu	
2,372	17-17-117-036-1175	\$	701
2 373	17-17-117-036-1176	\$	701
2,374	17-17-117-036-1177	\$	701
	17-17-117-036-1178	\$	701
2,375	17-17-117-036-1179	\$	701
2,376	17-17-117-036-1180	\$	701
2,377	17-17-117-036-1181	\$	701
2,378	17-17-117-036-1182	\$	701
2,379	17-17-117-036-1183	-   \$	701
2,380	17-17-117-036-1184	\$	701
2,381	17-17-117-036-1185	\$	701
2,382	17-17-117-036-1186	\$	701
2,383 2,384	17-17-117-036-1187	\$	701
	17-17-117-036-1188	\$	701
2,385 2,386	17-17-117-036-1189	-   \$	701
2,387	17-17-117-036-1190	\$	701
2,388	17-17-117-036-1191	\$	701
2,389	17-17-117-036-1192	\$	701
2,390	17-17-117-036-1193	\$	702
2,391	17-17-117-036-1194	\$	702
2,392	17-17-117-036-1195	\$	702
2,393	17-17-117-036-1196	\$	702
2,394	17-17-117-036-1197	\$	702
2,395	17-17-117-036-1198	\$ .	702
2,396	17-17-200-016-0000	\$	74,197
2,397	17-17-200-024-1001	\$	7,682
2,398	17-17-200-024-1002	\$	3,813
2,399	17-17-200-024-1003	\$	3,234
2,400	17-17-200-024-1004	\$	2,618
2,401	17-17-200-024-1005	\$	2,656
2,402	17-17-200-024-1006	\$	2,610
2,403	17-17-200-024-1007	\$	3,212
2,404	17-17-200-024-1008	\$	3,303
2,405	17-17-200-024-1009	\$	3,234
2,406	17-17-200-024-1010	\$	2,618
2,407	17-17-200-024-1011	\$	2,656
2,408	17-17-200-024-1012	\$	2,610
2,409	17-17-200-024-1013	\$	
2,410	17-17-200-024-1014	\$	3,303
2,411	17-17-200-024-1015	\$	3,234
2,412	17-17-200-024-1016	\$	2,618
2,413	17-17-200-024-1017	\$	2,656
2,414	17-17-200-024-1018	- <del>*</del> -	2,610
	17-17-200-024-1019	\$	3,212
2,415	17-17-200-024-1019	\$	3,303
2,416	17-17-200-024-1020	- <del>  \$</del>	2,831
2,417	17-17-200-024-1021		2,031

#### Central West Expansion RPA.

#### 2006 Equalized Assessed Values. (Page 57 of 104)

		١	
No.	PIN		Equalized ssed Value
2,418	17-17-200-024-1022	\$	2,656
2,419	17-17-200-024-1023	\$	2,831
2,420		\$	313
2,421	17-17-200-024-1025	\$	313
2,422	17-17-200-024-1026	\$	313
2,423		\$	313
2,424		\$	313
2,425		\$	313
2,426	17-17-200-024-1030	\$	313
2,427	17-17-200-024-1031	\$	313
2,428	17-17-200-024-1032	\$	313
2,429	17-17-200-024-1033	\$	313
2,430	17-17-200-024-1034	\$	313
2,431	17-17-200-024-1035	\$	313
2,432	17-17-200-024-1036	\$	313
2,433	17-17-200-024-1037	\$	313
2,434	17-17-200-024-1038	\$	313
2,435	17-17-200-024-1039	\$	313
2,436	17-17-200-024-1040	\$	313
2,437	17-17-200-024-1041	\$	313
2,438	17-17-200-024-1042	\$	313
2,439	17-17-200-024-1043	\$	313
2,440	17-17-200-024-1044	\$	313
2,441	17-17-200-024-1045	\$	313
2,442	17-17-200-024-1046	\$	313
2,443	17-17-200-024-1047	\$	313
<u> 2,444</u>	17-17-200-024-1048	. \$	320
2,445	17-17-201-001-0000	.   \$	33,525
2,446	17-17-201-003-0000	\$	51,457
2,447	17-17-201-007-0000	\$	95,737
2,448	17-17-201-010-0000	\$	132,996
2,449	17-17-201-012-0000	\$	7,424
2,450	17-17-201-013-0000	\$	6,715
2,451	17-17-201-014-0000	\$	6,714
2,452	17-17-201-015-0000	\$	6,714
2,453	17-17-201-016-0000	\$	6,714
2,454	17-17-201-017-0000	\$	6,714
2,455	17-17-201-018-0000	\$	6,714
2,456	17-17-201-019-0000	\$	6,714
2,457	17-17-201-020-0000	\$	6,715
2,458	17-17-201-021-0000	\$	6,717
2,459	17-17-201-022-0000	\$	6,716
2,460	17-17-201-023-0000	\$	6,716
2,461	17-17-201-024-0000	\$	6,716
2,462	17-17-201-025-0000	\$	6,716
2,463	17-17-201-026-0000	<b>S</b>	6,716

#### Central West Expansion RPA.

#### 2006 Equalized Assessed Values. (Page 58 of 104)

· · · · · · · · · · · · · · · · · · ·		Base	Equalized
No.	PIN		ssed Value
2,464	17-17-201-027-0000	\$	6,716
2,465	17-17-201-028-0000	\$	7,407
2,466	17-17-201-029-0000	\$	7,416
2,467	17-17-201-030-0000	\$	6,716
2,468	17-17-201-031-0000	\$	6,716
2,469	17-17-201-032-0000	\$	6,716
2,470	17-17-201-033-0000	\$	6,716
2,471	17-17-201-034-0000	\$	6,716
2,472	17-17-201-035-0000	\$	6,716
2,473	17-17-201-036-0000	\$	6,719
2,474	17-17-201-037-0000	\$	6,717
2,475	17-17-201-038-0000	\$	6,717
2,476	17-17-201-039-0000	\$	6,717
2,477	17-17-201-040-0000	\$	6,717
2,478	17-17-201-041-0000	\$	6,717
2,479	17-17-201-042-0000	\$	6,716
2,480	17-17-201-043-0000	\$	6,716
2,481	17-17-201-044-0000	\$	6,716
2,482	17-17-201-045-0000	\$	7,425
2,483	17-17-201-046-0000	\$	1,062
2,484	17-17-202-006-0000	\$	30,163
2,485	17-17-202-007-0000	\$	30,163
2,486	17-17-202-008-0000	\$	30,878
2,487	17-17-202-009-0000	\$	215,825
2,488	17-17-202-012-0000	\$	64,024
2,489	17-17-202-013-0000	\$	15,641
2,490	17-17-202-014-0000	\$	15,641
2,491	17-17-202-015-0000	\$	31,931
2,492	17-17-202-018-0000	\$	399,835
2,493	17-17-202-019-0000	\$	89,230
2,494	17-17-206-002-0000	\$	310,638
2,495	17-17-206-003-0000	\$	32,069
2,496	17-17-210-004-0000	\$	409,411
2,497	17-17-210-019-0000	\$	30,083
2,498	17-17-210-020-0000	\$	83,301
2,499	17-17-210-021-0000	\$	16,373
2,500	17-17-210-022-0000	\$	16,181
2,501	17-17-210-023-0000	\$	76,547
2,502	17-17-210-024-0000	\$ -	81,317
2,503	17-17-210-025-0000	\$	67,315
2,504	17-17-210-026-0000	\$	74,653
2,505	17-17-210-027-0000	\$	53,312
2,506	17-17-210-028-0000	\$	123,326
2,507	17-17-210-029-0000	\$	74,991
2,508	17-17-210-030-0000	\$	699,611
2.509	17-17-210-031-0000	\$	589,877

Central West Expansion RPA.

#### 2006 Equalized Assessed Values. (Page 59 of 104)

No.	DIN		Equalized sed Value
	PIN 17-17-210-032-0000	\$ S	179,846
2,510		\$	179,846
2,511	<del></del>	\$	35,855
2,512	<u></u>	\$	33,833
2,513	<del></del>	\$	<u></u>
2,514			<u>-</u> _
2,515		\$	<u>_</u>
2,516		\$	470 565
2,517	17-17-211-015-0000 17-17-211-016-0000	\$	479,565
2,518	17-17-211-010-0000		434,482
2,519	17-17-211-022-0000	\$	15,918 34,260
2,520	17-17-211-024-1001	\$	
2,521	<u> </u>		34,260
2,522	17-17-211-024-1003	\$	34,260
2,523	17-17-211-024-1004	\$	39,465
2,524	17-17-211-024-1005	\$	37,730 36,862
2,525	17-17-211-024-1007		36,862
2,526	17-17-211-024-1007	\$	37,730
2,527	17-17-211-024-1008	\$	39,465
2,528	17-17-211-024-1010	\$	34,260
2,529	17-17-211-024-1011	\$	34,260
2,530	17-17-211-024-1012	\$	34,261
2,531	17-17-211-027-1001	\$	4,732
2,532 2,533	17-17-211-027-1002	\$	4,232
2,534	17-17-211-027-1003	\$ .	4,232
2,535	17-17-211-027-1004	\$	4,232
2,536	17-17-211-027-1005	\$	4,232
2,537	17-17-211-027-1006	\$	4,232
2,538	17-17-211-027-1007	\$	3,968
2,539	17-17-211-027-1008	\$	4,364
2,540	17-17-211-027-1009	\$	3,858
2,541	17-17-211-027-1010	\$	3,858
2,542	17-17-211-027-1011	\$	3,858
2,543	17-17-211-027-1012	\$	3,858
2,544	17-17-211-027-1013	\$	4,743
2,545	17-17-211-027-1014	\$	4,364
	17-17-211-027-1015	\$	4,743
2,546 2,547	17-17-211-027-1016	\$	4,292
2,547	17-17-211-027-1017	1 5	4,292
	17-17-211-027-1017	\$	4,292
2,549	17-17-211-027-1019	\$	4,028
2,550	17-17-211-027-1019	1 5	3,358
2,551	17-17-211-027-1021	1 5	2,924
2,552	17-17-211-027-1021	\$	2,924
2,553	17-17-211-027-1022	\$	
2,554	17-17-211-027-1023	\$	3,144
2,555	11-11-211-021-1024	1 4	2,600

Central West Expansion RPA.

#### 2006 Equalized Assessed Values. (Page 60 of 104)

			Base Equalized	
No.	PIN	Assessed Value		
2,556	17-17-211-027-1025	\$	2,753	
2,557	17-17-211-027-1026	\$	2,753	
2,558	17-17-211-027-1027	\$	2,753	
2,559	17-17-211-027-1028	\$	2,753	
2,560	17-17-211-027-1029	\$	2,753	
2,561	17-17-211-027-1030	\$	2,792	
2,562	17-17-211-027-1031	\$	4,364	
2,563	17-17-211-027-1032	\$	3,858	
2,564	17-17-211-027-1033	\$	3,858	
2,565	17-17-211-027-1034	\$	3,858	
2,566	17-17-211-027-1035	\$	3,858	
2,567	17-17-211-027-1036	\$	3,858	
2,568	17-17-211-027-1037	\$	4,743	
2,569	17-17-211-027-1038	\$	4,364	
2,570	17-17-211-027-1039	\$	4,743	
2,571	17-17-211-027-1040	\$	4,292	
2,572	17-17-211-027-1041	\$	4,292	
2,573	17-17-211-027-1042	\$	4,292	
2,574	17-17-211-027-1043	\$	4,028	
2,575	17-17-211-027-1044	\$	3,358	
2,576	17-17-211-027-1045	\$	2,924	
2,577	17-17-211-027-1046	-\$	2,924	
2,578	17-17-211-027-1047	\$	3,990	
2,579	17-17-211-027-1048	\$	2,600	
2,580	17-17-211-027-1049	\$	2,753	
2,581	17-17-211-027-1050	\$	2,753	
2,582	17-17-211-027-1051	\$	2,753	
2,583	17-17-211-027-1052	\$	2,753	
2,584	17-17-211-027-1053	\$	2,753	
2,585	17-17-211-027-1054	\$	2,792	
2,586	17-17-211-027-1055	\$	4,364	
2,587	17-17-211-027-1056	\$	3,858	
2,588	17-17-211-027-1057	\$	3,858	
2,589	17-17-211-027-1058	\$	3,858	
2,590	17-17-211-027-1059	\$	3,858	
2,591	17-17-211-027-1060	\$	3,858	
2,592	17-17-211-027-1061	\$	4,743	
2,593	17-17-211-027-1062	\$	4,364	
2,594	17-17-211-027-1063	\$	4,743	
2,595	17-17-211-027-1064	\$	4,292	
2,596	17-17-211-027-1065	\$	4,292	
2,597	17-17-211-027-1066	\$	4,292	
	17-17-211-027-1067	\$	4,028	
2,598	17-17-211-027-1068	\$	3,358	
2,599	17-17-211-027-1069	\$	2,924	
2,600	17-17-211-027-1009	\$	2,924	
2,601	11-11-211-021-10/0	- P	2,724	

Central West Expansion RPA.

### 2006 Equalized Assessed Values. (Page 61 of 104)

		Base	Equalized
No,	PIN	Asses	sed Value
2,602	17-17-211-027-1071	\$	3,990
2,603	17-17-211-027-1072	\$	2,600
2,604	17-17-211-027-1073	\$	2,753
2,605	17-17-211-027-1074	\$	2,753
2,606	17-17-211-027-1075	\$	2,753
2,607	17-17-211-027-1076	\$	2,753
2,608	17-17-211-027-1077	\$	2,753
2,609	17-17-211-027-1078	\$	2,792
2,610	17-17-211-027-1079	\$	4,364
2,611	17-17-211-027-1080	\$	3,858
2,612	17-17-211-027-1081	\$	3,858
2,613	17-17-211-027-1082	\$	3,858
2,614	17-17-211-027-1083	\$	3,858
2,615	17-17-211-027-1084	\$	3,858
2,616	17-17-211-027-1085	\$	4,364
2,617	17-17-211-027-1086	. \$	4,743
2,618	17-17-211-027-1087	\$	4,292
2,619	17-17-211-027-1088	\$	4,292
2,620	17-17-211-027-1089	\$	4,292
2,621	17-17-211-027-1090	\$	4,028
2,622	17-17-211-027-1091	. \$	3,358
2,623	17-17-211-027-1092	\$	2,924
2,624	17-17-211-027-1093	\$	2,924
2,625	17-17-211-027-1094	\$	3,990
2,626	17-17-211-027-1095	\$	2,600
2,627	17-17-211-027-1096	\$	2,753
2,628	17-17-211-027-1097	\$	2,753
2,629	17-17-211-027-1098	\$	2,753
2,630	17-17-211-027-1099	\$	2,753
2,631	17-17-211-027-1100	\$	2,753
2,632	17-17-211-027-1101	\$	2,792
2,633	17-17-211-027-1102	\$	4,364
2,634	17-17-211-027-1103	\$	3,858
2,635	17-17-211-027-1104	\$	3,858
2,636	17-17-211-027-1105	\$	3,858
2,637	17-17-211-027-1106	\$	3,858
2,638	17-17-211-027-1107	\$	3,858
2,639	17-17-211-027-1108	\$	4,364
2,640	17-17-211-027-1109	\$	4,743
2,641	17-17-211-027-1110	\$	4,292
2,642	17-17-211-027-1111	\$	4,292
2,643	17-17-211-027-1112	\$	4,292
2,644	17-17-211-027-1113	\$	4,028
2,645	17-17-211-027-1114	\$	3,358
2,646	17-17-211-027-1115	\$	2,924
2,647	17-17-211-027-1116	\$	2,924
2,04/			2,727

Central West Expansion RPA.

### 2006 Equalized Assessed Values. (Page 62 of 104)

No	PIN	Base Equalized Assessed Value	
No,	17-17-211-027-1117	\$	3,990
2,648	17-17-211-027-1117	\$	2,600
2,649	17-17-211-027-1118	\$	2,753
2,650			
2,651	17-17-211-027-1120	\$	2,753
2,652	17-17-211-027-1121	\$	2,753
2,653	17-17-211-027-1122	\$	2,753
2,654	17-17-211-027-1123	\$	2,753
2,655	17-17-211-027-1124	\$	2,792
2,656	17-17-211-027-1125	\$	4,364
2,657	17-17-211-027-1126	\$	3,858
2,658	17-17-211-027-1127	\$	3,858
2,659	17-17-211-027-1128	\$	3,858
2,660	17-17-211-027-1129	\$	3,858
2,661	17-17-211-027-1130	\$	3,858
2,662	17-17-211-027-1131	\$	4,292
2,663	17-17-211-027-1132	\$	4,028
2,664	17-17-211-027-1133	\$	3,358
2,665	17-17-211-027-1134	\$	2,924
2,666	17-17-211-027-1135	\$	2,600
2,667	17-17-211-027-1136	\$	2,753
2,668	17-17-211-027-1137	\$	2,753
2,669	17-17-211-027-1138	\$	2,753
2,670	17-17-211-027-1139	\$	2,753
2,671	17-17-211-027-1140	\$	2,753
2,672	17-17-211-027-1141	\$	2,786
2,673	17-17-211-027-1142	\$	3,858
2,674	17-17-211-027-1143	-   \$	4,743
2,675	17-17-211-027-1144	\$	4,743
2,676	17-17-211-027-1145	\$	6,925
2,677	17-17-211-027-1146	\$	6,925
2,678	17-17-211-027-1147	\$	4,292
2,679	17-17-211-027-1148	- \$	4,292
2,680	17-17-211-027-1149	\$	2,924
2,681	17-17-211-027-1150	\$	3,981
2,682	17-17-212-007-0000	\$	41,688
2,683	17-17-212-008-0000	\$	20,578
2,684	17-17-212-009-0000	\$	149,293
2,685	17-17-212-010-0000	\$	708,696
2,686	17-17-212-011-0000	\$	1,245,375
2,687	17-17-212-012-0000	\$	41,869
2,688	17-17-212-013-0000	\$	38,133
2,689	17-17-212-014-0000	\$	60,318
2,690	17-17-212-016-1001	\$	2,700
2,691	17-17-212-016-1002	\$	3,462
	17-17-212-016-1002	\$	2,299
2,692	17-17-212-016-1003	\$	3,393
2,693	17-17-212-010-1004		3,333

Central West Expansion RPA.

#### 2006 Equalized Assessed Values. (Page 63 of 104)

No.	PIN		Equalized sed Value
2,694	17-17-212-016-1005	\$	3,532
2,695	17-17-212-016-1006	\$	2,299
2,696	17-17-212-016-1007	\$	3,532
2,697	17-17-212-016-1008	\$	3,670
2,698	17-17-212-016-1009	\$	2,299
	17-17-212-016-1010	\$	3,185
2,699	17-17-212-016-1011	\$	3,393
2,700 2,701	17-17-212-016-1012	+ *	2,299
	17-17-212-016-1013	\$	2,963
2,702	17-17-212-016-1014	\$	4,086
2,703	17-17-212-016-1015	\$	4,155
2,704	17-17-212-016-1016	\$	3,254
2,705	17-17-212-016-1017	\$	2,769
2,706	17-17-212-010-1017	\$	2,709
2,707	17-17-212-010-1018	\$	
2,708	17-17-212-016-1020	\$	2,666 2,451
2,709	17-17-212-016-1021	\$	
2,710	17-17-212-016-1021	\$	2,735 2,520
2,711	17-17-212-016-1022	\$	<del></del>
2,712	17-17-212-016-1023	-   <del>\$</del>   -	3,559
2,713			2,811
2,714	17-17-212-016-1025	\$	3,975
2,715	17-17-212-016-1026	\$	2,733
2,716	17-17-212-016-1027	\$	3,462
2,717	17-17-212-016-1028	\$	2,340
2,718	17-17-212-016-1029	\$	3,393
2,719	17-17-212-016-1030	\$	3,532
2,720	17-17-212-010-1051	\$	2,340
2,721	17-17-212-016-1032	\$	3,532
2,722	17-17-212-016-1033	\$	3,740
2,723	17-17-212-016-1034	\$	2,340
2,724	17-17-212-016-1035	\$	3,254
2,725	17-17-212-016-1036	\$	3,393
2,726	17-17-212-016-1037	\$	2,340
2,727	17-17-212-016-1038	\$	2,963
2,728	17-17-212-016-1039	\$	4,169
2,729	17-17-212-016-1040	\$	4,031
2,730	17-17-212-016-1041	\$ .	3,185
2,731	17-17-212-016-1042	\$	2,825
2,732	17-17-212-016-1043	\$	2,576
2,733	17-17-212-016-1044	\$	2,735
2,734	17-17-212-016-1045	\$	2,506
2,735	17-17-212-016-1046	. \$	2,735
2,736	17-17-212-016-1047	\$	2,506
2,737	17-17-212-016-1048	\$	3,559
2,738	17-17-212-016-1049	\$	2,811
2,739	17-17-212-016-1050	\$	3,975
2,137	17-212 010-1030	<u></u>	3,313

Central West Expansion RPA.

#### 2006 Equalized Assessed Values. (Page 64 of 104)

	]	Base	Equalized
No.	PIN		sed Value
2,740	17-17-212-016-1051	\$	2,811
2,741	17-17-212-016-1052	\$	3,532
2,742	17-17-212-016-1053	\$	2,382
2,743	17-17-212-016-1054	\$	3,462
2,744	17-17-212-016-1055	\$	3,601
2,745	17-17-212-016-1056	\$	2,382
2,746	17-17-212-016-1057	\$	3,601
2,747	17-17-212-016-1058	\$	3,809
2,748	17-17-212-016-1059	\$	2,382
2,749	17-17-212-016-1060	\$	3,324
2,750	17-17-212-016-1061	\$	3,462
2,751	17-17-212-016-1062	\$	2,382
2,752	17-17-212-016-1063	\$	3,019
2,753	17-17-212-016-1064	\$	4,252
2,754	17-17-212-016-1065	\$	4,113
2,755	17-17-212-016-1066	\$	3,254
2,756	17-17-212-016-1067	\$	2,881
2,757	17-17-212-016-1068	\$	2,631
2,758	17-17-212-016-1069	\$	2,804
2,759	17-17-212-016-1070	\$	2,562
2,760	17-17-212-016-1071	\$	2,804
2,761	17-17-212-016-1072	\$	2,562
2,762	17-17-212-016-1073	\$	3,642
2,763	17-17-212-016-1074	\$	3,081
2,764	17-17-212-016-1075	\$	4,058
2,765	17-17-212-016-1076	\$	2,867
2,766	17-17-212-016-1077	\$	3,601
2,767	17-17-212-016-1078	\$	2,423
2,768	17-17-212-016-1079	\$	3,532
2,769	17-17-212-016-1080	\$	3,670
2,770	17-17-212-016-1081	\$	2,423
2,771	17-17-212-016-1082	\$	3,670
2,772	17-17-212-016-1083	\$	3,878
2,773	17-17-212-016-1084	\$	2,423
2,774	17-17-212-016-1085	\$	3,393
2,775	17-17-212-016-1086	\$	3,532
2,776	17-17-212-016-1087	\$	2,423
2,777	17-17-212-016-1088	\$	3,075
2,778	17-17-212-016-1089	\$	4,335
	17-17-212-016-1090	\$	4,197
2,780	17-17-212-016-1091	\$	3,324
	17-17-212-016-1092	\$	2,936
2,781	17-17-212-016-1092	\$	2,769
2,782	17-17-212-016-1093		2,769
2,783	17-17-212-016-1094	\$	
2,784		\$ .	2,673
2,785	17-17-212-016-1096	\$	2,881

#### Central West Expansion RPA.

#### 2006 Equalized Assessed Values. (Page 65 of 104)

	PIN		Equalized
No,		Asses	sed Value
2,786	17-17-212-016-1097	\$	2,673
2,787	17-17-212-016-1098	\$	3,809
2,788	17-17-212-016-1099	\$	3,019
2,789	17-17-212-016-1100	\$	4,225
2,790	17-17-212-016-1101	\$	2,922
2,791	17-17-212-016-1102	\$	3,670
2,792	17-17-212-016-1103	\$	2,464
2,793	17-17-212-016-1104	\$	3,601
2,794	17-17-212-016-1105	\$	3,740
2,795	17-17-212-016-1106	\$	2,464
2,796	17-17-212-016-1107	\$	3,740
2,797	17-17-212-016-1108	\$	3,948
2,798	17-17-212-016-1109	\$	2,464
2,799	17-17-212-016-1110	\$	3,462
2,800	17-17-212-016-1111	\$	3,601
2,801	17-17-212-016-1112	\$	2,464
2,802	17-17-212-016-1113	\$	3,130
2,803	17-17-212-016-1114	\$	4,418
2,804	17-17-212-016-1115	\$	4,280
2,805	17-17-212-016-1116	\$	3,393
2,806	17-17-212-016-1117	\$	2,991
2,807	17-17-212-016-1118	\$	2,853
2,808	17-17-212-016-1119	\$.	3,046
2,809	17-17-212-016-1120	\$	2,755
2,810	17-17-212-016-1121	\$	3,046
2,811	17-17-212-016-1122	\$	2,755
2,812	17-17-212-016-1123	\$	3,934
2,813	17-17-212-016-1124	\$	3,116
2,814	17-17-212-016-1125	\$	4,349
2,815	17-17-212-016-1126	\$	2,977
2,816	17-17-212-016-1127	\$	3,740
2,817	17-17-212-016-1128	\$	2,506
2,818	17-17-212-016-1129	\$	3,670
2,819	17-17-212-016-1130	\$	3,809
2,820	17-17-212-016-1131	\$	2,506
2,821	17-17-212-016-1132	- <del>  \$</del>	3,809
	17-17-212-016-1133	\$	4,017
2,822	17-17-212-016-1134	\$	2,306
2,823	17-17-212-016-1135	- <del>  \$</del>	
2,824	17-17-212-016-1136	\$	3,532 3,670
2,825	17-17-212-016-1137		
2,826		\$	2,506
2,827	17-17-212-016-1138	\$	3,185
2,828	17-17-212-016-1139	\$	4,501
2,829	17-17-212-016-1140	\$	4,363
2,830	17-17-212-016-1141	\$	3,462
2,831	17-17-212-016-1142	<b>\$</b>	. 3,046

Central West Expansion RPA.

#### 2006 Equalized Assessed Values. (Page 66 of 104)

		Base Equalized	
No,	PIN		sed Value
2,832	17-17-212-016-1143	\$	2,908
2,833	17-17-212-016-1144	\$	3,116
2,834	17-17-212-016-1145	\$	2,811
2,835	17-17-212-016-1146	\$	3,116
2,836	17-17-212-016-1147	\$	2,811
2,837	17-17-212-016-1148	\$	4,017
2,838	17-17-212-016-1149	\$	3,185
2,839	17-17-212-016-1150	\$	4,432
2,840	17-17-212-016-1151	\$	4,641
2,841	17-17-212-016-1152	\$	4,503
2,842	17-17-212-016-1153	\$	4,503
2,843	17-17-212-016-1154	\$	4,018
2,844	17-17-212-016-1155	\$ /	3,810
2,845	17-17-212-016-1156	\$	9,685
2,846	17-17-212-016-1157	\$	4,503
2,847	17-17-212-016-1158	\$	5,196
2,848	17-17-212-016-1159	\$	5,889
2,849	17-17-212-016-1160	\$	4,710
2,850	17-17-212-016-1161	\$	4,849
2,851	17-17-212-016-1162	\$	5,528
2,852	17-17-212-016-1163	\$	5,528
2,853	17-17-212-016-1164	\$	5,528
2,854	17-17-212-016-1165	\$	4,710
2,855	17-17-212-016-1166	\$	5,528
2,856	17-17-212-016-1167	\$	11,319
2,857	17-17-212-016-1168	. \$	346
2,858	17-17-212-016-1169	\$	346
2,859	17-17-212-016-1170	\$	346
2,860	17-17-212-016-1171	\$	346
2,861	17-17-212-016-1172	\$	346
2,862	17-17-212-016-1173	\$	346
2,863	17-17-212-016-1174	\$	346
2,864	17-17-212-016-1175	\$	346
2,865	17-17-212-016-1176	\$	346
2,866	17-17-212-016-1177	\$	346
2,867	17-17-212-016-1178	\$	346
2,868	17-17-212-016-1179	\$	346
2,869	17-17-212-016-1180	\$	346
2,870	17-17-212-016-1181	\$	346
2,871	17-17-212-016-1182	\$	346
2,872	17-17-212-016-1183	\$	519
	17-17-212-016-1184	\$	346
2,873	17-17-212-016-1185	\$	346
2,874	17-17-212-016-1185	\$	346
2,875	17-17-212-016-1187	\$	346
2,876			. 346
2,877	17-17-212-016-1188	\$	346

Central West Expansion RPA.

#### 2006 Equalized Assessed Values. (Page 67 of 104)

	İ	Base Equalized	
No.	PIN	Assess	ed Value
2,878	17-17-212-016-1189	. \$	346
2,879	17-17-212-016-1190	\$	346
2,880	17-17-212-016-1191	\$	346
2,881	17-17-212-016-1192	\$	346
2,882	17-17-212-016-1193	\$	346
2,883	17-17-212-016-1194	\$	346
2,884	17-17-212-016-1195	\$	346
2,885	17-17-212-016-1196	\$	346
2,886	17-17-212-016-1197	\$	346
2,887	17-17-212-016-1198	\$	346
2,888	17-17-212-016-1199	\$	346
2,889	17-17-212-016-1200	\$	346
2,890	17-17-212-016-1201	\$	346
2,891	17-17-212-016-1202	\$	346
2,892	17-17-212-016-1203	\$	346
2,893	17-17-212-016-1204	\$	346
2,894	17-17-212-016-1205	\$	346
2,895	17-17-212-016-1206	\$	346
2,896	17-17-212-016-1207	\$	346
2,897	17-17-212-016-1208	\$	346
2,898	17-17-212-016-1209	\$	346
2,899	17-17-212-016-1210	\$	346
2,900	17-17-212-016-1211	\$	346
2,901	17-17-212-016-1212	\$	346
2,902	17-17-212-016-1213	\$	346
2,903	17-17-212-016-1214	\$	346
2,904	17-17-212-016-1215	\$ '	346
2,905	17-17-212-016-1216	\$	346
2,906	17-17-212-016-1217	\$ .	519
2,907	17-17-212-016-1218	\$	346
2,908	17-17-212-016-1219	\$	346
2,909	17-17-212-016-1220 /	\$	346
2,910	17-17-212-016-1221	\$	346
2,911	17-17-212-016-1222	\$	346
2,912	17-17-212-016-1223	\$	346
2,913	17-17-212-016-1224	\$	346
2,914	17-17-212-016-1225	\$	346
2,915	17-17-212-016-1226	\$	346
2,916	17-17-212-016-1227	\$	346
2,917	17-17-212-016-1228	\$	346
2,918	17-17-212-016-1229	\$	346
2,919	17-17-212-016-1230	\$	346
2,920	17-17-212-016-1231	\$	346
2,921	17-17-212-016-1232	\$	346
2,822	17-17-212-016-1233	\$	346
	<del></del>	-\$	346
2,923	17-17-212-016-1234	\$	346

Central West Expansion RPA.

### 2006 Equalized Assessed Values. (Page 68 of 104)

No.	No. PIN		Equalized sed Value
2,924	17-17-212-016-1235	\$	346
2,925	17-17-212-016-1236	\$	346
2,926	17-17-212-016-1237	\$	346
2,927	17-17-212-016-1238	\$	346
2,928	17-17-212-016-1239	\$	346
2,929		\$	346
2,930		\$	346
2,931	17-17-212-016-1242	\$	346
2,932	17-17-212-016-1243	\$	346
2,933	17-17-212-016-1244	\$	346
2,934	17-17-212-016-1245	\$	346
2,935	17-17-212-016-1246	\$.	346
2,936	17-17-212-016-1247	\$	346
2,937	17-17-212-016-1248	\$	346
2,938	17-17-212-016-1249	\$	346
2,939	17-17-212-016-1250	\$	346
2,940	17-17-212-016-1251	\$	346
2,941	17-17-212-016-1252	\$	. 519
2,942	17-17-212-016-1253	\$	346
2,943	17-17-212-016-1254	\$	346
2,944	17-17-212-016-1255	\$	346
2,945	17-17-212-016-1256	. \$	346
2,946	17-17-212-016-1257	\$	346
2,947	17-17-212-016-1258	\$	346
2,948	17-17-212-016-1259	\$	346
2,949	17-17-212-016-1260	\$	346
2,950	17-17-212-016-1261	\$	346
2,951	17-17-212-016-1262	\$	346
2,952	17-17-212-016-1263	\$	346_
2,953	17-17-212-016-1264	\$	346
2,954	17-17-212-016-1265	\$	346
2,955	17-17-212-016-1266	\$	346
2,956	17-17-212-016-1267	. \$	346
2,957	17-17-212-016-1268	\$	346
2,958	17-17-212-016-126 <del>9</del>	\$	346
2,959	17-17-212-016-1270	\$	346
2,960	17-17-212-016-1271	\$	/ 346
2,961	17-17-212-016-1272	\$	346
2,962	17-17-212-016-1273	\$	346
2,963	17-17-212-016-1274	\$	346
2,964	17-17-212-016-1275	\$	346
2,965		\$	346
2,966	17-17-212-016-1277	\$	346
2,967	17-17-212-016-1278	\$	346
2,968	17-17-212-016-1279	\$	346
2,969	17-17-212-016-1280	\$	346

#### Central West Expansion RPA.

### 2006 Equalized Assessed Values. (Page 69 of 104)

, , ,	no.		ualized
No.	PIN		d Value
2,970	17-17-212-016-1281	\$	346
.2,971	17-17-212-016-1282	\$	346
2,972	17-17-212-016-1283	\$	346
2 <b>,9</b> 73	17-17-212-016-1284	\$	346
2,974	17-17-212-016-1285	\$	346
2,975	17-17-212-016-1286	\$	346
2,976	17-17-212-016-1287	\$	346
2,977	17-17-212-016-1288	\$	346
2,978	17-17-212-016-1289	\$	346
2,979	17-17-212-016-1290	\$	346
2,980	17-17-212-016-1291	\$	346
2,981	17-17-212-016-1292	\$	346
2,982	17-17-212-016-1293	\$	346
2,983	17-17-212-016-1294	\$	346
2,984	17-17-212-016-1295	\$	346
2,985	17-17-212-016-1296	\$	346
2,986	17-17-212-016-1297	\$	346
2,987	17-17-212-016-1298	\$	346
2,988	17-17-212-016-1299	\$	346
2,989	17-17-212-016-1300	\$	346
2 <b>,99</b> 0	17-17-212-016-1301	\$	346
2,991	17-17-212-016-1302	\$	346
2,992	17-17-212-016-1303	\$	346
2,993	17-17-212-016-1304	\$	346
2,994	17-17-212-016-1305	\$	346
2 <b>,99</b> 5	17-17-212-016-1306	\$	346
2,996	17-17-212-016-1307	\$	346
2,997	17-17-212-016-1308	\$	346
2,998	17-17-212-016-1309	\$	346
2,999	17-17-212-016-1310	\$	346
3,000	17-17-212-016-1311	\$	346
3,001	17-17-212-016-1312	\$	346
3,002	17-17-212-016-1313	\$	346
3,003	17-17-212-016-1314	\$	346
3,004	17-17-212-016-1315	\$	346
3,005	17-17-212-016-1316	\$	346
3,006	17-17-212-016-1317	\$	346
3,007	17-17-212-016-1318	\$	346
3,008	17-17-212-016-1319	\$	346
3,009	17-17-212-016-1320	\$	346
3,010	17-17-212-016-1321	\$	346
3,010	17-17-212-016-1322	\$	346
3,012	17-17-212-016-1323	\$	519
	17-17-212-016-1324	\$	346
3,013	17-17-212-016-1325	\$	346
3,014	17-17-212-016-1326	1 3	346
3,015	17-17-212-010-1320	1.*	340

Central West Expansion RPA.

#### 2006 Equalized Assessed Values. (Page 70 of 104)

	4.	Bas	e Equalized
No.	PIN	Ass	essed Value
3,016	17-17-212-016-1327	\$	346
3,017	17-17-212-016-1328	\$	346
3,018	17-17-212-016-1329	\$	346
3,019	17-17-212-016-1330	\$	346
3,020	17-17-212-016-1331	\$	346
3,021	17-17-212-016-1332	\$	346
3,022	17-17-212-016-1333	\$	346
3,023	17-17-212-016-1334	\$	346
3,024	17-17-212-016-1335	\$	346
3,025	17-17-212-016-1336	\$	346
3,026	17-17-212-016-1337	\$	346
3,027	17-17-212-016-1338	\$	346
3,028	17-17-212-016-1339	\$	3460
3,029	17-17-212-016-1340	\$	346
3,030	17-17-212-016-1341	\$	346
3,031	17-17-212-016-1342	\$	346
3,032	17-17-212-016-1343	\$	346
3,033	17-17-212-016-1344	\$	346
3,034	17-17-212-016-1345	\$	346
3,035	17-17-212-016-1346	\$	346
3,036	17-17-212-016-1347	\$	346
3,037	17-17-212-016-1348	\$	346
3,038	17-17-212-016-1349	\$	346
3,039	17-17-212-016-1350	\$	346
3,040	17-17-212-016-1351	\$	346
3,041	17-17-212-016-1352	\$	346
3,042	17-17-212-016-1353	\$	346
3,043	17-17-212-016-1354	\$	346
3,044	17-17-212-016-1355	\$	346
3,045	17-17-212-016-1356	\$	346
3,046	17-17-212-016-1357	\$	346
3,047	17-17-212-016-1358	\$	346
3,048	17-17-212-016-1359	\$	346
3,049	17-17-212-016-1360	\$	346
3,050	17-17-212-016-1361	\$	346
3,051	17-17-212-016-1362	\$	346
3,052	17-17-212-016-1363	\$	346
3,053	17-17-212-016-1364	\$	. 346
3,054	17-17-212-016-1365	\$	346
3,055	17-17-212-016-1366	\$	372
3,056	17-17-213-005-0000	\$	-
3,057	17-17-213-006-0000	\$	-
3,058	17-17-213-007-0000	\$	- (
3,059	17-17-213-012-0000	\$	
3,060	17-17-213-013-0000	\$	1,139,344
3,061	17-17-216-001-0000	\$	13,260
2,001	<u> </u>	_ <del></del> _	,

Central West Expansion RPA.

### 2006 Equalized Assessed Values. (Page 71 of 104)

			Equalized
No.	PIN		ssed Value
3,062	17-17-216-002-0000	\$	12,521
3,063	17-17-216-003-0000	- \$	13,326
3,064	17-17-216-004-0000	\$	12,855
3,065	17-17-216-005-0000	\$	20,240
3,066		\$	93,533
3,067	17-17-216-007-0000	\$	13,084
3,068	17-17-216-008-0000	. \$	12,517
3,069		\$	12,489
3,070		\$	28,204
3,071	17-17-216-011-0000	\$	33,440
3,072	17-17-216-012-0000	\$	20,203
3,073	17-17-216-013-0000	\$	6,094
3,074	17-17-216-014-0000	\$	73,827
3,075	17-17-216-015-0000	\$	119,949
3,076	17-17-216-016-0000	\$	26,250
3,077	17-17-216-017-0000	\$	
3,078	17-17-216-018-0000	\$	_
3,079	17-17-216-019-0000	\$	
3,080	17-17-216-020-0000	\$	
3,081	17-17-216-021-0000	\$	<u> </u>
3,082	17-17-216-022-0000	\$	
3,083	17-17-216-023-0000	\$	-
3,084	17-17-216-025-0000	\$	4
3,085	17-17-216-026-0000	\$	_
3,086	17-17-216-027-0000	\$	98,924
3,087	17-17-216-028-0000	\$	140,907
3,088	17-17-216-044-0000	\$	19,835
3,089	17-17-216-045-0000	\$	160,587
3,090	17-17-216-047-0000	\$	-
3,091	17-17-216-048-0000	\$	260,396
3,092	17-17-217-007-0000	\$	114,770
3,093	17-17-217-008-0000	\$	274,663
3,094	17-17-217-009-0000	\$	257,263
3,095	17-17-217-010-0000	\$	46,689
3,096	17-17-217-011-0000	\$	1,360
3,097	17-17-217-012-0000	\$	996,142
3,098	17-17-217-013-0000	\$	402,959
3,099	17-17-217-014-0000	\$	126,752
3,100	17-17-217-015-0000	\$	93,914
3,101	17-17-218-001-0000	\$	
3,102	17-17-218-002-0000	\$	
3,103	17-17-218-003-0000	\$	
	17-17-218-006-0000	\$	44,762
3,104	17-17-218-007-0000		
3,105		\$	44,762
3,106	17-17-218-008-0000	\$	94,039
3,107	17-17-218-009-0000	\$	143,204

#### Central West Expansion RPA.

#### 2006 Equalized Assessed Values. (Page 72 of 104)

No	DEN	Base Equalized Assessed Value	
No.	PIN		
3,108	17-17-218-013-0000	\$	175,863
3,109	17-17-218-015-0000	\$ .	16,709
3,110		\$	39,049
3,111	17-17-218-017-0000	\$	102,357
3,112	17-17-218-018-0000	\$	677,070
3,113	17-17-218-020-1001	\$	76,728
3,114	17-17-218-020-1002	\$	76,728
3,115	17-17-218-020-1003	\$	179,035
3,116	17-17-218-020-1004	\$	42,626
3,117	17-17-218-020-1005	\$	44,420
3,118	17-17-218-020-1006	\$	22,209
3,119	17-17-218-020-1007	\$.	44,420
3,120	17-17-218-020-1008	\$	29,614
3,121	17-17-218-020-1009	\$	51,823
3,122	17-17-218-020-1010	\$	22,209
3,123	17-17-218-020-1011	. \$	44,420
3,124	17-17-218-020-1012	\$	88,842
3,125	17-17-218-020-1013	\$	22,209
3,126	17-17-218-020-1014	\$	44,420
3,127	17-17-223-001-0000	\$	241,409
3,128	17-17-223-002-0000	\$	234,350
3,129	17-17-223-003-0000	\$	116,357
3,130	17-17-223-004-0000	\$	26,307
3,131	17-17-223-010-0000	\$	27,521
3,132	17-17-223-011-0000	\$	421,880
3,133	17-17-223-012-0000	\$	585,153
3,134	17-17-223-013-0000	\$	101,908
3,135	17-17-223-014-0000	\$	9,125
3,136	17-17-223-015-0000	\$	13,568
3,137	17-17-223-016-0000	\$	37,928
3,138	17-17-223-017-0000	\$	66,337
3,139	17-17-223-018-0000	\$	162,086
3,140	17-17-223-019-0000	\$	19,314
3,141	17-17-223-020-0000	\$	19,314
3,142	17-17-223-021-0000	\$	19,314
3,143	17-17-223-022-0000	\$	19,314
3,144	17-17-223-023-0000	\$	38,632
3,145	17-17-223-024-0000	\$	38,920
3,146	17-17-223-025-0000	\$	95,595
3,147	17-17-223-026-0000	\$	612,927
3,148	17-17-223-027-0000	\$	212,172
3,149	17-17-224-001-0000	\$	140,346
3,150	17-17-224-002-0000	\$	75,459
3,151	17-17-224-003-0000	\$	24,264
3,152	17-17-224-004-0000	\$	24,264
3,153	17-17-224-005-0000	\$	15,769
3,133			10,709

Central West Expansion RPA.

#### 2006 Equalized Assessed Values. (Page 73 of 104)

Na	DIN		Equalized
No.	PIN 17-17-224-006-0000		ssed Value
3,154		\$	15,813
3,155	17-17-224-007-0000	\$	12,633
3,156	17-17-224-008-0000	\$	445,225
3,157	17-17-224-009-0000	\$	524,687
3,158	17-17-224-010-0000	\$	16,027
3,159		\$	15,732
3,160	17-17-224-012-0000	\$	15,732
3,161	17-17-224-013-0000	\$	15,732
3,162	17-17-224-014-0000	\$	16,027
3,163	17-17-224-015-0000	\$	150,633
3,164	17-17-224-017-0000	\$	72,214
• 3,165	17-17-224-020-0000	\$	85,252
3,166	17-17-224-021-0000	\$	392,380
3,167	17-17-224-025-0000	\$	211,459
3,168	17-17-224-026-0000	\$	59,836
3,169	17-17-224-027-0000	\$	21,533
3,170	17-17-224-028-0000	\$	21,533
3,171	17-17-224-029-0000	\$	133,445
3,172	17-17-224-030-0000	\$	108,814
3,173	17-17-224-031-0000	\$	188,461
3,174	17-17-224-032-0000	. \$	228,345
3,175	17-17-224-033-1001	\$	27,763
3,176	17-17-224-033-1002	\$	27,763
3,177	17-17-224-033-1003	\$	31,059
3,178	17-17-224-033-1004	\$	41,710
3,179	17-17-224-033-1005	\$	35,320
3,180	17-17-224-033-1006	\$	39,720
3,181	17-17-224-033-1007	<b>/\$</b>	34,625
3,182	17-17-224-033-1008	\$	21,779
3,183	17-17-224-033-1009	\$	18,991
3,184	17-17-224-033-1010	\$	20,087
3,185	17-17-224-033-1011	\$	27,375
3,186	17-17-224-033-1012	\$	37,331
3,187	17-17-224-033-1013	\$	24,070
3,188	17-17-224-033-1014	\$	51,666
3,189	17-17-224-033-1015	\$	57,224
3,190	17-17-224-033-1016	\$	60,329
3,191	17-17-224-033-1017	\$	55,630
3,192	17-17-224-033-1018	\$	58,535
3,193	17-17-224-033-1019	\$	45,992
3,194	17-17-224-033-1020	\$	42,209
3,195	17-17-224-033-1021	\$	46,292
	17-17-224-033-1022	\$	46,887
3,197	17-17-224-033-1023	\$	57,543
	17-17-224-033-1024	\$	49,179
3,198	17-17-225-001-0000	\$	65,048
3,199	17-17-223-001-000		03,040

Central West Expansion RPA.

### 2006 Equalized Assessed Values. (Page 74 of 104)

		Base	Equalized
No.	PIN		ssed Value
3,200	17-17-225-002-0000	\$	60,632
3,201	17-17-225-003-0000	\$	256,393
3,202	17-17-225-006-0000	\$	129,320
3,203		\$	387,926
3,204	17-17-226-002-0000	\$	11,989
3,205	17-17-226-007-0000	\$	55,367
3,206	17-17-226-017-1001	\$	2,707
3,207	17-17-226-017-1002	\$	2,322
3,208	17-17-226-017-1003	\$	2,325
3,209	17-17-226-017-1004	. \$	1,889
3,210	17-17-226-017-1005	\$	2,756
3,211	17-17-226-017-1006	\$	2,750
3,212	17-17-226-017-1007 .	\$	1,977
3,213	17-17-226-017-1008	\$	2,380
3,214	17-17-226-017-1009	\$	1,879
3,215	17-17-226-017-1010	\$	2,731
3,216	17-17-226-017-1011	\$	3,126
3,217	17-17-226-017-1012	\$	2,081
3,218	17-17-226-017-1013	\$	2,410
3,219	17-17-226-017-1014	\$	2,110
3,220	17-17-226-017-1015	. \$	3,026
3,221	17-17-226-017-1016	\$	3,042
3,222	17-17-226-017-1017	\$	1,850
3,223	17-17-226-017-1018	\$	2,363
3,224	17-17-226-017-1019	\$	1,138
3,225	17-17-226-017-1020	\$	2,627
3,226	17-17-226-017-1021	\$	3,193
3,227	17-17-226-017-1022	\$	2,128
3,228	17-17-226-017-1023	\$	2,461
3,229	17-17-226-017-1024	\$	2,157
3,230	17-17-226-017-1025	\$	3,154
3,231	17-17-226-017-1026	\$	3,169
3,232	17-17-226-017-1027	\$	1,889
3,233	17-17-226-017-1028	\$	2,414
3,234	17-17-226-017-1029	\$	1,830
3,235	17-17-226-017-1030	\$	2,682
3,236	17-17-226-017-1031	\$	3,261
3,237	17-17-226-017-1032	\$	2,171
	17-17-226-017-1033	\$	2,517
3,238		\$	2,206
3,239	17-17-226-017-1035	\$	3,259
3,240	17-17-226-017-1035	\$	
3,241		\$	3,275
3,242	17-17-226-017-1037	\$	1,975
3,243	17-17-226-017-1038		2,579
3,244	17-17-226-017-1039	\$	1,911
3,245	17-17-226-017-1040	\$	2,832

Central West Expansion RPA.

### 2006 Equalized Assessed Values. (Page 75 of 104)

			Equalized
No.	PIN		sed Value
3,246	17-17-226-017-1041	\$	3,330
3,247	17-17-226-017-1042	\$	2,220
3,248	17-17-226-017-1043	\$	2,568
3,249	17-17-226-017-1044	\$	2,249
3,250	17-17-226-017-1045	\$	3,457
3,251	17-17-226-017-1046	\$	2,526
3,252	17-17-226-017-1047	\$	2,098
3,253	17-17-226-017-1048	\$	2,678
3,254	17-17-226-017-1049	\$	2,032
3,255	17-17-226-017-1050	\$	3,003
3,256	17-17-226-017-1051	\$ .	3,398
3,257	17-17-226-017-1052	\$	2,265
3,258	17-17-226-017-1053	\$	2,623
3,259	17-17-226-017-1054	\$	2,298
3,260	17-17-226-017-1055	\$	3,655
3,261	17-17-226-017-1056	\$	3,676
3,262	17-17-226-017-1057	\$	2,220
3,263	17-17-226-017-1058	\$	2,838
3,264	17-17-226-017-1059	\$	2,151
3,265	17-17-226-017-1060	\$	3,223
3,266	17-17-226-017-1061	\$	3,465
3,267	17-17-226-017-1062	\$	2,312
3,268	17-17-226-017-1063	\$	2,678
3,269	17-17-226-017-1064	\$	2,326
3,270	17-17-226-017-1065	\$	. 3,856
3,271	17-17-226-017-1066	\$	3,874
3,272	17-17-226-017-1067	\$	1,278
3,273	17-17-226-017-1068	\$	2,997
3,274	17-17-226-017-1069	\$	2,273
3,275	17-17-226-017-1070	\$	3,349
3,276	17-17-226-017-1071	\$	4,035
3,277	17-17-226-017-1072	\$	243
3,278	17-17-226-017-1073	\$	243
3,279	17-17-226-017-1074	\$	243
3,280	17-17-226-017-1075	\$	243
3,281	17-17-226-017-1076	s	243
3,282	17-17-226-017-1077	\$	243
3,283	17-17-226-017-1078	s	243
3,284	17-17-226-017-1079	\$	243
3,285	17-17-226-017-1080	\$	243
3,286	17-17-226-017-1081	\$	243
3,287	17-17-226-017-1082	\$	243
	17-17-226-017-1083	\$	243
3,288	17-17-226-017-1084	\$	243
3,289	17-17-226-017-1085	\$	243
3,290	17-17-226-017-1085	\$	243
3,291	17-17-220-017-1000		243

Central West Expansion RPA.

#### 2006 Equalized Assessed Values. (Page 76 of 104)

		Base E	qualized
No.	PIN	Assess	ed Value
3,292	17-17-226-017-1087	\$	243
3,293	17-17-226-017-1088	\$	243
3,294	17-17-226-017-1089	\$	243
3,295	17-17-226-017-1090	\$	243
3,296	17-17-226-017-1091	\$	243
3,297	17-17-226-017-1092	\$	243
3,298	17-17-226-017-1093	\$	243
3,299	17-17-226-017-1094	\$	243
3,300	17-17-226-017-1095	\$	243
3,301	17-17-226-017-1096	\$	243
3,302	17-17-226-017-1097	\$	243
3,303	17-17-226-017-1098	\$	243
3,304	17-17-226-017-1099	\$	243
3,305	17-17-226-017-1100	\$	243
3,306	17-17-226-011-1101	\$	243
3,307	17-17-226-017-1102	\$	243
3,308	17-17-226-017-1103	\$	243
3,309	17-17-226-017-1104	\$	243
3,310	17-17-226-017-1105	\$	243
3,311	17-17-226-017-1106	\$	243
3,312	17-17-226-017-1107	\$	243
3,313	17-17-226-017-1108	\$	243
3,314	17-17-226-017-1109	\$	243
3,315	17-17-226-017-1110	\$	243
3,316	17-17-226-017-1111	\$	243
3,317	17-17-226-017-1112	.\$	243
3,318	17-17-226-017-1113	\$	243
3,319	17-17-226-017-1114	\$ .	243
3,320	17-17-226-017-1115	\$	243
3,321	17-17-226-017-1116	\$	243
3,322	17-17-226-017-1117	\$	243
3,323	17-17-226-017-1118	\$	243
3,324	17-17-226-017-1119	\$	243
3,325	17-17-226-017-1120	\$	243
	17-17-226-017-1121	\$	243
	17-17-226-017-1122	\$	243
	17-17-226-017-1123	\$	243
	17-17-226-017-1124	\$	243
	17-17-226-017-1125	\$	243
	17-17-226-017-1126	. \$	243
	17-17-226-017-1127	\$	243
	17-17-226-017-1128	\$	243
3,334	17-17-226-017-1129	\$	243
3,335	17-17-226-017-1130	\$	243
	17-17-226-017-1131	\$	243
	17-17-226-017-1132	\$	243

#### Central West Expansion RPA.

### 2006 Equalized Assessed Values. (Page 77 of 104)

			Equalized
No.	PIN		sed Value
	17-17-226-017-1133	\$	243
	17-17-226-017-1134	\$	243
	17-17-226-017-1135	\$	243
	17-17-226-017-1136	\$	243
	17-17-226-017-1137	\$	243
	17-17-226-017-1138	\$	243
	17-17-226-017-1139	\$	243
	17-17-226-017-1140	\$	243
	17-17-226-017-1141	\$	243
3,347	17-17-226-017-1142	\$	243
	17-17-226-017-1143	\$	326
	17-17-226-017-1144	\$	342
3,350	17-17-229-007-0000	\$	6,241
3,351	17-17-229-008-0000	\$	6,742
	17-17-229-009-0000	\$	43,548
	17-17-229-010-0000	\$	46,992
3,354	17-17-229-011-0000	\$	28,583
3,355	17-17-229-013-0000	\$	30,089
3,356	17-17-229-014-0000	\$	30,529
3,357	17-17-229-015-0000	\$	30,970
3,358	17-17-229-016-0000	\$	31,408
3,359	17-17-229-017-0000	\$	12,628
3,360	17-17-229-018-0000	\$	13,221
3,361	17-17-229-019-0000	\$	35,068
3,362	17-17-229-020-0000	\$ .	9,299
3,363	17-17-229-021-0000	\$	19,338
3,364	17-17-229-050-0000	\$	50,785
3,365	17-17-229-051-0000	\$	7,795
3,366	17-17-235-001-0000	\$	333,525
3,367	17-17-235-019-1001	\$	2,379
3,368	17-17-235-019-1002	\$	1,689
	17-17-235-019-1003	\$	1,854
3,370	17-17-235-019-1004	\$	1,931
3,371	17-17-235-019-1005	\$	1,790
	17-17-235-019-1006	\$	1,988
	17-17-235-019-1007	\$	1,988
	17-17-235-019-1008	\$	1,988
	17-17-235-019-1009	\$	1,988
	7-17-235-019-1010	\$	1,971
	7-17-235-019-1011	\$	1,897
	7-17-235-019-1012	\$	1,474
	7-17-235-019-1013	\$	1,181
	7-17-235-019-1014	\$	1,241
	7-17-235-019-1015		
		\$	1,689
	7-17-235-019-1016	\$	1,689
	7-17-235-019-1017	\$	1,315
3,384[I	7-17-235-019-1018	\$	1,315

Central West Expansion RPA.

#### 2006 Equalized Assessed Values. (Page 78 of 104)

No.	PIN		Equalized sed Value
	17-17-235-019-1019	\$	1,282
	17-17-235-019-1020	-   \$	1,433
	17-17-235-019-1020	\$	2,355
	17-17-235-019-1022	.\$	2,375
	17-17-235-019-1023	\$	1,686
	17-17-235-019-1024	\$	1,850
	17-17-235-019-1025	\$	2,150
	17-17-235-019-1026	\$	1,928
	17-17-235-019-1027	\$	1,786
	17-17-235-019-1028	\$	1,985
	17-17-235-019-1029	\$	1,985
	17-17-235-019-1030	\$	1,985
	17-17-235-019-1031	\$	1,985
	17-17-235-019-1032	\$	1,968
	17-17-235-019-1033	\$	1,894
	17-17-235-019-1034	\$	1,470
	17-17-235-019-1035	\$	1,178
	17-17-235-019-1036	\$	1,238
	17-17-235-019-1037	\$	1,686
	17-17-235-019-1038	\$	1,689
	17-17-235-019-1039	\$	1,315
	17-17-235-019-1040	\$	<b>1,3</b> 15
	17-17-235-019-1041	\$	1,282
	17-17-235-019-1042	\$	1,433
3,409	17-17-235-019-1043	\$	2,153
	17-17-235-019-1044	\$	2,153
	17-17-235-019-1045	\$	2,183
3,412	17-17-235-019-1046	\$	1,985
3,413	17-17-235-019-1047	\$	1,988
3,414	17-17-235-019-1048	\$	1,988
	17-17-235-019-1049	\$	2,150
3,416	17-17-235-019-1050	\$	2,180
3,417	17-17-235-019-1051	\$	1,982
3,418	7-17-235-019-1052	• • \$	1,985
3,419	7-17-235-019-1053	\$	1,985
	7-17-235-019-1054	\$ .	2,355
	7-17-235-019-1055	\$	2,375
	7-17-235-019-1056	\$	1,686
	7-17-235-019-1057	\$	1,850
	7-17-235-019-1058	\$	2,150
	7-17-235-019-1059	\$	2,150
	7-17-235-019-1060	\$	2,130
		\$	
	7-17-235-019-1061		1,928
	7-17-235-019-1062	<b>, \$</b>	1,786
	7-17-235-019-1063	. \$	1,982
	7-17-235-019-1064/	\$:	1,985
3,431 1	7-17-235-019-1065	\$	1,985

Central West Expansion RPA.

#### 2006 Equalized Assessed Values. (Page 79 of 104)

No	, DIN		Equalized sed Value
No.	PIN		
	17-17-235-019-1066	\$	1,985
	17-17-235-019-1067	\$	1,985
	17-17-235-019-1068	\$	1,985
	17-17-235-019-1069	\$	1,985
3,436	17-17-235-019-1070	\$	1,968
	17-17-235-019-1071	. \$	1,894
3,438	17-17-235-019-1072	\$	1,470
3,439	17-17-235-019-1073	\$	1,178
3,440	17-17-235-019-1074	\$	1,238
3,441	17-17-235-019-1075	\$	1,686
3,442	17-17-235-019-1076	\$	1,689
3,443	17-17-235-019-1077	\$	1,315
3,444	17-17-235-019-1078	. \$	1,315
3,445	17-17-235-019-1079	\$	1,282
	17-17-235-019-1080	\$	1,433
3,447	17-17-235-019-1081	\$	2,355
3,448	17-17-235-019-1082	\$	2,375
	17-17-235-019-1083	. \$	1,686
3,450	17-17-235-019-1084	\$	1,850
3,451	17-17-235-019-1085	\$	2,150
3,452	17-17-235-019-1086	\$	2,150
3,453	17-17-235-019-1087	\$	2,180
3,454	17-17-235-019-1088	\$	1,928
3,455	17-17-235-019-1089	\$	1,786
3,456	17-17-235-019-1090	\$	1,982
3,457	17-17-235-019-1091	\$	1,985
3,458	17-17-235-019-1092	\$	1,985
3,459	17-17-235-019-1093	\$	1,985
3,460	17-17-235-019-1094	\$	1,985
3,461	17-17-235-019-1095	\$	1,985
3,462	17-17-235-019-1096	\$	1,985
3,463	17-17-235-019-1097	\$	1,968
3,464	17-17-235-019-1098	\$	1,894
3,465	17-17-235-019-1099	\$	1,470
3,466	17-17-235-019-1100	\$	1,178
3,467	17-17-235-019-1101	\$	1,238
	17-17-235-019-1102	\$	1,686
	17-17-235-019-1103	\$	1,689
	17-17-235-019-1104	\$	1,315
	17-17-235-019-1105	\$	1,315
	7-17-235-019-1106	\$	1,282
	7-17-235-019-1107	\$	1,433
	7-17-235-019-1108	\$	2,355
	7-17-235-019-1109	\$	2,375
	7-17-235-019-1110	<del>  *</del>	1,686
	7-17-235-019-1111	\$	1,850
	7-17-235-019-1111 7-17-235-019-1112	\$	
3,4/8 1	7-17-233-019-1112		2,150

'Central West Expansion RPA.

#### 2006 Equalized Assessed Values. (Page 80 of 104)

	nn.	•	qualized
No.	PIN		ed Value
	17-17-235-019-1113	\$	2,150
	17-17-235-019-1114	\$	2,180
	17-17-235-019-1115	\$	1,928
	17-17-235-019-1116	\$	1,786
	17-17-235-019-1117	\$	1,982
	17-17-235-019-1118	\$	1,985
	17-17-235-019-1119	\$	1,985
	17-17-235-019-1120	\$	1,985
	17-17-235-019-1121	\$	1,985
	17-17-235-019-1122	\$	1,985
3,489	17-17-235-019-1123	\$	1,985
3,490	17-17-235-019-1124	\$	1,968
3,491	17-17-235-019-1125	\$	1,894
	17-17-235-019-1126	\$	1,470
	17-17-235-019-1127	\$	1,178
3,494	17-17-235-019-1128	\$	1,238
	17-17-235-019-1129	\$	1,686
	17-17-235-019-1130	\$	1,689
3,497	17-17-235-019-1131	\$	1,315
3,498	17-17-235-019-1132	\$	1,315
	17-17-235-019-1133	\$	1,282
3,500	17-17-235-019-1134	\$	1,433
	17-17-235-019-1135	\$	2,355
3,502	17-17-235-019-1136	\$	2,375
	17-17-235-019-1137	\$	1,686
3,504	17-17-235-019-1138	\$	1,850
	17-17-235-019-1139	\$	2,150
	17-17-235-019-1140	\$	2,150
	17-17-235-019-1141	\$	2,180
	17-17-235-019-1142	\$	1,928
	17-17-235-019-1143	\$	1,786
	17-17-235-019-1144	. \$	1,982
	17-17-235-019-1145	\$	1,985
	17-17-235-019-1146	\$	1,985
3,513	17-17-235-019-1147	\$	1,985
3,514	7-17-235-019-1148	\$	1,985
	7-17-235-019-1149	\$	1,985
3,516	7-17-235-019-1150	\$	1,985
3,517	7-17-235-019-1151	\$	1,968
3,518 1	7-17-235-019-1152	\$	1,894
3.519 1	7-17-235-019-1153	\$	1,470
	7-17-235-019-1154	\$	1,178
	7-17-235-019-1155	\$	1,238
	7-17-235-019-1156	\$	1,686
	7-17-235-019-1157	\$	1,689
	7-17-235-019-1158	\$	1,315
	7-17-235-019-1159	\$	1,315
٠ ادسبود	, 1, 23, 01, 113,		

Central West Expansion RPA.

### 2006 Equalized Assessed Values. (Page 81 of 104)

No.	PIN		Equalized ed Value
	17-17-235-019-1160	\$	1,282
	17-17-235-019-1161	\$	1,433
	17-17-235-019-1162	\$	2,355
	17-17-235-019-1163	\$	3,364
	17-17-235-019-1164	\$	1,850
	17-17-235-019-1165	\$	3,102
	17-17-235-019-1166	\$	2,180
	17-17-235-019-1167	\$	3,220
	17-17-235-019-1168	\$	1,982
	17-17-235-019-1169	\$	1,797
	17-17-235-019-1170	\$	1,985
	17-17-235-019-1171	<del>     </del>	1,985
	17-17-235-019-1172	-   \$	1,797
- ,	17-17-235-019-1173	-   \$	1,985
	17-17-235-019-1174	\$	3,243
	17-17-235-019-1175		3,203
	17-17-235-019-1175		2,099
	17-17-235-019-1177	\$	1,662
	17-17-235-019-1178	\$	2,291
	17-17-235-019-1179	\$	2,321
	17-17-235-019-1180	\$	3,383
	17-17-500-017-0000	\$	
	17-07-320-042-1001		1,144
	17-07-320-042-1002		663
	17-07-325-049-0000		609
	17-07-325-050-1001		1,592
	17-07-325-050-1002		1,241
	17-07-325-050-1003		1,323
3554	17-07-325-051-1001		968
	17-07-325-051-1002		895
	17-07-325-051-1003		997
	17-07-326-041-1001		7,292
	17-07-326-041-1002		7,292
	17-07-326-041-1003		7,293
	17-07-326-042-1001	1	3,974
	17-07-326-042-1002		4,865
	7-07-326-042-1003		4,864
	17-07-326-043-1001	<del>-  </del>	4,935
	7-07-326-043-1002	- <del></del>	5,337
	7-07-326-043-1003		3,849
	7-07-326-043-1004		5,097
	7-07-326-043-1005	<del></del>	4,821
	7-07-326-043-1006		4,158
	7-07-326-043-1007		6,617
	7-07-326-043-1007	<del></del>	
	7-07-326-043-1008		6,237
	7-07-320-043-1009	<del></del>	4,518
3572 1	7-07-330-000-1001		0

Central West Expansion RPA.

### 2006 Equalized Assessed Values. (Page 82 of 104)

No.	PIN	Base Equalized Assessed Value
	17-07-330-038-1002	0
	17-07-330-039-0000	0
	17-07-330-040-0000	0
	17-07-330-041-0000	0
	17-07-330-042-0000	. 0
	17-07-430-044-0000	562
	17-07-430-045-1001	6,284
	17-07-430-045-1002	7,238
	17-07-430-045-1003	2,314
	17-07-430-045-1004	7,815
	17-07-430-045-1005	2,320
	17-18-101-058-1001	3,941
	17-18-101-058-1002	2,814
	17-18-101-058-1003	2,635
	17-18-108-061-1001	613
	17-18-108-061-1002	653
	17-18-108-061-1003	612
	17-18-113-064-1001	1,591
	17-18-113-064-1002	2,443
	17-18-113-064-1003	2,229
	17-18-113-064-1004	118
	17-18-113-064-1005	118
	17-18-113-064-1006	2,364
	17-18-113-064-1007	2,239
	17-18-113-064-1008	2,323
3598	17-18-113-064-1009	118
	17-18-113-064-1010	118
3600	17-18-113-065-0000	660
3601	17-18-113-066-0000	166
3602	17-18-113-067-0000	658
	17-18-113-068-0000	166
	7-18-113-069-0000	0
3605	7-17-101-044-0000	16,215
	7-17-101-045-1001	2,224
	7-17-101-045-1002	2,075
	7-17-101-045-1003	2,012
	7-17-101-045-1004	1,874
	7-17-101-045-1005	1,429
	7-17-101-045-1006	1,694
	7-17-101-045-1007	1,270
	7-17-101-045-1008	1,376
	7-17-101-045-1009	1,482
	7-17-101-045-1010	1,334
	7-17-101-045-1010	1,270
	7-17-101-045-1012	1,546
	7-17-101-045-1012	2,436
361011	7-17-101-045-1013	2,436
3013[1	-11-101-0-3-101-4	2,270

Central West Expansion RPA.

### 2006 Equalized Assessed Values. (Page 83 of 104)

N'-	pra	Base Equalized
No,	PIN 17 101 045 1015	Assessed Value
	17-17-101-045-1015	2,118
	17-17-101-045-1016	1,959
	17-17-101-045-1017	1,482
	17-17-101-045-1018	1,747
	17-17-101-045-1019	1,323
	17-17-101-045-1020	1,408
	17-17-101-045-1021	1,588
	17-17-101-045-1022	1,387
	17-17-101-045-1023	1,323
	17-17-101-045-1024	240
	17-17-101-045-1025	240
	17-17-101-045-1026	240
	17-17-101-045-1027	240
	17-17-101-045-1028	240
	17-17-101-045-1029	240
0.00	17-17-101-045-1030	240
	17-17-101-045-1031	240
	17-17-101-045-1032	240
	17-17-101-045-1033	240
	17-17-101-045-1034	240
	17-17-101-045-1035	240
	17-17-101-045-1036 17-17-101-045-1037	240
	17-17-101-045-1037	240
	17-17-101-045-1038	240
	17-17-101-045-1049	240
	17-17-101-045-1040	240
	17-17-101-045-1042	240
	17-17-101-045-1042	240
	17-17-101-045-1044	240
	17-17-101-045-1044 17-17-101-045-1045	240
	7-17-101-045-1046	1,694
	7-17-101-045-1046	1,641
	7-17-101-045-1048	
	7-17-101-045-1049	1,969
	7-17-101-045-1050	
	7-17-101-045-1051	1,800
	7-17-101-045-1051 7-17-101-045-1052	<del></del>
	7-17-101-045-1052 7-17-101-045-1053	1,641
		1,111
	7-17-101-045-1054	1,302
	7-17-101-045-1055	1,429
	7-17-101-045-1056	1,366
	7-17-101-045-1057	1,217
	7-17-101-045-1058	
	7-17-101-045-1059	1,323
	7-17-101-045-1060	1,302
2///	7-17-101-045-1061	1,323

Central West Expansion RPA.

#### 2006 Equalized Assessed Values. (Page 84 of 104)

No.	PIN	Base Equalized Assessed Value
	17-17-101-045-1062	1,546
	17-17-101-045-1063	1,524
	17-17-101-045-1064	1,524
	17-17-101-045-1065	
	17-17-101-045-1066	1,694 2,531
L	17-17-101-045-1067	
	17-17-101-045-1068	1,832
	17-17-101-045-1069	2,096
	17-17-101-045-1070	2,436
	17-17-101-045-1071	1,641
	17-17-101-045-1072	1,376
	17-17-101-045-1073	1,397
	17-17-101-045-1074	1,588
	17-17-101-045-1075	1,577
	17-17-101-045-1076	1,577
	17-17-101-045-1077	1,747
	17-17-101-045-1078	1,323
	17-17-101-045-1079	2,700
3685	17-17-101-045-1080	2,012
3686	17-17-101-045-1081	3,071
3687	17-17-101-045-1082	1,641
3688	17-17-101-045-1083	2,700
3689	17-17-101-045-1084	2,383
3690	17-17-101-045-1085	1,694
	17-17-101-045-1086	1,408
	17-17-101-045-1087	1,460
	17-17-101-045-1088	1,651
	17-17-101-045-1089	1,631
	17-17-101-045-1090	1,631
	17-17-101-045-1091	1,800
	17-17-101-045-1092	2,329
	17-17-101-045-1093	2,753
	17-17-101-045-1094	2,531
	17-17-101-045-1095	2,075
	17-17-101-045-1096	3,177
	17-17-101-045-1097	1,683
	17-17-101-045-1098	2,276
	7-17-101-045-1099	2,541
	7-17-101-045-1100	2,753
	7-17-101-045-1101	2,467
	7-17-101-045-1102	2,329
	7-17-101-045-1103	2,064
	7-17-101-045-1104	1,546
	7-17-101-045-1105	1,874
	7-17-101-045-1106	1,376
	7-17-101-045-1107	1,556
3713 1	7-17-101-045-1108	1,609

Central West Expansion RPA.

### 2006 Equalized Assessed Values. (Page 85 of 104)

No.	PIN	Base Equalized Assessed Value
	17-17-101-045-1109	1,429
	17-17-101-045-1110	1,376
	17-17-101-045-1111	2,488
	17-17-101-045-1112	1,768
	17-17-101-045-1113	1,482
	17-17-101-045-1114	1,535
	17-17-101-045-1115	1,694
	17-17-101-045-1116	1,683
	17-17-101-045-1117	1,683
	17-17-101-045-1118	1.852
	17-17-101-045-1119	2,404
	17-17-101-045-1120	2,859
	17-17-101-045-1121	2,616
	17-17-101-045-1122	2,171
3728	17-17-101-045-1123	3,283
3729	17-17-101-045-1124	1,768
3730	17-17-101-045-1125	2,329
. 3731	17-17-101-045-1126	2,647
3732	17-17-101-045-1127	2,859
3733	17-17-101-045-1128	2,541
3734	17-17-101-045-1129	2,383
	17-17-101-045-1130	2,118
3736	17-17-101-045-1131	1,631
3737	17-17-101-045-1132	1,959
3738	17-17-101-045-1133	1,450
	17-17-101-045-1134	1,641
	17-17-101-045-1135	1,662
3741	17-17-101-045-1136	1,535
	17-17-101-045-1137	1,429
	17-17-101-045-1138	. 2,594
	17-17-101-045-1139	185
	7-17-101-045-1140	1,535
	7-17-101-045-1141	1,588
	7-17-101-045-1142	1,779
	7-17-101-045-1143	1,768
	7-17-101-045-1144	1,747
	7-17-101-045-1145	1,959
	7-17-101-045-1146	2,520
	7-17-101-045-1147	2,955
	7-17-101-045-1148	2,753
	7-17-101-045-1149	2,224
	7-17-101-045-1150	3,389
	7-17-101-045-1151	1,800
	7-17-101-045-1152	2,436
3758 1	7-17-101-045-1153	2,753
	7-17-101-045-1154	3,018
3760 1	7-17-101-045-1155	2,626

Central West Expansion RPA.

### 2006 Equalized Assessed Values. (Page 86 of 104)

	vorb!	Base Equalized
No,	PIN	Assessed Value
	17-17-101-045-1156	2,488
	17-17-101-045-1157	2,224
	17-17-101-045-1158	1,715
3764	17-17-101-045-1159	1,980
3765	17-17-101-045-1160	1,514
	17-17-101-045-1161	1,726
3767	17-17-101-045-1162	1,747
3768	17-17-101-045-1163	1,588
3769	17-17-101-045-1164	1,482
3770	17-17-101-045-1165	2,700
3771	17-17-101-045-1166	1,959
3772	17-17-101-045-1167	1,641
	17-17-101-045-1168	1,694
	17-17-101-045-1169	1,874
3775	17-17-101-045-1170	1,842
	17-17-101-045-1171	1,842
3777	17-17-101-045-1172	2,064
3778	17-17-101-045-1173	2,626
3779	17-17-101-045-1174	3,124
	17-17-101-045-1175	2,859
	17-17-101-045-1176	2,329
3782	17-17-101-045-1177	3,526
	17-17-101-045-1178	1,906
	17-17-101-045-1179	2,541
	17-17-101-045-1180	2,064
3786	17-17-101-045-1181	1,800
3787	17-17-101-045-1182	1,832
	17-17-101-045-1183	3,442
	17-17-101-045-1184	3,442
	17-17-101-045-1185	4,904
	17-17-101-045-1186	4,081
	7-17-101-045-1187	4,130
	7-17-101-045-1188	4,081
	7-17-101-045-1189	240
	7-17-101-045-1190	240
	7-17-101-045-1191	240
	7-17-101-045-1192	240
	7-17-101-045-1192	240
	7-17-101-045-1194	240
	7-17-101-045-1195	240
	7-17-101-045-1196	240
	7-17-101-045-1197	240
	7-17-101-045-1198	240
	7-17-101-045-1199	240
	7-17-101-045-1200	240
	7-17-101-045-1201	240
3807 1	7-17-101-045-1202	240

Central West Expansion RPA.

#### 2006 Equalized Assessed Values. (Page 87 of 104)

		Base Equalized
No.	PIN	Assessed Value
3808	17-17-101-045-1203	240
3809	17-17-101-045-1204	240
3810	17-17-101-045-1205	240
	17-17-101-045-1206	240
3812	17-17-101-045-1207	. 240
	17-17-101-045-1208	240
3814	17-17-101-045-1209	240
3815	17-17-101-045-1210	240
3816	17-17-101-045-1211	240
3817	17-17-101-045-1212	240
3818	17-17-101-045-1213	240
3819	17-17-101-045-1214	240
3820	17-17-101-045-1215	240
3821	17-17-101-045-1216	240
	17-17-101-045-1217	240
	17-17-101-045-1218	240
	17-17-101-045-1219	240
	17-17-101-045-1220	240
	17-17-101-045-1221	240
	17-17-101-045-1222	240
	17-17-101-045-1223	240
	17-17-101-045-1224	240
	17-17-101-045-1225	240
	17-17-101-045-1226	240
	17-17-101-045-1227	240
	17-17-101-045-1228	240
	17-17-101-045-1229	240
	17-17-101-045-1230	240
	17-17-101-045-1231	240
	17-17-101-045-1232	240
	17-17-101-045-1233	240
	17-17-101-045-1234	240
	17-17-101-045-1235	240
	17-17-101-045-1236	240
	17-17-101-045-1237	240
	17-17-101-045-1238	240
	7-17-101-045-1239	240
	7-17-101-045-1240	240
	7-17-101-045-1241	240
	7-17-101-045-1242	240
	7-17-101-045-1243	240
	7-17-101-045-1244	240
	7-17-101-045-1245	240
	7-17-101-045-1246	240
	7-17-101-045-1247	240
	7-17-101-045-1248	240
38541	7-17-101-045-1249	240

Central West Expansion RPA.

#### 2006 Equalized Assessed Values. (Page 88 of 104)

No.	PIN	Base Equalized Assessed Value
	17-17-101-045-1250	240
	17-17-101-045-1251	240
	17-17-101-045-1252	240
	17-17-101-045-1253	240
	17-17-101-045-1254	240
	17-17-101-045-1255	240
	17-17-101-045-1256	240
	17-17-101-045-1257	240
	17-17-101-045-1258	240
	17-17-101-045-1259	240
	17-17-101-045-1260	240
	17-17-101-045-1261	240
	17-17-101-045-1262	240
	17-17-101-045-1263	240
	17-17-101-045-1264	240
	17-17-101-045-1265	240
	17-17-101-045-1266	240
	17-17-101-045-1267	240
	17-17-101-045-1268	240
3874	17-17-101-045-1269	240
	17-17-101-045-1270	240
3876	17-17-101-045-1271	240
3877	17-17-101-045-1272	240
3878	17-17-101-045-1273	240
3879	17-17-101-045-1274	240
3880	17-17-101-045-1275	240
3881	17-17-101-045-1276	240
3882	17-17-101-045-1277	240
3883	17-17-101-045-1278	240
3884	17-17-101-045-1279	. 240
3885	17-17-101-045-1280	240
3886	17-17-101-045-1281	240
	17-17-101-045-1282	240
	17-17-101-045-1283	240
	17-17-101-045-1284	240
	7-17-101-045-1285	240
	7-17-101-045-1286	240
	7-17-101-045-1287	240
	7-17-101-045-1288	240
	7-17-101-045-1289	240
		<del> </del>
	7-17-101-045-1290	240
	7-17-101-045-1291	240
	7-17-101-045-1292	240
	7-17-101-045-1293	240
	7-17-101-045-1294	240
	7-17-101-045-1295	240
- 3901 1	7-17-101-045-1296	240

Central West Expansion RPA.

### 2006 Equalized Assessed Values. (Page 89 of 104)

No.	PIN	Base Equalized Assessed Value
	17-17-101-045-1297	240
	17-17-101-045-1298	240
	17-17-101-045-1299	240
	17-17-101-045-1300	240
	17-17-101-045-1300	240
	17-17-101-045-1302	. 24
	17-17-101-045-1303	24
	17-17-101-045-1304	24
	17-17-101-045-1305	24
		24
	17-17-101-045-1307	24
	17-17-101-045-1308	240
	17-17-101-045-1309	. 240
	17-17-101-045-1310	24
	17-17-101-045-1311	24
	17-17-101-045-1312	240
	17-17-101-045-1313	240
	17-17-101-045-1314	240
	17-17-101-045-1315	240
	17-17-101-045-1316	240
	17-17-101-045-1317	240
	17-17-101-045-1318	240
	17-17-101-045-1319	240
	17-17-101-045-1320	240
	17-17-101-045-1321	240
	17-17-101-045-1322	240
	17-17-101-045-1323	240
	17-17-101-045-1324	240
	17-17-101-045-1325	240
	17-17-101-045-1326	240
	17-17-101-045-1327	240
	17-17-101-045-1328	. 240
	7-17-101-045-1329	1,32
	7-17-101-045-1330	1,653
	7-17-101-045-1331	1,469
	7-17-101-045-1332	1,680
	7-17-101-045-1333	1,790
	7-17-101-045-13 <b>3</b> 4	2,154
	7-17-101-045-1335	1,392
	7-17-101-045-1336	1,738
	7-17-101-045-1337	1,548
	7-17-101-045-1338	1,764
3944 1	7-17-101-045-1339	3,780
	7-17-101-045-1340	1,989
3946 1	7-17-101-045-1341	1,955
3947 1	7-17-101-045-1342	1,989
3948 1	7-17-101-045-1343	1,834

Central West Expansion RPA.

### 2006 Equalized Assessed Values. (Page 90 of 104)

No,	PIN	Base Equalized Assessed Value
	17-17-101-045-1344	2,222
3950	17-17-101-045-1345	240
3951	17-17-101-045-1346	240
3952	17-17-101-045-1347	240
3953	17-17-101-045-1348	240
	17-17-101-045-1349	240
	17-17-101-045-1350	240
	17-17-101-045-1351	240
3957	17-17-101-045-1352	240
	17-17-101-045-1353	240
3959	17-17-101-045-1354	240
3960	17-17-101-045-1355	240
3961	17-17-101-045-1356	240
3962	17-17-101-045-1357	240
	17-17-101-045-1358	210
3964	17-17-101-045-1359	240
3965	17-17-101-045-1360	210
3966	17-17-101-045-1361	2,205
3967	17-17-101-045-1362	1,591
3968	17-17-101-045-1363	1,963
	17-17-101-045-1364	1,738
3970	17-17-101-045-1365	2,059
	17-17-101-045-1366	4,040
	17-17-101-045-1367	2,707
	17-17-101-045-1368	2,447
	17-17-101-045-1369	2,396
	17-17-101-045-1370	2,396
	17-17-101-045-1371	2,145
	17-17-101-045-1372	2,655
	17-17-101-045-1373	2,932
	17-17-101-045-1374	1,686
	17-17-101-045-1375	1,643
	17-17-101-045-1376	1,686
	17-17-101-045-1377	1,920
	7-17-101-045-1378	1,859
	7-17-101-045-1379	. 1,868
	7-17-101-045-1380	1,842
	7-17-101-045-1381	1,773
3987 1	7-17-101-045-1382	1,972
	7-17-101-045-1383	1,868
	7-17-101-045-1384	2,318
	7-17-101-045-1385	2,309
	7-17-101-045-1386	1,660
	7-17-101-045-1387	2,050
	7-17-101-045-1388	1,816
	7-17-101-045-1389	2,154
3995 1	7-17-101-045-1390	4,212

#### Central West Expansion RPA.

### 2006 Equalized Assessed Values. (Page 91 of 104)

Na	prat	Base Equalized Assessed Value
No.	PIN	
	17-17-101-045-1391	2,74
	17-17-101-045-1392	2,50
3998	17-17-101-045-1393	2,44
3999	17-17-101-045-1394	2,44
4000	17-17-101-045-1395	2,18
4001	17-17-101-045-1396	2,72
4002	17-17-101-045-1397	3,06
4003	17-17-101-045-1398	1,75
	17-17-101-045-1399	1,71
	17-17-101-045-1400	1,76
	17-17-101-045-1401	2,00
	17-17-101-045-1402	1,93
	17-17-101-045-1402	1,94
	17-17-101-045-1404	1,92
	17-17-101-045-1405	1,85
	17-17-101-045-1406	2,05
	17-17-101-045-1407	1,95
	17-17-101-045-1408	2,42
	17-17-101-045-1409	1,73
	17-17-101-045-1410	2,13
	17-17-101-045-1411	1,88
4017	17-17-101-045-1412	4,39
4018	17-17-101-045-1413	2,85
4019	17-17-101-045-1414	2,58
4020	17-17-101-045-1415	2,53
4021	17-17-101-045-1416	2,53
4022	17-17-101-045-1417	2,25
4023	17-17-101-045-1418	2,86
4024	17-17-101-045-1419	3,20
	17-17-101-045-1420	1,83
	17-17-101-045-1421	1,79
	17-17-101-045-1422	1,83
	17-17-101-045-1423	2,09
	17-17-101-045-1424	2,02
	17-17-101-045-1425	2,02
	17-17-101-045-1426	2,00
	7-17-101-045-1427	1,92
	7-17-101-045-1428	2,14
	7-17-101-045-1429	2,04
	7-17-101-045-1430	2,520
4036	7-17-101-045-1431	1,78
4037 1	7-17-101-045-1432	2,205
	7-17-101-045-1433	1,94
	7-17-101-045-1434	4,570
	7-17-101-045-1435	2,655
	7-17-101-045-1436	2,603
	- 12 101 015 1105	
404211	7-17-101-045-1437	2,603

Central West Expansion RPA.

### 2006 Equalized Assessed Values. (Page 92 of 104)

No,	PIN	Base Equalized Assessed Value
4043	17-17-101-045-1438	2,326
4044	17-17-101-045-1439	3,321
4045	17-17-101-045-1440	1,911
4046	17-17-101-045-1441	1,859
4047	17-17-101-045-1442	1,911
4048	17-17-101-045-1443	2,180
4049	17-17-101-045-1444	2,101
4050	17-17-101-045-1445	2,119
4051	17-17-101-045-1446	2,084
4052	17-17-101-045-1447	2,006
	17-17-101-045-1448	2,231
4054	17-17-101-045-1449	2,119
4055	17-17-101-045-1450	1,851
4056	17-17-101-045-1451	2,023
	17-17-101-045-1452	4,758
	17-17-101-045-1453	4,512
4059	17-17-101-045-1454	5,422
4060	17-17-101-045-1455	1,980
	17-17-101-045-1456	1,937
	17-17-101-045-1457	- 1,989
	17-17-101-045-1458	2,266
4064	17-17-101-045-1459	2,188
	17-17-101-045-1460	2,197
	17-17-101-045-1461	2,171
	17-17-101-045-1462	2,084
	17-17-101-045-1463	2,326
	17-17-101-045-1464	2,205
4070	17-17-101-045-1465	2,224
4071	17-17-101-045-1466	2,965
4072	17-17-101-045-1467	2,213
	17-17-101-045-1468	1,589
	17-17-101-045-1469	240
	17-17-101-045-1470	240
	17-17-101-045-1471	240
	17-17-101-045-1472	240
	7-17-101-045-1473	240
	7-17-101-045-1474	240
	7-17-101-045-1475	240
	7-17-101-045-1476	240
	7-17-101-045-1477	240
	7-17-101-045-1478	240
	7-17-101-045-1479	2,612
	7-17-101-045-1479	2,469
	7-17-101-045-1480 7-17-101-045-1481	
		2,258
	7-17-101-045-1482	2,210
	7-17-101-045-1483	2,307
4089H	7-17-101-045-1484	2,222

Central West Expansion RPA.

#### 2006 Equalized Assessed Values. (Page 93 of 104)

No.	PIN	Base Equalized Assessed Value
	17-17-101-045-1485	2,733
	17-17-101-045-1486	240
		240
	17-17-101-045-1487	
	17-17-101-045-1488	240
	17-17-101-045-1489	24(
	17-17-101-045-1490	240
	17-17-101-045-1491	240
	17-17-101-045-1492	240
	17-17-101-045-1493	240
	17-17-101-045-1494	240
	17-17-101-045-1495	. 240
	17-17-101-045-1496	240
	17-17-101-045-1497	246
	17-17-101-045-1498	240
	17-17-101-045-1499	240
	17-17-101-045-1500	240
	17-17-101-045-1501	240
	17-17-101-045-1502	240
	17-17-101-045-1503	240
	17-17-101-045-1504	240
	17-17-101-045-1505	240
	17-17-101-045-1506	240
	17-17-101-045-1507	240
	17-17-101-045-1508	
	17-17-101-045-1509	240
	17-17-101-045-1510	240
	17-17-101-045-1511	240
	17-17-101-045-1512	240
	17-17-101-045-1513	240
	17-17-101-045-1514	
	17-17-101-045-1515	240
4121	17-17-101-045-1516	240
	17-17-101-045-1517	240
	17-17-101-045-1518	240
	17-17-101-045-1519	240
4125	17-17-101-045-1520	240
4126	17-17-101-045-1521	240
4127	17-17-101-045-1522	240
4128	17-17-101-045-1523	240
4129	17-17-101-045-1524	240
4130	7-17-101-045-1525	240
	7-17-101-045-1526	240
	7-17-101-045-1527	240
	7-17-101-045-1528	240
	7-17-101-045-1529	240
	7-17-101-045-1530	240
4136 1		240

Central West Expansion RPA.

#### 2006 Equalized Assessed Values. (Page 94 of 104)

No.	PIN	Base Equalized Assessed Value
	17-17-101-045-1532	Assessed value
	17-17-101-045-1532	240
	17-17-101-045-1534	240
		240
	17-17-101-045-1535	
	17-17-101-045-1536	240
	17-17-101-045-1537	240
	17-17-101-045-1538	240
	17-17-101-045-1539	240
	17-17-101-045-1540	240
	17-17-101-045-1541	240
	17-17-101-045-1542	240
	17-17-101-045-1543	240
	17-17-101-045-1544	240
	17-17-101-045-1545	240
	17-17-101-045-1546	240
	17-17-101-045-1547	240
	17-17-101-045-1548 17-17-101-045-1549	240
		240
	17-17-101-045-1550 17-17-101-045-1551	240
	17-17-101-045-1552	240
	17-17-101-045-1552	240
	17-17-101-045-1554	240
	17-17-101-045-1555	240
	17-17-101-045-1556	240
	17-17-101-045-1557	240
	17-17-101-045-1558	240
	17-17-101-045-1559	240
	17-17-101-045-1560	240
4166	17-17-101-045-1561	240
4167	17-17-101-045-1562	240
	17-17-101-045-1563	240
	17-17-101-045-1564	240
	17-17-101-045-1565	240
4171	7-17-101-045-1566	240
4172	7-17-101-045-1567	240
	7-17-101-045-1568	240
	7-17-101-045-1569	240
	7-17-101-045-1570	240
	7-17-101-045-1571	210
	7-17-101-045-1572	210
	7-17-101-045-1573	240
	7-17-101-045-1574	210
	7-17-101-045-1575	240
	7-17-101-045-1576	240
	7-17-101-045-1577	210
	7-17-101-045-1578	210
120311		

Central West Expansion RPA.

### 2006 Equalized Assessed Values. (Page 95 of 104)

		Base Equalized
No.	PIN	Assessed Value
	17-17-101-045-1579	210
	17-17-101-045-1580	240
	17-17-101-045-1581	210
	17-17-101-045-1582	240
	17-17-101-045-1583	240
	17-17-101-045-1584	240
	17-17-101-045-1585	210
	17-17-101-045-1586	210
4192	17-17-101-045-1587	210
	17-17-101-045-1588	210
	17-17-101-045-1589	240
4195	17-17-101-045-1590	240
	17-17-101-045-1591	240
	17-17-101-045-1592	240
	17-17-101-045-1593	240
4199	17-17-101-045-1594	240
4200	17-17-101-045-1595	240
4201	17-17-101-045-1596	240
4202	17-17-101-045-1597	2,329
4203	17-17-101-045-1598	3,442
4204	17-17-101-045-1599	5,222
4205	17-17-101-045-1600	5,285
4206	17-17-101-045-1601	240
4207	17-17-101-045-1602	240
	17-17-101-045-1603	240
4209	17-17-101-045-1604	3,408
	17-17-101-045-1605	3,192
	17-17-101-045-1606	2,404
	17-17-101-045-1607	2,240
	17-17-101-045-1608	2,473
4214	17-17-101-045-1609	2,309
	17-17-101-045-1610	2,941
	17-17-101-045-1611	2,906
	17-17-101-045-1612	2,629
	17-17-101-045-1613	2,568
4219	17-17-101-045-1614	2,292
4220	17-17-101-045-1615	5,008
	17-17-101-045-1616	3,918
	17-17-101-045-1617	240
4223	17-17-101-045-1618	240
4224	17-17-101-045-1619	240
4225	17-17-101-045-1620	240
4226 1	17-17-101-045-1621	240
	7-17-101-045-1622	240
	7-17-101-045-1623	240
	7-17-101-045-1624	240
	7-17-101-045-1625	240
	<u></u>	

Central West Expansion RPA.

#### 2006 Equalized Assessed Values. (Page 96 of 104)

No,	PIN	Base Equalized Assessed Value
	17-17-101-045-1626	Assessed value
	17-17-101-045-1627	210
	17-17-101-045-1628	240
	17-17-101-045-1629	240
	17-17-101-045-1630	240
	17-17-101-045-1631	210
	17-17-101-045-1632	( 210
	17-17-101-045-1633	5,010
	17-17-101-045-1634	5,285
4240	17-17-101-045-1635	2,742
	17-17-101-045-1636	3,624
4242	17-17-101-045-1637	3,844
4243	17-17-101-045-1638	3,556
4244	17-17-101-045-1639	3,459
4245	17-17-101-045-1640	240
	17-17-101-045-1641	210
4247	17-17-101-045-1642	240
4248	17-17-101-045-1643	240
4249	17-17-101-045-1644	240
4250	17-17-101-045-1645	210
	17-17-101-045-1646	210
4252	17-17-101-045-1647	210
4253	17-17-101-045-1648	210
4254	17-17-101-045-1649	210
4255	17-17-101-045-1650	210
4256	17-17-101-045-1651	210
4257	17-17-101-045-1652	210
4258	17-17-101-045-1653	210
4259	17-17-101-045-1654	210
4260	17-17-101-045-1655	210
4261	17-17-101-045-1656	210
4262	17-17-101-045-1657	210
4263	17-17-101-045-1658	210
4264	17-17-101-045-1659	210
	7-17-101-045-1660	210
	7-17-101-045-1661	210
	7-17-101-045-1662	210
	7-17-101-045-1663	240
	7-17-101-045-1664	240
	7-17-101-045-1665	210
	7-17-101-045-1666	240
	7-17-101-045-1667	
		2,396
	7-17-101-045-1668	5,519
	7-17-101-045-1669	4,991
	7-17-101-045-1670	5,052
	7-17-101-045-1671	2,921
4277 1	7-17-202-022-0000	3,172

Central West Expansion RPA.

### 2006 Equalized Assessed Values. (Page 97 of 104)

{		Base Equalized
No,	PIN	Assessed Value
	17-17-202-023-0001	5,212
	17-17-202-023-0002	5,212
	17-17-202-023-0003	5,212
	17-17-202-023-0004	5,212
	17-17-202-023-0005	5,212
	17-17-202-023-0006	5,212
	17-17-202-023-0007	5,212
	17-17-202-023-0008	5,212
	17-17-202-023-0009	5,212
	17-17-202-023-0010	5,212
	17-17-202-023-0011	5,212
	17-17-202-023-0012	5,212
	17-17-202-023-0013	5,212
	17-17-202-023-0014	5,212
4292	17-17-202-023-0015	5,212
	17-17-202-023-0016	5,212
4294	17-17-202-023-0017	5,212
4295	17-17-202-023-0018	5,212
4296	17-17-202-023-0019	5,212
4297	17-17-202-023-0020	5,217
4298	17-17-202-024-0000	1,267
4299	17-17-202-025-1001	2,334
4300	17-17-202-025-1002	2,334
4301	17-17-202-025-1003	2,334
4302	17-17-202-025-1004	2,334
	17-17-202-025-1005	2,334
	17-17-202-025-1006	2,334
	17-17-202-025-1007	2,334
	17-17-202-025-1008	2,334
	17-17-202-025-1009	2,334
	17-17-202-025-1010	2,334
	17-17-202-025-1011	2,334
	17-17-202-025-1012	2,334
	17-17-202-025-1013	2,334
	17-17-202-025-1014	2,334
	7-17-202-025-1015	2,334
	7-17-202-025-1016	2,334
	7-17-202-025-1017	2,334
	7-17-202-025-1018	2,334
	7-17-202-025-1019	2,334
	7-17-202-025-1020	2,330
	7-17-206-015-1001	2,279
4320 1	7-17-206-015-1002	1,343
4321 1	7-17-206-015-1003	1,628
4322 1	7-17-206-015-1004	2,337
4323 1	7-17-206-015-1005	952
4324 1	7-17-206-015-1006	952

Central West Expansion RPA.

### 2006 Equalized Assessed Values. (Page 98 of 104)

No.	DIM	Base Equalized Assessed Value
	PIN 17-17 206 015 1007	
	17-17-206-015-1007	1,760
	17-17-206-015-1008	1,737
	17-17-206-015-1009	1,184
	17-17-206-015-1010	2,051
	17-17-206-015-1011	1,559
	17-17-206-015-1012	1,279
	17-17-206-015-1013	2,226
	17-17-206-015-1014	820
	17-17-206-015-1015	1,041
	17-17-206-015-1016	1,041
	17-17-206-015-1017	820
	17-17-206-015-1018	2,368
	17-17-206-015-1019	1,396
	17-17-206-015-1020	1,692
	17-17-206-015-1021	2,427
	17-17-206-015-1022	952
	17-17-206-015-1023	952
	17-17-206-015-1024	952
	17-17-206-015-1025	1,871
	17-17-206-015-1026	1,232
	17-17-206-015-1027	2,136
	17-17-206-015-1028	1,623
	17-17-206-015-1029	1,332
	17-17-206-015-1030	2,316
	17-17-206-015-1031	820
	17-17-206-015-1032	1,041
	17-17-206-015-1033	820
	17-17-206-015-1034	1,057
	17-17-206-015-1035	255
4354	17-17-206-015-1036	1,396
4355	17-17-206-015-1037	1,692
4356	17-17-206-015-1038	2,427
	17-17-206-015-1039	1,914
4358	7-17-206-015-1040	1,930
4359	7-17-206-015-1041	952
4360	7-17-206-015-1042	1,871
4361	7-17-206-015-1043	1,232
4362	7-17-206-015-1044	2,136
4363 1	7-17-206-015-1045	1,623
	7-17-206-015-1046	1,332
	7-17-206-015-1047	952
	7-17-206-015-1048	820
	7-17-206-015-1049	1,041
	7-17-206-015-1050	820
	7-17-206-015-1051	1,057
	7-17-206-015-1052	516
	7-17-206-015-1053	1,448
73/1/1	200-015-1055	1

#### Central West Expansion RPA.

### 2006 Equalized Assessed Values. (Page 99 of 104)

No.	PIN	Base Equalized Assessed Value
	17-17-206-015-1054	1,755
	17-17-206-015-1055	2,522
	17-17-206-015-1056	1,988
	17-17-206-015-1057	952
	17-17-206-015-1058	1,903
	17-17-206-015-1059	952
	17-17-206-015-1060	1,279
	17-17-206-015-1061	2,215
	17-17-206-015-1062	1,681
	17-17-206-015-1063	1,380
	17-17-206-015-1064	952
	17-17-206-015-1065	820
	17-17-206-015-1066	820
	17-17-206-015-1067	260
	17-17-206-015-1068	2,458
	17-17-206-015-1069	1,448
	17-17-206-015-1070	1,755
	17-17-206-015-1071	2,522
	17-17-206-015-1072	952
	17-17-206-015-1073	952
	17-17-206-015-1074	1,903
	17-17-206-015-1075	1,940
	17-17-206-015-1076	1,279
	17-17-206-015-1077	2,215
	17-17-206-015-1078	1,681
	17-17-206-015-1079	1,380
4398	17-17-206-015-1080	2,400
4399	17-17-206-015-1081	820
4400	17-17-206-015-1082	820
4401	17-17-206-015-1083	2,410
	17-17-206-015-1084	2,580
4403	7-17-206-015-1085	1,517
	7-17-206-015-1086	1,845
4405 1	7-17-206-015-1087	2,643
	7-17-206-015-1088	2,083
	7-17-206-015-1089	2,099
4408 1	7-17-206-015-1090	1,993
4409 1	7-17-206-015-1091	2,035
44101	7-17-206-015-1092	1,337
	7-17-206-015-1093	2,326
	7-17-206-015-1094	1,766
	7-17-206-015-1095	1,448
	7-17-206-015-1096	2,517
	7-17-206-015-1097	1,147
	7-17-206-015-1098	1,147
	7-17-206-015-1099	2,522
		32,639

Central West Expansion RPA.

### 2006 Equalized Assessed Values. (Page 100 of 104)

No.	PIN	Base Equalized Assessed Value
	17-17-206-015-1101	912
	17-17-206-015-1102	5,193
	17-17-206-015-1103	159
	17-17-206-015-1104	159
	17-17-206-015-1105	159
	17-17-206-015-1106	159
	17-17-206-015-1107	159
	17-17-206-015-1108	159
	17-17-206-015-1109	159
	17-17-206-015-1110	159
	17-17-206-015-1111	159
	17-17-206-015-1112	159
	17-17-206-015-1113	159
	17-17-206-015-1114	159
4433	17-17-206-015-1115	159
	17-17-206-015-1116	159
	17-17-206-015-1117	159
	17-17-206-015-1118	. 159
	17-17-206-015-1119	159
	17-17-206-015-1120	159
4439	17-17-206-015-1121	159
4440	17-17-206-015-1122	159
4441	17-17-206-015-1123	159
4442	17-17-206-015-1124	159
	17-17-206-015-1125	159
4444	17-17-206-015-1126	159
4445	17-17-206-015-1127	159
	17-17-206-015-1128	159
	17-17-206-015-1129	159
4448	17-17-206-015-1130	159
4449	17-17-206-015-1131	159
4450	7-17-206-015-1132	159
4451	7-17-206-015-1133	145
4452	7-17-206-015-1134	145
4453	7-17-206-015-1135	145
	7-17-206-015-1136	145
	7-17-206-015-1137	145
	7-17-206-015-1138	145
	7-17-206-015-1139	145
	7-17-206-015-1140	145
	7-17-206-015-1141	145
	7-17-206-015-1142	145
	7-17-206-015-1142	145
	7-17-206-015-1144	145
	7-17-206-015-1145	145
	7-17-206-015-1146	145
4465 1	7-17-206-015-1147	211

#### Central West Expansion RPA.

#### 2006 Equalized Assessed Values. (Page 101 of 104)

No.	PIN	Base Equalized Assessed Value
	17-17-206-015-1148	212
	17-17-206-015-1149	212
4468	17-17-206-015-1150	212
	17-17-206-015-1151	211
	17-17-206-015-1152	211
	17-17-206-015-1153	211
	17-17-206-015-1154	211
	17-17-206-015-1155	211
	17-17-206-015-1156	212
	17-17-206-015-1157	212
	17-17-206-015-1158	212
	17-17-206-015-1159	212
	17-17-206-015-1160	212
	17-17-206-015-1161	212
	17-17-206-015-1162	212
	17-17-206-015-1163	212
	17-17-206-015-1164	145
	17-17-206-015-1165	145
	17-17-206-015-1166	145
	17-17-206-015-1167	145
	17-17-206-015-1168	132
	17-17-206-015-1169	132
	17-17-206-015-1170	132
	17-17-206-015-1171	132
4490	17-17-206-015-1172	132
	17-17-206-015-1173	132
4492	17-17-206-015-1174	132
	17-17-206-015-1175	132
	17-17-206-015-1176	132
4495	17-17-206-015-1177	132
	17-17-206-015-1178	132
111	17-17-206-015-1179	132
4498	17-17-206-015-1180	132
	17-17-206-015-1181	132
	17-17-206-015-1182	132
	17-17-206-015-1183	132
	7-17-206-015-1184	132
	7-17-206-015-1185	132
	7-17-206-015-1186	132
	7-17-206-015-1187	211
	7-17-206-015-1188	211
	7-17-206-015-1189	211
	7-17-206-015-1190	211
	7-17-206-015-1190	211
	7-17-206-015-1192	211
	7-17-206-015-1193	211
45121	7-17-206-015-1194	211

Central West Expansion RPA.

### 2006 Equalized Assessed Values. (Page 102 of 104)

No,	PIN	Base Equalized Assessed Value
	17-17-206-015-1195	211
	17-17-206-015-1196	
	17-17-206-015-1197	211
		211
	17-17-206-015-1198	211
	17-17-206-015-1199	211
	17-17-206-015-1200	21
	17-17-206-015-1201	211
	17-17-206-015-1202	. 21
	17-17-206-015-1203	211
	17-17-206-015-1204	21
	17-17-206-015-1205	21
	17-17-206-015-1206	213
4525	17-17-210-033-0000	20,024
4526	17-17-210-034-0000	25,802
4527	17-17-210-035-0000	22,710
4528	17-17-210-036-0000	7,279
4529	17-17-210-037-0000	21,870
	17-17-210-038-0000	19,269
	17-17-210-039-0000	30,77
4532	17-17-210-040-0000	19,74
4533	17-17-210-041-0000	19,339
4534	17-17-210-042-0000	21,84
4535	17-17-210-043-0000	21,339
4536	17-17-210-044-0000	20,842
4537	17-17-210-045-0000	16,399
4538	17-17-210-046-0000	24,667
4539	17-17-210-047-0000	23,433
4540	17-17-210-048-0000	15,232
4541	17-17-210-049-0000	17,387
4542	17-17-210-050-0000	16,859
	17-17-210-051-0000	15,983
	7-17-210-052-0000	16,036
	17-17-210-053-0000	11,718
	7-17-210-054-0000	10,585
	7-17-210-055-0000	11,568
	7-17-210-056-0000	10,786
	7-17-210-057-0000	9,965
	7-17-210-058-0000	9,491
	7-17-210-059-0000	9,298
	7-17-210-060-0000	8,003
	7-17-210-061-0000	7,596
	7-17-210-062-0000	9,177
	7-17-210-063-0000	8,084
	7-17-210-064-0000	7,036
4557 1	7-17-210-065-0000	6,169
4558 1	7-17-210-066-0000	7,528
	7-17-210-067-0000	6,769

Central West Expansion RPA.

#### 2006 Equalized Assessed Values. (Page 103 of 104)

No,	PIN	Base Equalized Assessed Value
	17-17-210-068-0000	3,953
_ '	17-17-210-069-0000	3,695
	17-17-210-070-0000	3,378
	17-17-210-071-0000	2,389
	17-17-210-072-0000	2,264
	17-17-210-073-0000	2,536
	17-17-210-074-0000	2,198
	17-17-210-075-0000	2,748
	17-17-210-076-0000	9,393
	17-17-210-077-0000	5,737
4570	17-17-210-078-0000	5,620
4571	17-17-210-079-0000	5,401
	17-17-210-080-0000	2,518
4573	17-17-210-081-0000	2,161
4574	17-17-210-082-0000	2,154
4575	17-17-210-083-0000	2,354
4576	17-17-210-084-0000	2,356
4577	17-17-210-085-0000	2,358
	17-17-210-086-0000	2,360
4579	17-17-210-087-0000	. 2,363
4580	17-17-210-088-0000	2,167
	17-17-210-089-0000	2,158
	17-17-210-090-0000	2,226
	17-17-210-091-0000	2,186
4584	17-17-210-092-0000	2,396
4585	17-17-210-093-0000	2,405
	17-17-210-094-0000	2,301
	17-17-210-095-0000	3,662
	17-17-210-096-0000	3,550
	17-17-210-097-0000	2,881
	7-17-210-098-0000	2,969
	7-17-210-099-0000	2,954
	7-17-210-100-0000	2,832
	7-17-210-101-0000	3,275
	7-17-210-102-0000	8,248
	7-17-210-102-0000	7,846
	7-17-210-104-0000	9,927
	7-17-210-105-0000	7,726
	7-17-210-106-0000	8,924
	7-17-210-107-0000	418
	7-17-210-108-0000	409
	7-17-211-036-0000	9,327
4602 1	7-17-211-037-0000	18,658
	7-17-211-038-0000	18,632
4604 1	7-17-224-034-0000	34,282
4605 1	7-17-224-035-1001	42,167
	7-17-224-035-1002	43,136

Central West Expansion RPA.

2006 Equalized Assessed Values. (Page 104 of 104)

No.	PIN	Base Equalized 'Assessed Value
4607	17-17-224-035-1003	172,619
4608	17-17-224-035-1004	18,857
4609	17-17-224-035-1005	1,329,952
	TOTAL:	\$ 62,116,168

Central West RPA as Amended

Total Estimated Base EAV: , \$ 85,481,554

Exhibit "B". (To Ordinance)

Redevelopment Plan Amendment Number 2.

Central West Redevelopment Plan And Project.

Amendment Number 2 to West Central West Redevelopment Plan and Project (the "Plan") is amended.

Map 5.

Map 5 to the Plan is replaced in its entirety with Map 5 attached to this Amendment Number 2.

[Replacement Map 5 attached to this Amendment Number 2 printed on page 6240 of this *Journal*.]

### Exhibit "C". (To Ordinance)

#### Legal Description Of City Property.

(Subject To Final Survey And Title Commitment)

#### Parcel 1:

Lots 6 through 9 in Laflin and Mather's Subdivision of the north part of Block "D" in the southwest corner of the southwest quarter of Section 8, Township 39 North, Range 14, East of the Third Principal Meridian, sometimes called Block "D" in Wright's Addition to Chicago and being in the south part of Lot 4 in the Circuit Court Partition of the southwest quarter of Section 8 aforesaid, in Cook County, Illinois.

#### Commonly Known As:

1517 -- 1521 West Warren Boulevard Chicago, Illinois 60607.

#### Permanent Index Numbers:

17-08-332-005-0000; and

17-08-332-006-0000.

#### Parcel 2:

Lots 10 through 13 in Laflin and Mather's Subdivision of the north part of Block "D" in the southwest corner of the southwest quarter of Section 8, Township 39 North, Range 14, East of the Third Principal Meridian, sometimes called Block "D" in Wright's Addition to Chicago and being in the south part of Lot 4 in the Circuit Court Partition of the southwest quarter of Section 8 aforesaid, in Cook County, Illinois.

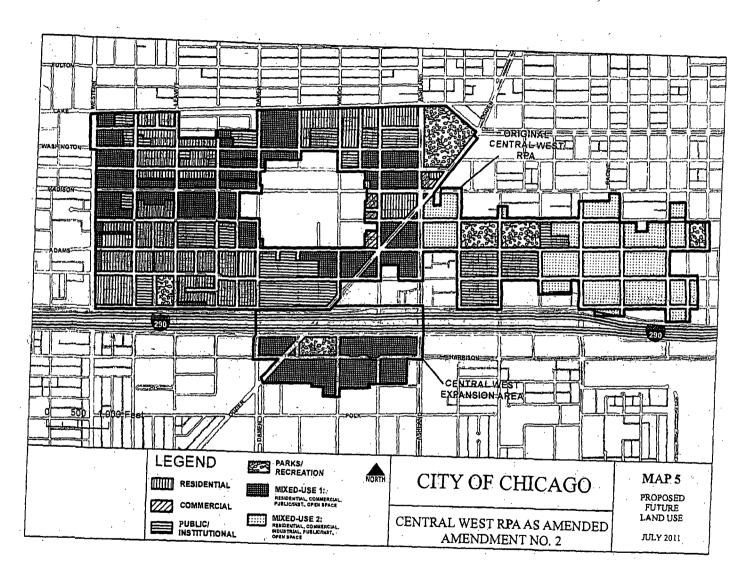
#### Commonly Known As:

28 North Ogden Avenue Chicago, Illinois 60607.

#### Permanent Index Number:

17-08-332-007-0000.

Proposed Future Land-Use.



Map 5.

