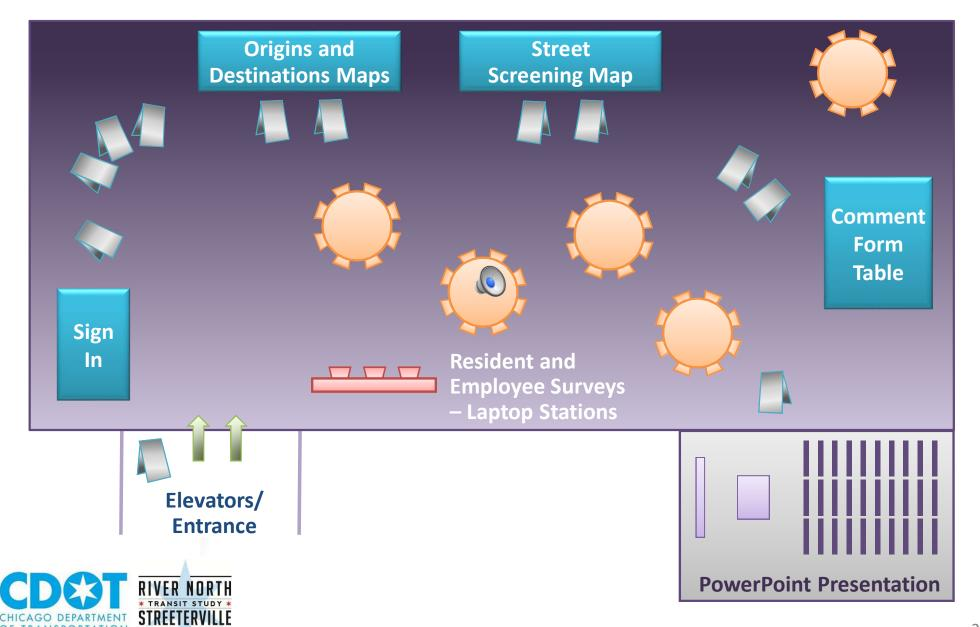


Public Open House



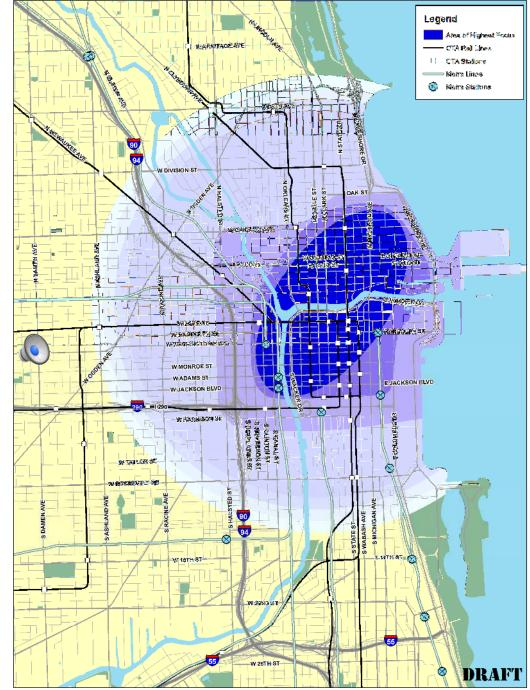
info@RNStransit.org | www.RNStransit.org | August 13, 2014

Today's Meeting



What's the problem?

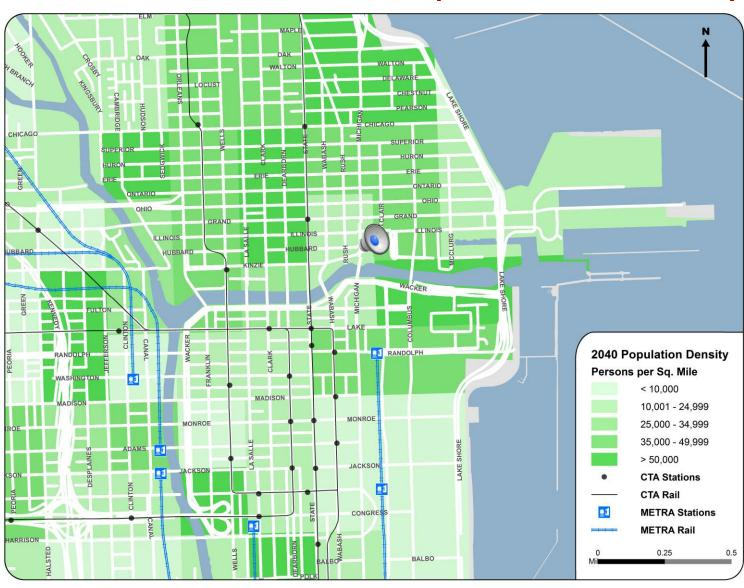
- Connectivity
- Speed and Reliability
- Service Levels
- Ease of Use and Understandability
- Accessibility for Residents and to Major
 Destinations





Where Do People Live?

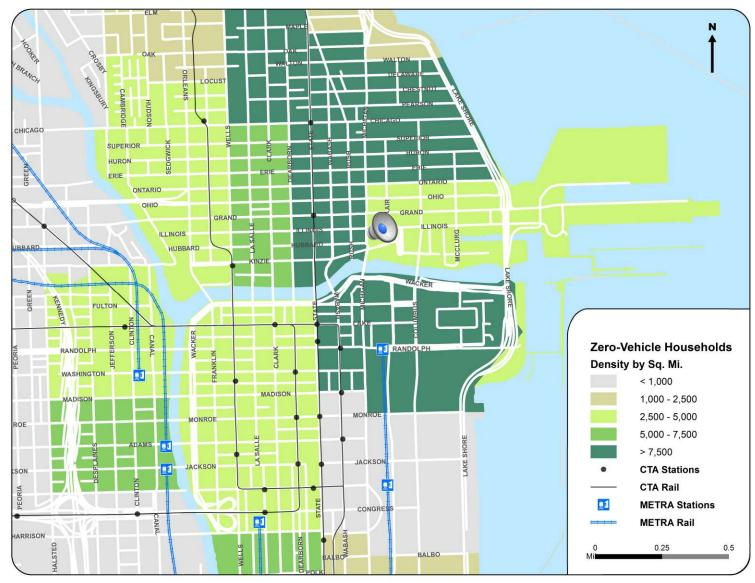
Current/Forecasted Population Density



2040



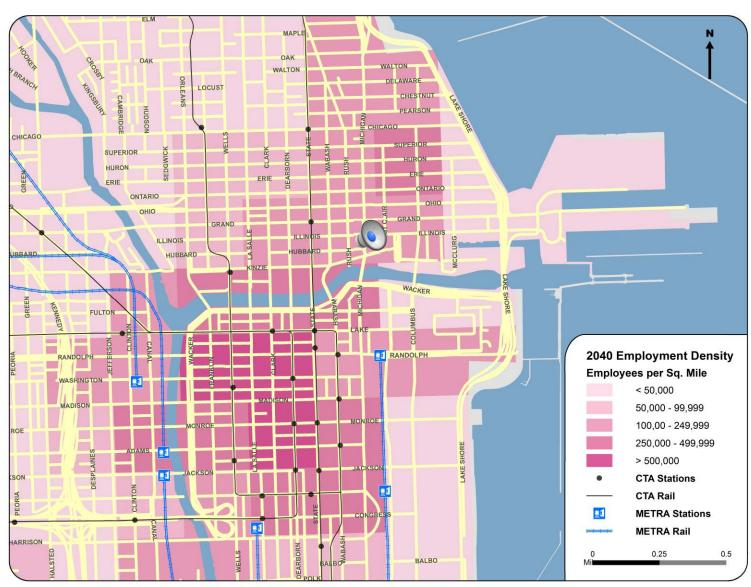
How Many Households are Car-Free? Current 0 Vehicle Household Density





Where Do People Work?

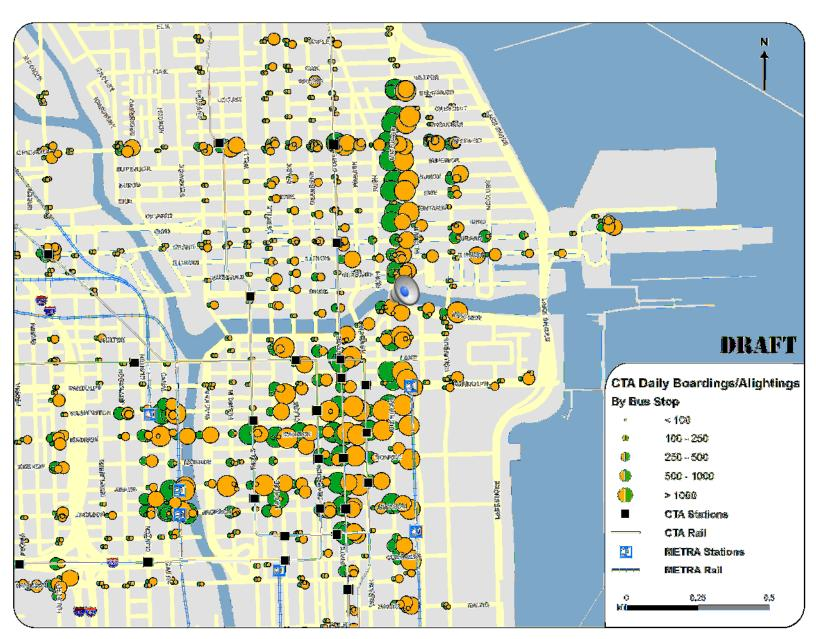
Current/Forecasted Employment Density



2040



What are Major CTA Stops?





History of Transit Planning in Study Area

- Chicago Central AreaPlan TransitPlanning Study (1968)
- Alternatives Analysis (1974)
- CATS Year 2000
 Transportation System
 Development Plan
 (1980)





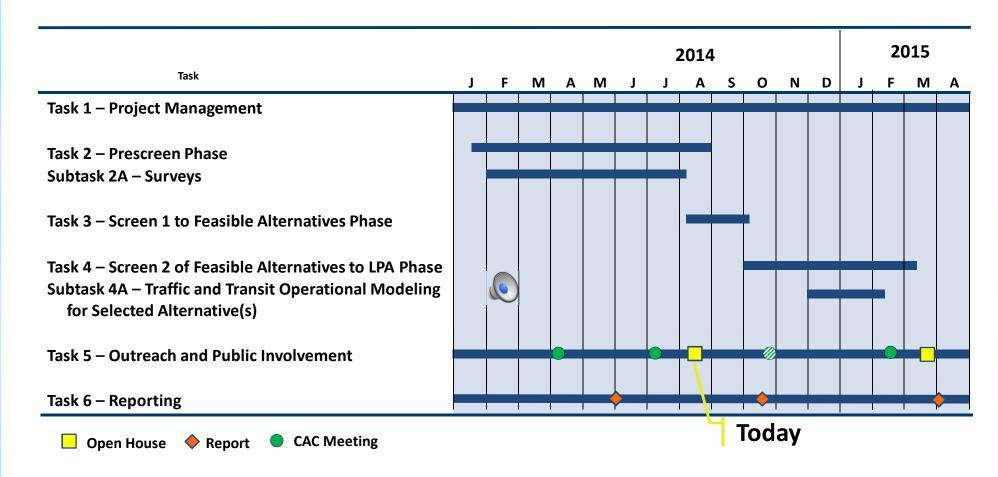
History of Transit Planning in Study Area (cont'd)

- MPC Central Area Transit Distributor (1988)
- Central Area Circulator (FEIS, 1994)
- CDOT Downtown Bus
 Network/Central Area Plan
 (2003)
- Downtown Transportation
 System/Central Area Action
 Plan (2008)





RNS Transit Study



(All dates tentative and subject to change)



Community Engagement

MCA Farmer's Market





Northwestern Bike to Work Week



What might the solutions look like?



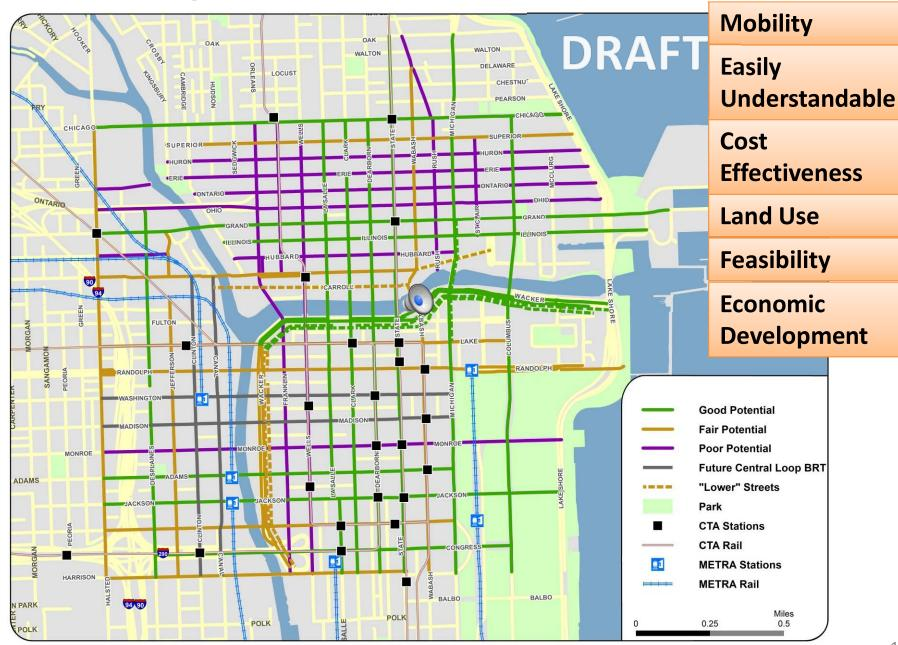








What might the solutions look like?



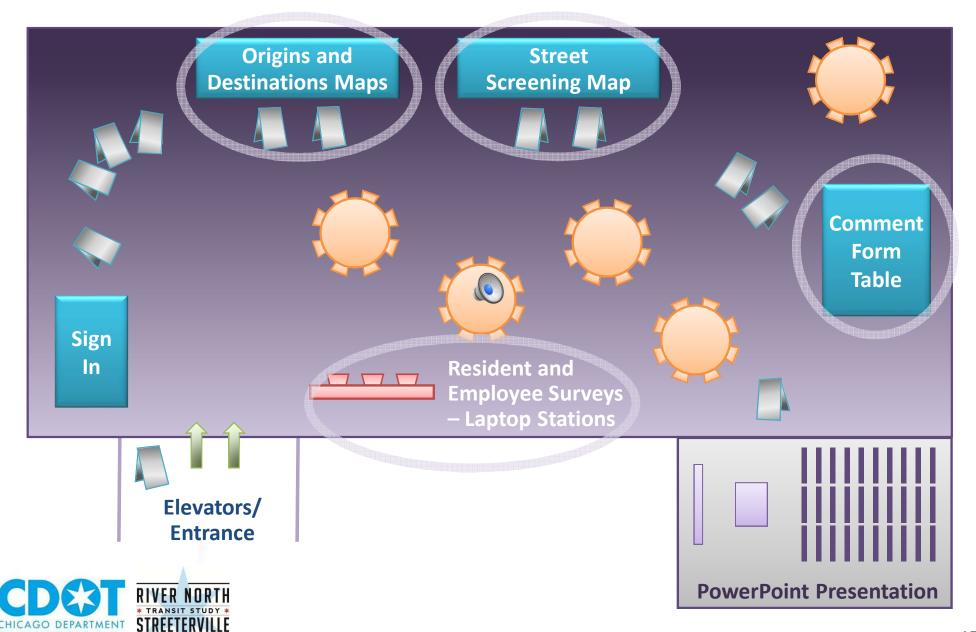


How can you contribute to the study?

- Think about the following questions:
 - Where are your key destinations in RNS?
 - What are some of your key issues getting around (or getting to) RNS?
 - What specific types of service improvements would be most beneficial to the stuoy area, and why?
 - What streets are more appropriate for improved transit service than others, and why?



How can you contribute to the study?





Public Open House



info@RNStransit.org | www.RNStransit.org | August 13, 2014