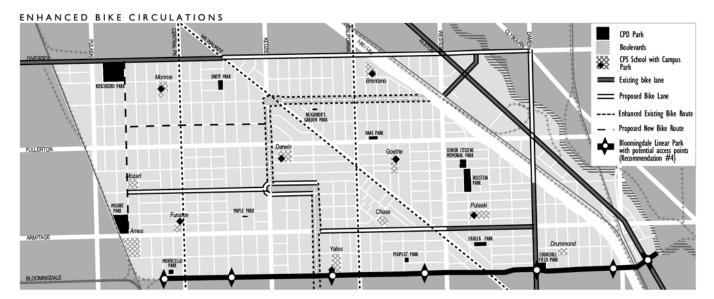
5. Create More Bike and Pedestrian Ways to Connect Parks and Boulevards

The development of new bikeways combined with improvements to existing ones could provide recreation and transportation alternatives for area residents and workers. Safe pedestrian connections and enhanced bike circulation could also improve access to existing and proposed parks and to the boulevards.

On the west side of the community area, a new bike route could connect Kosciuszko Park, Mozart Elementary School (proposed campus park site), Mozart Park and Ames Elementary School.

It is also recommended that the boulevards could be safely accessed through new bike routes on Wrightwood Avenue and Palmer Street (access to proposed re-designed Palmer Square), and an enhanced bike route on Armitage Avenue. Safe pedestrian and bike connection should be provided to all Bloomingdale Linear Park access points.



Suggested locations

All bikeway limits are only within the geography of the Logan Square Open Space Plan. The full length of the bikeway may go beyond the scope of this geography.

PROPOSED BIKE LANE:

5' to 6' wide section on each side of the street reserved for bicycle use, identified with special pavement markings and signs.

- Diversey Avenue (between Milwaukee Avenue and Damen Avenue)
- Damen Avenue (between Diversey Avenue and Webster Avenue)
- Armitage Avenue (between Humboldt Boulevard and Western Avenue)
- Around Palmer Square (see Recommendation #2)
- Logan Boulevard (between Milwaukee Avenue and Western Avenue)

PROPOSED ENHANCED EXISTING BIKE ROUTE:

Cars and bikes share the street; Pavement marking and signs bring potential cyclist presence to drivers' attention, provide distance and directions to cyclists. In some cases, pavement markings can also provide more space for bicyclists on the roadway. However, a designated bike lane is not provided.

- Kedzie Boulevard (between Diversey Avenue and Palmer Boulevard)
- Humboldt Blvd. (between Palmer Boulevard and the Bloomingdale)
- California Avenue (between Diversey Avenue and the Bloomingdale)
- Milwaukee Avenue (between Diversey Avenue and the Bloomingdale)
- Central Park Avenue (between Diversey Avenue and the Bloomingdale)
- Armitage Avenue (between Avers Avenue and Western Avenue)

PROPOSED NEW BIKE ROUTE:

- Avers Avenue (between Diversey Avenue and Armitage Avenue)
- Hamlin Avenue (between Diversey Avenue and Armitage Ave.)
- Wrightwood Avenue (between Avers Ave. and Kedzie Boulevard)
- Palmer Street (between Avers Ave. and Kedzie Boulevard)

Next Steps:


- CDOT to investigate feasibility of the recommended location enhancements. If possible, design and construction costs could be added to CDOT's capital program.
- CDOT to investigate the feasibility of other bikeways that connect users to all Bloomingdale access points.
- CDOT to identify demand and provide bicycle parking at all locations, potentially including long-term bicycle parking at campus parks and Chicago Park District field houses. Identify funding. If possible, costs could be added to CDOT's capital program.
- CDOT to investigate existing pedestrian conditions at access points/routes to all open spaces and recommended improvements. If possible, costs could be added to CDOT's capital program.

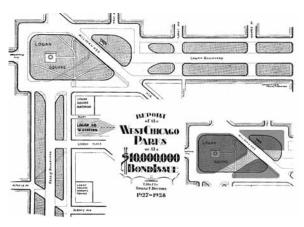
6. Redesign Logan Square

The redesign of Logan Square, coupled with traffic calming techniques, could make the area around the Illinois Centennial Column more conducive to passive open space activities. Milwaukee Avenue could be rerouted around the monument, similar to a European rotary, providing an opportunity to join the two parcels that now constitute Logan Square. In addition to needed restorations of historic lighting on the site, an existing comfort/maintenance station on the site could be converted to a concession building to provide more amenities for site users. Some members of the community did not believe a rotary would actually calm traffic. Others proposed an alternative—make the rounded edges of the existing Logan Square parcels angular and restore land at the periphery to expand green space.

POTENTIAL NEW OPEN SPACE—to be determined after agreement on design

Existing Conditions



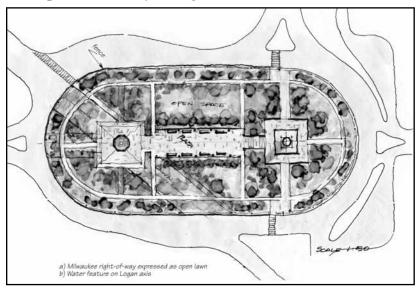






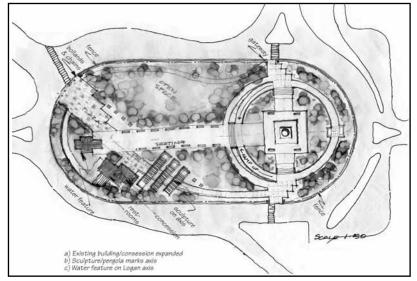


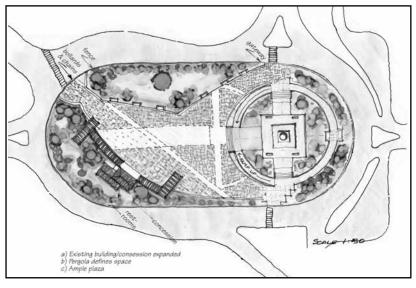
Examples of Rotary Design -



Next Steps

 Analyze the feasibility of re-designing the rotary and/or other improvements.
 If feasible and desirable, design and construction costs would be added to CDOT's capital program.






7. Create a Market Plaza

A public plaza could be created near the Logan Square subway station at Milwaukee Avenue and Logan Boulevard where the elevated line goes underground south of the station. This vacant land owned by the Chicago Transit Authority (CTA) could be developed as a plaza and serve as a farmer's market location catering to transit users and local residents.

Potential new open space—0.4 acres


Existing Conditions -





Examples of New Design -

Plaza without market



Next Steps

- Pursue a lease from the CTA.
- Address parking issues.
- Identify management entity for the site.
- Identify funding to design and implement the project.
- Design and implement safe pedestrian crossing.

8. Create Community-managed Open Spaces

Community-managed open spaces could be created by local residents using city-owned vacant land. The Chicago Department of Environment GreenCorps program and the Chicago Botanic Garden offer financial and technical assistance to block clubs and neighborhood organizations interested in developing community open spaces. Once developed, groups can apply to NeighborSpace, a non-profit land trust, to acquire the land from the City to ensure its long-term use as a neighborhood open space.

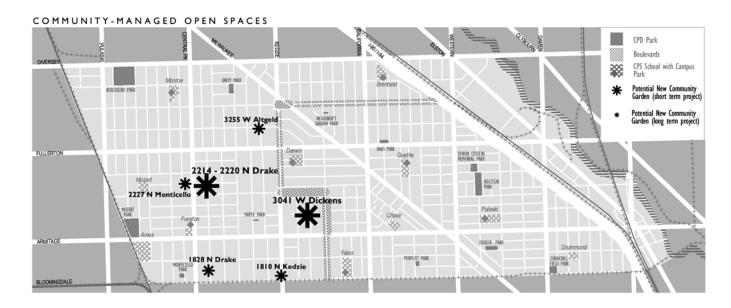
Potential New Open space for short term sites: 0.26 acres

Recommended City-owned sites -

Short Term 3041 W. Dickens Avenue 2214–2220 N. Drake Avenue

Long Term

1810 N. Kedzie Avenue 2227 N. Monticello Avenue 1828 N. Drake Avenue 3255 W. Altgeld Avenue




Next Steps

- For sites listed under short term a group has expressed interest in developing a community managed open space. Information on the programs that offer assistance will continue to be distributed to the interested groups.
- For sites listed under long term no group has expressed an interest to the City to use the land for a community managed open space. Non-profit organizations such as Openlands Project, which works with neighborhood groups to plan for and build small open spaces, could partner with the other greening organizations to try and identify and assist a group in the vicinity of each of the long term sites.

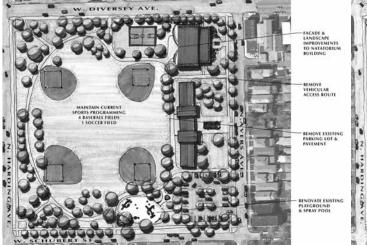
9. Improve Kosciuszko Park

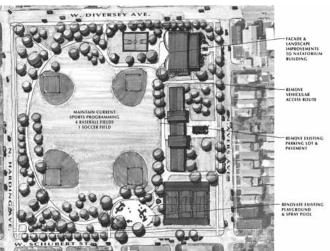
The open space and facilities at Kosciuszko Park could be enhanced in several ways, including the establishment of a designated parking area, improved playground equipment, and improved programming that meets the needs of area residents. The façade of the natatorium could also be upgraded to provide a more inviting atmosphere.

Existing Conditions



Examples of New Design





Next Steps

• Identify funding

10. Improve and Expand Haas Park

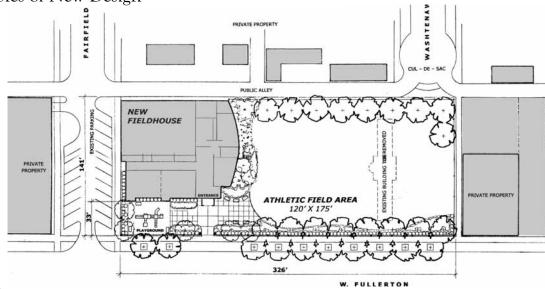
The Park District is currently working on a plan that includes closing Washtenaw Avenue to expand the park, redeveloping the playground and athletic field area, demolishing the existing field house and building a field house with a gym, clubrooms, lockers, and office space. This plan maximizes the amount of green space and provides an improved field house.

POTENTIAL NEW OPEN SPACE: 0.22 acres

Existing Conditions







Next Steps

• Investigate all opportunities to expand the park.

11. Reconfigure Brentano Campus Park

Brentano Campus Park was developed four years ago to provide open space for children attending the school and living nearby. It is already showing signs of overuse. The playground developed as part of the campus park is off the school grounds and not up to current standards. Revisit the design to increase and enhance the open space opportunities. Changes could include replacing the grassy field with artificial turf, moving the teacher parking off site to the playground location and building a playground on the campus grounds, and developing a nature garden in the grounds.

POTENTIAL NEW OPEN SPACE: TBD

Existing Conditions



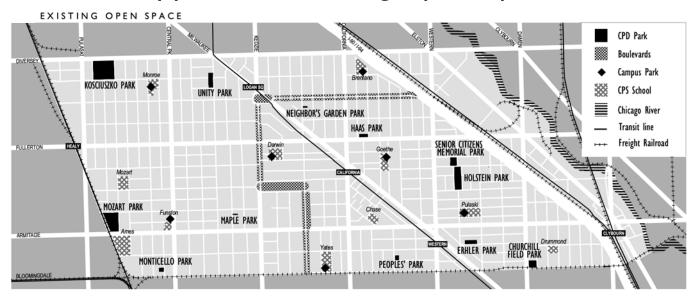
Examples of New Design

Next Steps

• Include upgrades to Brentano School in 2006 Campus Park Program.



Appendix I-Existing Open Space

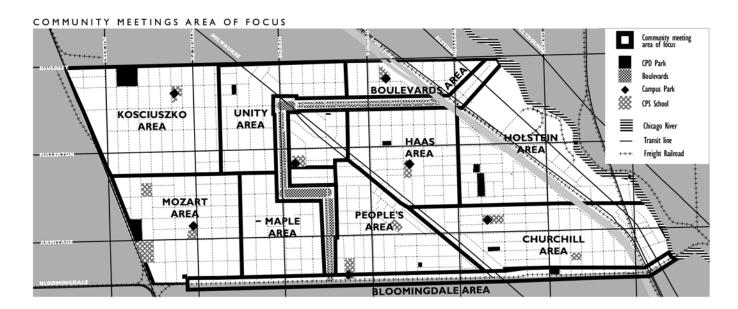


PARK NAME	ADDRESS	ACREAGE
KOSCIUSZKO PARK	2732 N Avers Ave	9.00
HAAS PARK	2402 N Washtenaw Ave	0.83
SENIOR CITIZENS MEMORIAL PARK	2238 N Oakley Ave	1.09
HOLSTEIN PARK	2200 N Oakley Ave	3.28
MOZART PARK	2036 N Avers Ave	4.99
MAPLE PARK	2047 N Spaulding Ave	0.16
ERHLER PARK	2230 W Cortland Ave	0.98
PEOPLES' PARK	2554 W Moffat St	0.38
CHURCHILL FIELD PARK	1825 N Damen Ave	1.39
WALSH PARK	1722 N Ashland Ave	2.14
MONTICELLO PARK	1814 N Monticello Ave	0.42
UNITY PARK	2636 N Kimball Ave	0.94
NEIGHBOR'S GARDEN PARK	2533 N Sacramento Ave	0.15
	TOTAL PARK ACREAGE:	25.74

BOULEVARD SYSTEM OPEN SPACE	LOCATION	ACREAGE
Logan Boulevard	from 2450 W to 3200 W	10.09
Logan Square	Kedzie/Logan blvds	2.42
Kedzie Boulevard	from 2200 N to 2600 N	5.59
Palmer Square	Palmer St./Kedzie & Humboldt blvds	7.91
Humboldt Boulevard	from 1800 N to 2200N	8.21
	Total OS acreage within the boulvards:	34.22

SCHOOL	ADDRESS	ACREAGE
Brentano Math & Science Academy	2723 N Fairfield Ave	0.99
Charles R. Darwin School	3116 W Belden Ave	0.66
Frederick Funston School	2010 N Central Park Ave	1.03
J.W. Von Goethe School	2236 N Rockwell St	1.12
James Monroe School	3651 W Schubert Ave	0.37
Casimir Pulaski Community Academy	2230 W McLean Ave	0.94
Richard Yates Elementary School	1839 N Richmond St	0.92
	Total OS acreage in Campus Parks	6.02

Appendix II-Public Meetings



LOGAN SQUARE OPEN SPACE PLAN - Public Meetings

Approximately 450 community residents were involved in the Logan Square Open Space Forum (12 community meetings)

Area of focus	Date	Audience / Groups	Attendance	Topic
ENTIRE COMMUNITY AREA	11/14/02	Logan Square Community Area residents	Approx. 90 people	. Open space needs and opportunities in Logan Square
BLOOMINGDALE	1/20/03	Logan Square Community Area residents	Approx. 60 people	. Potential transformation of the abandoned Bloomingdale Railroad Line embankment into a Linear Park (design, access points, connections, security) . Open Space opportunities adjacent to the railroad embankment ("Best Use," design)
CHURCHILL PARK AREA	1/28/03	Residents from Churchill Park Sub-area residents (east-south-east of Logan Square Community Area)	Approx. 20 people	. Open Space Needs & Opportunities in Churchill Park Sub-area Best use and design for open space opportunity sites identified by the audience Planning issues, potential design & access points for the section of the Bloomingdale Line located in the sub-area.
MOZART PARK AREA	1/30/03	Residents from Mozart Park Sub-area residents (south-west of Logan Square Community Area)	8 people	. Open Space Needs & Opportunities in Mozart Park Sub-area Best use and design for open space opportunity sites identified by the audience Planning issues, potential design & access points for the section of the Bloomingdale Line located in the sub-area.
BOULEVARDS AREA	2/4/03	Residents from the community area living on the blocks adjacent to the Boulevards	Approx. 30 people	. The Boulevards as an Open Space feature for the neighborhood

Area of focus	Date	Audience / Groups	Attendance	Торіс
PEOPLE'S PARK AREA	2/5/03	Residents from People Park Sub-area residents (South East of Logan Square Community Area)	2 people	. Open Space Needs & Opportunities in People's Park Sub-area Best use and design for open space opportunity sites identified by the audience Planning issues, potential design & access points for the section of the Bloomingdale Linear Park located in the sub-area.
MAPLE PARK AREA	2/6/03	Residents from Maple Park Sub-area residents (south-west of Logan Square Community Area)	3 people	. Open Space Needs & Opportunities in Maple Park Sub-area. . Best use and design for open space opportunity sites identified by the audience.
KOSCIUSZKO PARK AREA	2/11/03	Residents from Kosciuszko Park Sub-area residents (north-west of Logan Square Community Area)	15 people	. Open Space Needs & Opportunities in Kosciuszko Park Sub-area. . Best use and design for open space opportunity sites identified by the audience. . Design issues at Kosciuszko Park.
HOLSTEIN PARK AREA	2/13/03	Residents from Holstein Park Sub-area residents (east of Logan Square Community Area)	12 people	. Open Space Needs & Opportunities in Holstein Park Sub-area Best use and design for open space opportunity sites identified by the audience + IDOT parcels (along expressway) . Design issues at existing parks
HAAS PARK AREA	2/19/03	Residents from Haas Park Sub- area residents (south-east of Logan Square Community Area)	Approx. 30 people	. Neighborhood park opportunities through new property acquisition, reuse of vacant lots and expansion of current parks . River access
UNITY PARK AREA	3/17/03	Residents from Unity Park Sub- area residents (north of Logan Square Community Area)	40 people	. Logan Square design issues - CDOT round-about proposal . CTA site use
ENTIRE COMMUNITY AREA	8/26/03	Logan Square Community Area residents	Approx. 30 people	. Open Space recommendations for the community based on the ideas gathered over the open space forum described above

Appendix III-Public Meetings Attendees List

Name	Organization	Name	Organization
John Aaberg		Nydia Castillo	(Brentano School – Asst. Principal)
Chuck Abraham		David Cedeno	• • • • • • • • • • • • • • • • • • • •
Michael Adreani		Center Portion Gallery	
Ruth Alanis	(Austin Special TR – Program)	Adam Cerars	(Erhler Park Advisory Council)
MaryJo Ali	, , , ,	Lora Chamberlais	, , , , , , , , , , , , , , , , , , , ,
Elis Amil		Bucktown	
Cipriano Ancheta		David Chandler	(Center for Neighborhood Technology)
Brice Anderson		Renee Chester	(Friends of the Parks)
Carl & Jeannie Anderson		Joe Chouonard	(, , , , , , , , , , , , , , , , , , ,
Warren & Lynda Antman		Gilmer Chumpitaz	
Maria Arcos		Payton Chung	(West Town Bike Advisory Council)
Michael Ashfield		Ann Cibulskis	(,
James Audrain		Herman Clark	
Dennis Banning	(LSRA Community Garden)	Patrick Clark	
Nalt & Kay Barnhart	(20.0.) Salasily	Ronald Clarke	
Ben Barron		Bryan Clayton	
Alisa Baum		John Coats	
Deborah Bayly		Hugh Collins	
Rose Becerra	(Logan Square Neighborhood Assoc.)	Vilma Colom	(35th Ward)
Aliza Becker	(Logan oquare recignbornood Assoc.)	Frank Colon	(BCF)
Barbara Becker		Rey Colon	(501)
Steve Beiser		John Concannon	
Teresa Bekker		Thomas & Maribeth Conley	ı
Teresa Bekkez		Edward & Linda Conway	1
Jamie Bender		Robert Copple	
Eva Bergant	(BCO Park)	M. Correa	(Logan Sq. Neighborhood Assoc.)
James Bibel	(DCO Faik)	Juan Cortez	(Logan 34. Neighborhood Assoc.)
Karen Black		Larry Cotter	(2000 N. Christians Black Club)
		Larry Coller Lew Coulson	(2800 N. Christiana Block Club)
Rod Blagojevich	(Millinger Blander Architecture)		(Logan Sq. Pres – EDC)
Richard Blender William Blok	(Wilkinson Blender Architecture) (HAPS)	Christine Crandall	(Logan Ca Library Booding Cardon)
	(HAPS)	Nyria Crespo	(Logan Sq. Library Reading Garden)
Earl Bockenfeld		Joe Crute	
Jennifer Bojanowski		Ramon Cuni	
Cindy Bolchof		Peter Cunningham	
Teo Bolchof		Tom Cunningham	
Bobbie Bolocivch		Kristina del Valle	
Jennifer Bonanaowkski		Israel Diaz, Jr.	
Ray Borja		Ivette Diaz	
he Boulevard Café		Rhessa Diaz	
/irginia Breclaw		Joseph & Catalina DiCara	
Ann Breen-Greco		Mark Diserio	
Bart Brown		Donna Dluzak	(Holstein Park Advisory Committee)
Daisy Brown	(4900 & 5000 Bloomingdale B.C.)	Peggy Doerr	
Finley Brown		Bill Donahue	
Steve Brown		Paula Donato	
Carl Buffalini		Glenna Doose	
Angel Burgos		Terry Dowd	
Iulie Burros		Clara Dragonows	
Michael Burton	(Logan Square Depavers Alliance)	Peter Draper	
Eric Bushonville		Cece Drazek	(EDC of Logan Square)
Amelia Caban		Cindy Drozd	
Jim Cacciacarro		Susan Duffey	
Jeff Cada		Julie Dworuin	
Robert & Carmen Cadiz		Laurene Dye-Colon	
Steve Caig		Alex & Betty Dziubinski	
Flora Calabrese		Ebarvia	
Pat Calabrese		John Edel	
Mary & Keith Campbell		Arthur Edelstein	
Becky Campouerde		Stanley Edwards	

Name	Organization	Nаме	Organization
Edwin Eisendrath		Joe Hendrix	(Logan Sq. Library Reading Garden)
Joann Elam	(Logan Sq. Library Reading Garden)	Gretchen Henninger	(-34 ,
Joann Elan		P.J. Henson	
Betsy Elsaesser	(Logan Square Preservation)	Michael Herman	(St. Sylvester)
Bruce Embrey		Jane Heron	(Kosciuzko Park Advisory Council)
Paul Esling Bryan & Temistocles Espir	20	Roland Heyne Steve Hier	(HAPS)
Hank Estrada	10	Tom Hinkens	(Triangle Sq. Group)
Maurice Farbstein		Chief Hobbs	(mangle 34. droup)
John Farley		Alan Hodges	
Fran & Trudie Fazio		Kristin Hofer	(North Logan Block Club)
Bob Feigenheimer		Kitty	(Hopper)
Nancy Ferguson		Marcy Hutlas	
Jeff Ferrara		Anita Huygelen	10% II 1
Tiffiny & Anthony Flaim		Loan Huynh	(Citylink newspaper)
Emily Flax Carol Fletcher		Louis Isbitz Mike Jackson	
Thomas Flynn		Jerry Jacoba	
Mike Foley		Henning Jacobshagen	
John Foote	(The Boulevard Café)	Lezley Jacobson	
David Foust		Jennifer Janowski	
John Fritchey		John & Candace Jemilo	
Alyssa Fron		Mark Johnson	
Christoher Gagnon		Deloris Jones	(II D A ; 0 ; 1)
Glen & Melanie Gahan Migdalia Galarza	(Neighbors Garden)	Phil Jones Phil & Janice Jones	(Haas Park Advisory Council) (Haas Park Advisory Council)
Gill Galicia	(Neighbors darden)	Steve Kaim	(maas i ark Advisory Council)
Kimvberly Garbacz		Janine Kalemba	
Teresa Garcia	(Kosciuzko Park)	Gene Kaminski	
Larry Garrett	(West Logan Block Club)	Sarah Kaplan	
Marc Gartler		Robert Karal	
Grace Gauss		Michael Kardas	
Beth Goldberg		Jo Keeastra	
Anamari Golf Lucy Gomez-Feliciano	(LSNA)	Jo Keegstra Susan Keeper	(DWPC)
Kristin Gonnella	(LSIVA)	Gin Kilgore	(Pocket Parks not Parking Lots)
Elisabeth Gonzalez	(Chase School)	Timothy Kincaid	(The Organization Of Palmer Square)
George Gonzalez		Kenneth Kirchner	
Hector Gonzalez		Kathleen Klaus	
Nelson Gonzalez	(5	Lisa Knaggs	(BCO)
Raquel Gonzalez	(Brentano School) (Swan Black Club)	Gladys Knobel Tom Knudtson	
Julia Goode Steven Gordon	(Swall black club)	Jeff Knurek	
Thomas Grace		Peter Kohn	
Colleen Greco		Albene Kokocinski	
Susan Gregoire		Judith Krason	
Adam Grzegorczyk		Matthew Kuhl	
Gary Grzeslo		Matthew Kuhl	
Carlos Guevala Jim Gustafson	(Logan Sg. Pres – EDC)	Michelle Lahalih S. Lapman	
Meg Gustgam	(Logan Sq. Pres – EDC)	Stephen Laszkiewicz	
Richard Guzman-Barron		Paula Lee	
Christine Haizel		Corinne Lenz	
Sally Hamann	(East Logan Neighbors)	Paul Levin	
Russ Hanley		Larry Ligas	(Logan Concerned Citizens)
Nancy Hanna		Steve Lipe	(Bucktown Community Org.)
Stacy Harris	(Logan Square Preservation)	Kathryn Lisek	
Bob Harrison Christine Harrison		Jocelyn & Karena Lopez Mark J. Lucht	
John Hastie		Gaig Ludington	
Jonathan Healy		Lula Café	
Martin Heilmann		Brian Lund	
Mark Heller	(Unity Park)	Lisa Madigan	
Ben Helphand	(Center for Neighborhood Technology)	Richard Magill	
Ben Helphaud	(Friends of Bloomingdale Line)	Margit Magnuson	

Name	Organization	Name	Organization
Jane Mahowski	(Unity Park)	John Parizek	(Logan Square Preservation)
Laurie Main		Marilyn Parsons	, 3
Shannon Malik		Scott Payne	
John Mangahas		Rita Pekara	(CAPS – Beautify NE Logan Sq. – North Loga
Margit Manguson		Block Club)	(OA) O Boddiny IVE Logdin oq. IVOI di Logd
Abel Manrique		Amelia Perez	
•			(Coatha Flamonton, Cohool)
Dwight Marroquin		Anthony Perez	(Goethe Elementary School)
Mark Marshall	(0.05)	Rich & Kathie Peterson	/ -
Magdalena Martez	(BCF)	Dina Petrakis	(East Logan Neighbors)
Kelly Martin		Reynes Peyes	(Brentano School, Principal)
Mike Martin		Lisa Phillips	
Sandra Martin		Leah Pieyrusiak	(Citylink newspaper)
Maggie Martina	(BCF)	Don Pitzen	
Lupe Martinez	(Mozart Basketball)	Linda Poleski	(Kosciuzko Park Advisory Council)
Maria Martinez	(,	Clarissa Ponce	(,
Nicole Masse	(Brentano School, Teacher)	Christy Prahl	(Friends of Bloomingdale Trail)
	(Dientano School, Teacher)	•	(Kosciuzko Park)
Theodore Matlak		Monica Prinz	(KOSCIUZKO Park)
Mark Matsona		Progressive Logan Square	
Victor Mattison		E. Puyot	
Terri Mazur		Jose Quiles	
Pat McCann		Brian Quinn	
Marit McCausland		James Raclaw	
Keith McCawley		Richard Radice	
Mourit McCaysland		Kenneth Rainey	(North Logan Block Club)
Mark & Nancy McClelland		Sophia Rainey	(North Logan Block Club)
Mac McCombs	(Logan Triangle)	Freda Ramirz	(North Logan Block Clab)
	(Logan mangle)	Hector Ramos	
Delia McDonough			(00:1.) \ (10.1:1.1.)
Mary McEntee		Ariel Reboyras	(30th Ward Candidate)
John McGovern	(West Town Bike Advisory Council)	Redmoon Theatre	
Denise McIntyre		Paula Reinert	
Jim McNulty		Dana Renay	
James Medd		George Rendon	
Jon Medina		Rey Reyes	
Nicole Merryfield	(Friends of the Parks)	Ellen Reynolds	
Mike Meuris	(Walsh Park)	Christopher Rhodes	
Jane Michalski	(Kosciuzko Park)	Jim Rhodes	
Anne Miller	(NOSCIUZNO I dIN)		
	(14) 1 (1) (1)	Kenneth & Laura Rhodes	
Jeff Miller	(Wabansia & Leavitt)	George Rice	
Ward Miller	(Logan Preservation, Kimball Neighborhood)	Tobiaski Richard	
Cherie & David Mills		Charles Richardson	
Ronit Mitchell		Frank Rinsret	
Heidi Mohl		Pedro Rivera	
Barbara Anne Monson		Felix Robles	
Gretchen Moore	(Logan Square Armitage Chamber of Commerce)	Alfredo Rodriguez	
Rachel & Patrick Moore	, .g	Jesse Rodriguez	
Stan Muniz		Leila Rodriguez	
Noel Munoz		Susan Rodriguez	
		Maria-Teresa Roman	
Tim Murphy	(C		
Tony & Rosemary Murphy	(Cortiand Neighbors)	Rog Roman	
Marcello Navarro		Onix Rosado	
Jeanette Neumiec		Karen Runge	
Gareth Newfield		Mike Russell	
John Norton		Matthew Rybka	
Billy Ocasio (26th Ward)		Rob Sadowsky	
David O'Donnell		Krista Sahakian	
John O'Donnell		Ronald Salemme	
Dan O'Grady		Lauren Salmi	
John O'Hara		Julie Samuels (Openlands	Project)
Kieth & Janet Olson			
		Miguel & Carmen Sanchez	
Hope O'Rell		Leif Sandberg	: 11 = 27
Greg Orlik		Joe Sanders (Friends of Blo	oomingdale Irail)
Dean Ott		Nelcy Santana	
	(Home Owners of Palmer Square)	Luis Santiago	
Kevin Palmer Louise Panike	(Home Owners of Palmer Square) (Haas Park Advisory Council)	Luis Santiago Troadis Satizabal	

Name	Organization	Name	Organization
	CACHINEMION		CHOMNIZATION
Jeffrey Sauer		Laura Weathered	
Karl Schmitt	(Harris Original of Dalma Co.)	Deborah Weisenhaus	
Frank Schneider	(Home Owners of Palmer Square) (HAPS)	Chris Weiss Todd Wictse	(Chicagoland Riguala Endoration)
George Schneider John Schooley	(nars)	Bill Wiechers	(Chicagoland Bicycle Federation)
David Schroeder		Anna Wierzorek	
Eugene Schulter		Michael Wilkinson	(Wilkinson Blender Architecture)
Jan Schultheiss	(Friends of the Bloomingdale Trail)	Jeff Willgale	(Vindinger Biolius) / Wellingstard)
Rebecca Sckrabulis	(onab or and Erooniningaaro mail)	Michael Willis	
Jan Seefeldt		Alex Wilson	(CBF)
Ivan Segarra	(Brentano School)	Beth Wilson	
Ben Seligman		Patricia Wogan	
Steve Shavers		Sharon Woodhouse	
Matt & Amy Shobe		Carol Yasurage	
Alex & Gina Silva			
Ann Simonson			
Matthew Smyczek			
Nelly Smyser-DeLeon	(EDC)		
Nick Snyder Donna Solomon	(EDC)		
Miriam Solon			
Nick Sommers	(Wicker Park Advisory Council)		
Rene Sorenson	(Wicker Fark Advicery Council)		
Steve Sorfman	(CTA)		
Miguel Sotomayor	(30th Ward Candidate)		
Michael Stanek	(LSNA)		
Ron Stein			
Anastasia Stingley			
Russ Stoll			
Michael Sturm			
Janet Surplus			
Howard Switalla Sam Tamburo	(LSRA Community Garden)		
Irene Tangeros	(HAPS)		
Christina Tate	(East Logan Neighbors)		
Allan Terrutty	(Lust Loguii Wolgibols)		
Matt Thompson			
Chris Thuot			
Kim Tipre			
Rebecca Tirado			
Kelly & Christina Toale			
Peter Tortorello			
Erma Tranter	(Friends of the Parks)		
Gloria Trevino			
Andrew Trieger	(Logan Triangle)		
Kathleen Tully Troy Tweiten	(Logan Inangie)		
Jacqui Ulrich			
Vicki Vallarta			
Lorenzo Valles			
Lorraine Vasquez			
Luis Vela			
Gilberto Velez			
Michael Veltri			
Maribel Villegas			
Greg Viti			
Daniel Vo	(PCO Procident Clock Toward ofte)		
Greg Vollan Fikirte Wagaw	(BCO President, Clock Tower Lofts)		
Peter Walker			
Dyahanne Ware			
Mike Warner			
Randy Warren	(Chicagoland Bicycle Federation)		
Carl Wasielcuishi	,,		
Thomas & Frances Wasko			

Acknowledgments

Increasing and Improving Parks in the Logan Square Community Area

Published by:

City of Chicago

Department of Planning and Development

121 N. LaSalle St., Room 1003

Chicago, IL 60602

(312) 744-5528

Available online at www.cityofchicago.org/dpd

Adopted by the Chicago Plan Commission, July 15, 2004

City of Chicago

Richard M. Daley, Mayor

Chicago Department of

Planning and Development

Denise M. Casalino, Commissioner

Danita Childers

Kathleen E. Dickhut

Paula Freeze

Anne Jaluzot

Brenda McKenzie

Jeannie Reinhardt

Peter Strazzabosco

Jack Swenson

Val Zillig

Chicago Park District

Timothy J. Mitchell,

General Superintendent and CEO

Chris Gent

Robert Megquier

Cynthia Moreno

Arnold Randall

Chicago Department of Transportation

Miguel d'Escoto, Commissioner

Ben Gomberg

Donald Grabowski

Luann Hamilton

Tim Later

Beth Meier

Keith Privett

Lee Rivera

Bruce Worthington

Chicago Transit Authority

Carlos Campos

Stephen Dorfman

Peter Fahrenwald

Mary Kramer

Barry Mullen

Dairy Mune

Susan Plassmeyer

Michael Shiffer

Kevin Stanciel

Glenn Zika

Chicago Public Schools

Brentano Math and Science Academy, Reynes Reyes, Principal Charles R. Darwin Elementary School, Graciela Shelley, Principal Chase Elementary School, Elizabeth Gonzales, Principal Wolfgang A. Mozart Elementary School, Luis Losurdo, Principal Richard Yates Elementary School, Harry Randell, Principal

Aldermen

Rey Colon, Alderman, 35th Ward Manuel Flores, Alderman, 1st Ward Theodore Matlak, Alderman, 32nd Ward Billy Ocasio, Alderman, 26th Ward Ariel E. Reboyras, Alderman, 30th Ward Ray Suarez, Alderman, 31st Ward

Consultants

CTE Engineers JJR Smith Group Site Design Group TPAP Jill Riddell

Community Members Attending Planning Meetings

See Appendix III

References

A Greater West Park System, Published by West Chicago Park Commissioners, After the Plans of Jens Jensen, Chicago, MCMXX.

Chicago Park District Land Policies Plan: Guidelines for acquisition and disposition of park land, Chicago Park District, 1990.

Chicago Park District 1993 Parkland Needs Analysis DRAFT, Office of Research and Planning, Hazen Geographic Services.

CitySpace: An Open Space Plan for Chicago, City of Chicago, Chicago Park District, Forest Preserve District of Cook County, January 1998.

Life Along the Boulevards, City of Chicago, Eugene Sawyer, Mayor, Department of Planning, Elizabeth L. Hollander, Commissioner, January, 1989.

Report of the West Chicago Park on the \$10,000,000 Bond Issue, Edited by Tomaz F. Deuther, 1927-1928, West Chicago Park Commissioners, John Dill Robertson, President, Chicago.