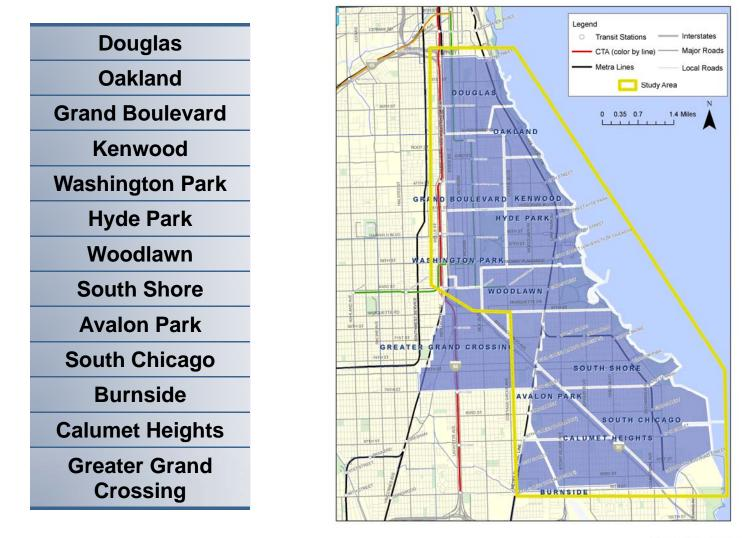
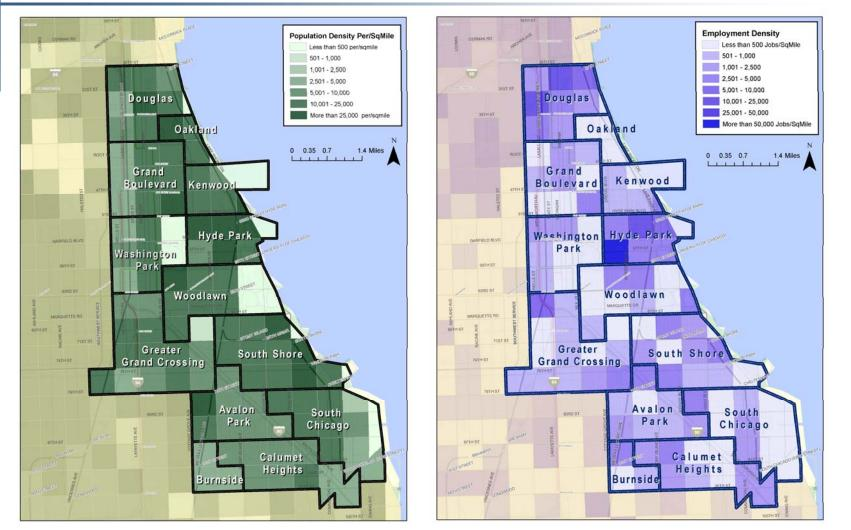
Study Area and Community Areas



Source: City of Chicago Geographic Information System

Population Density & Employment Density 2009



Source: Chicago Metropolitan Agency for Planning (CMAP) 2009 Subzone Socioeconomic Data

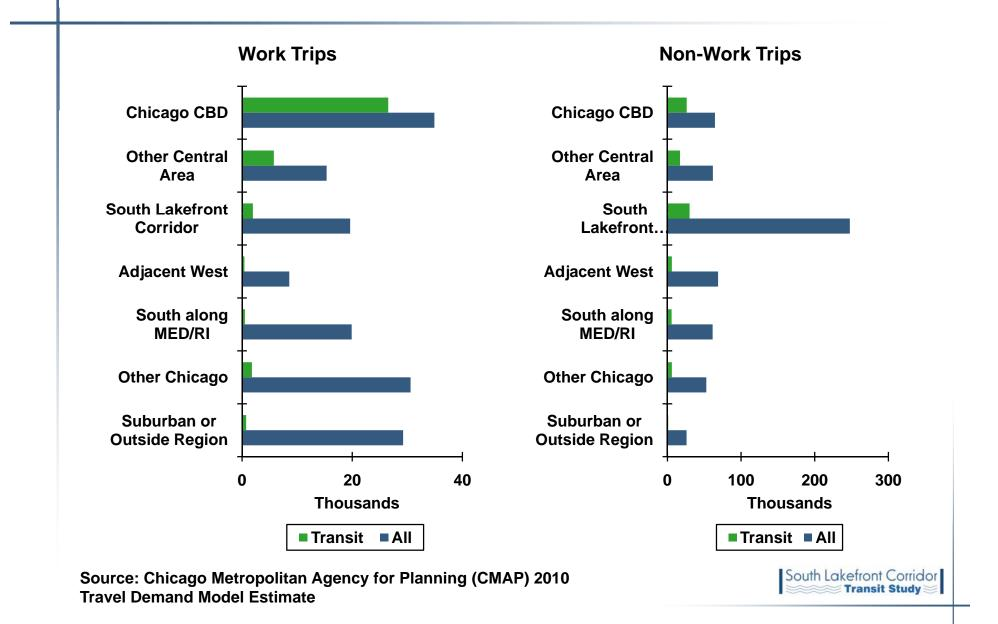
No Vehicle Households 2005-2009

Community	No Vehicle Households	Percent No Vehicle Households	Percent No Vehicle Less than 5 Perce 5.1% - 15.0% 15.1% - 25.0% 25.1% - 33.0% 33.1% - 40.0%
Douglas	3,506	37%	Douglas 33.1% - 40.0% 40.1% - 50.0% 50.1% - 67.0%
Oakland	1,062	48%	Oakland Higher than 67 Pe
Grand Boulevard	3,644	39%	0 0.35 0.7
Kenwood	3,171	34%	Boulevard Kenwood
Washington Park	1,991	45%	SHETAT
Hyde Park	4,249	32%	Washington
Woodlawn	4,036	42%	Park Roman Readed
South Shore	9,116	37%	Woodlawn
Avalon Park	742	18%	MANULETTER
South Chicago	3,767	31%	Greater Grand Crossing South Shore
Burnside	351	29%	Alman Alman
Calumet Heights	904	16%	Avaion South
Greater Grand Crossing	5,091	36%	Avalon South Park Chicago
Study Area	41,630	35%	Calumet Heights and
City of Chicago	272,825	26%	Burnside anie
Six County Region	375,521	13%	South Lakefront C

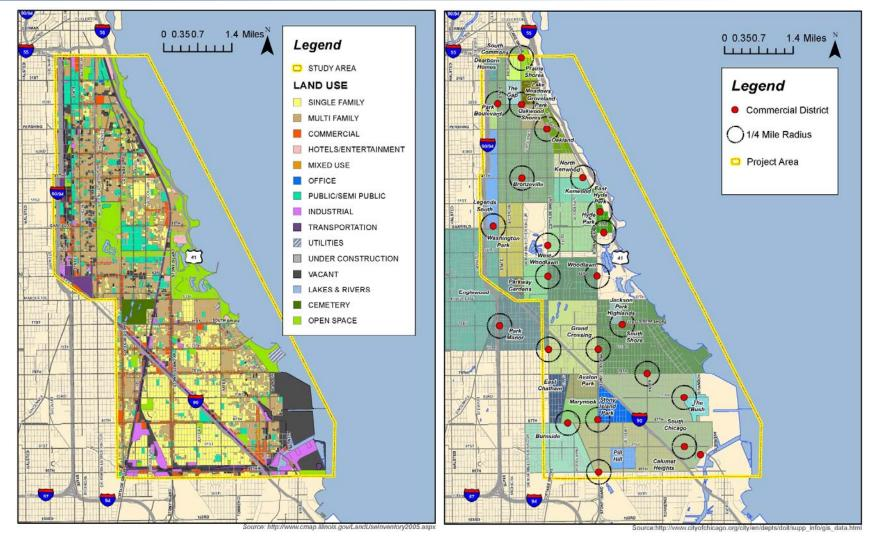
Transit Study

Source: American Community Survey (ACS) 2005-09 Summary Data

Trips From the Study Area



Existing Land Use and Commercial Centers

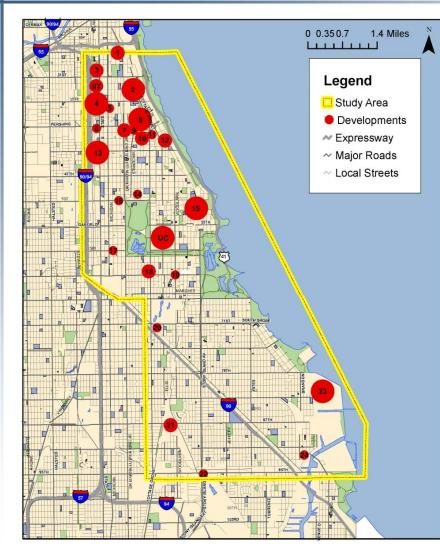


South Lakefront Corridor

Transit Study

Source: Chicago Metropolitan Agency for Planning (CMAP) 2005 Land Use Inventory & City of Chicago Geographic Information System

Study Area Development Projects



Ϋ́	DEVELOPMENTS	DESCRIPTION
1	East Gate Village	300 Condominiums
		40,000 SF Commercial
2 L		400,000 SF of Renovated Retail
		700,000 SF New Commercial
	Lake Meadows Redevelopment	2.000 Rental Units
		5,845 For Sale Units
3	Dearborn Homes	668 Rehad Housing Units
4	Park Boulevard	1,300 Housing Units
5	Metropolis	Historic Building Rehab
6	Pershing Courts	80 Housing Units
7	Paul G Stewart Apartments	Housing Rehab
8 O	· · · · · · · · · · · · · · · · · · ·	3,000 Housing Units Mixed-Use
	Oakwood Shores	Medical Building Arts & Recreation
		Center
		60 Housing Units + Community
	Bronzeville Family Apartments	Center
10	Hearts United/Bouhner Development	217 Units in 44 Buildings
11	Jazz on the Boulevard	137 Housing Units
		490 for Sale Housing Units + Rental
	Lake Park Crescent	Units
13	Legends South	2,650 Housing Units
14	Willard Square	100 Housing Units
14	Willard Oquare	1.1 Million SF Mixed-Use:
	Harper Courts	250,000 SF Commercial/Hotel
15		425 Housing Units
15		150,000 SF Office
		100,000 SF Retail/Parking
16	Cuisine of the African Diaspora	17,000 SF Market
17	St. Edmunds Meadow	56 Rehab Housing Units
18	Grove Parc Place	504 Rehab Housing Units
10	Columbia Pointe	238 Housing Units
19		75,000 SF Community Center/
20	Gary Comer Youth Center & College Prep	45,000 SF Community Center 45,000 SF Charter School
21	Greenwood Place	116,000 SF of Office/Medical
22	Stony Island Plaza	Community Retail Center
22		500 Acres,
		13,575 Housing Units,
23	Lakeside (Formerly USX)	17 million SF of Retail.
		125 Acres of Park + Marina
24	Victory Senior Center	112 Units of Senior Supportive Living
UT	When the least the tensor fit as the selection of the sel	& Community Center
IIT	Illinois Institute of Technology Campus Plan	Various
UC	University of Chicago Campus Plan	Various

Source: Research by Study Team

Transit Network Service and Coverage

- Generally comprehensive geographic coverage throughout daytime hours
- Red Line and key bus routes offer overnight service
- Some coverage gaps found
- Some areas with longer travel times to key destinations
- Separate fare structure and collection methods may inhibit full utilization of services





Transit Study

CTA Bus Coverage

Weekday Peak Periods



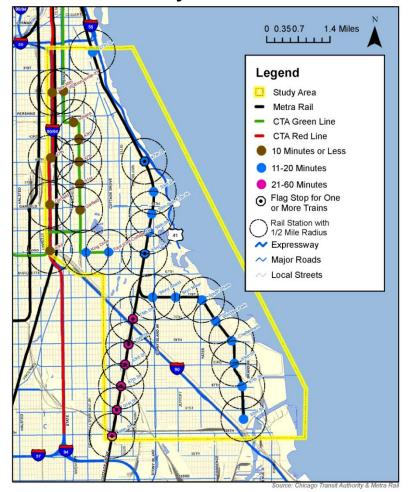
Weekday Midday Periods



Source: Chicago Transit Authority

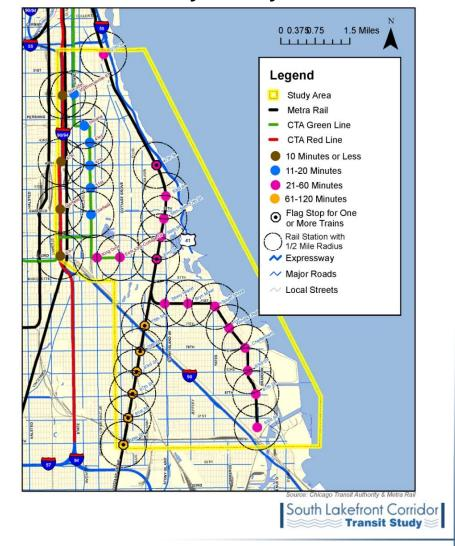
Rail Service Frequency

Weekday Peak Periods



Source: Chicago Transit Authority & Metra Rail

Weekday Midday Periods



Improvement Ideas Offered By PAC Members

Need	Improvement Idea		
Safety	Improve pedestrian safety and comfort along walking routes to stations through policies to improve street conditions such as beautification and business investments		
	 Work with law enforcement and elected officials to improve safety and security at and around rail stations/bus terminals 		
Travel Times	Faster service along the following bus routes: Cottage Grove (#4), State Street (#29), King Drive (#3), 47th Street (#47), 51st Street (#51), 79th Street (restore 79th street express service)		
Key Linkages	Enhance bus service traveling east/west and connecting the Green Line and Red Line stations on 35 th , 47 th and 55 th Streets		
Customer Comfort	 Maintenance and repairs including more frequent cleaning, improved lighting, new paint, and increased seating capacity in the following locations: 		
	✓ Green Line: 43 rd , 47 th , 51 st , and 55 th Street stations		
	✓ Metra Electric Line – Lighting and seating repairs at flag stop stations south of 59 th Street		
	✓ Increase capacity of bus shelters at busy locations		
	 Complement maintenance repairs with pedestrian, bicycle and other enhancements to station access 		
Frequency of Service	 Increase frequency at Metra Electric Main Line Stations south of 59th Street during off peak hours 		
	 Add station on Metra Electric District line at 39th Street 		
Seamless Travel	Create low-cost fare transferability between CTA and Metra		
Knowledge of Services	Provide more accurate and up-to-date bus and rail tracker information.		
	 Increase information options for those without internet access. 		
Economically Viable Neighborhoods	 Improve types of businesses located near rail and bus stations using policy and zoning regulations in all regions of the study area 		

Completed and Ongoing Improvements

- New Rock Island 35th Street Station
- Electric District Stations reconstruction
 - » Completed 55th-56th-57th, 51st -53rd, 47th and new South Chicago branch stations
 - » Planned 59th and 63rd
- New Metra Rail Cars
- Red Line Station Remodeling
- Red Line Track Work
- Green Line Bronzeville Station Repairs
- New CTA Rail Cars and Buses
- Bus Tracker and Train Tracker
- Jeffery Boulevard Bus Rapid Transit



Mode Options

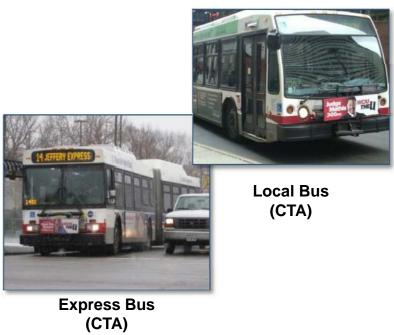
Existing Transit Modes



Commuter Rail (Metra)



Heavy Rail (CTA)



Other Transit Modes



Light Rail Transit



Bus Rapid Transit

Modern Streetcar