

Pullman/Roseland/West Pullman Neighborhood Roundtable



January 26, 2021

Agenda

01 Welcome

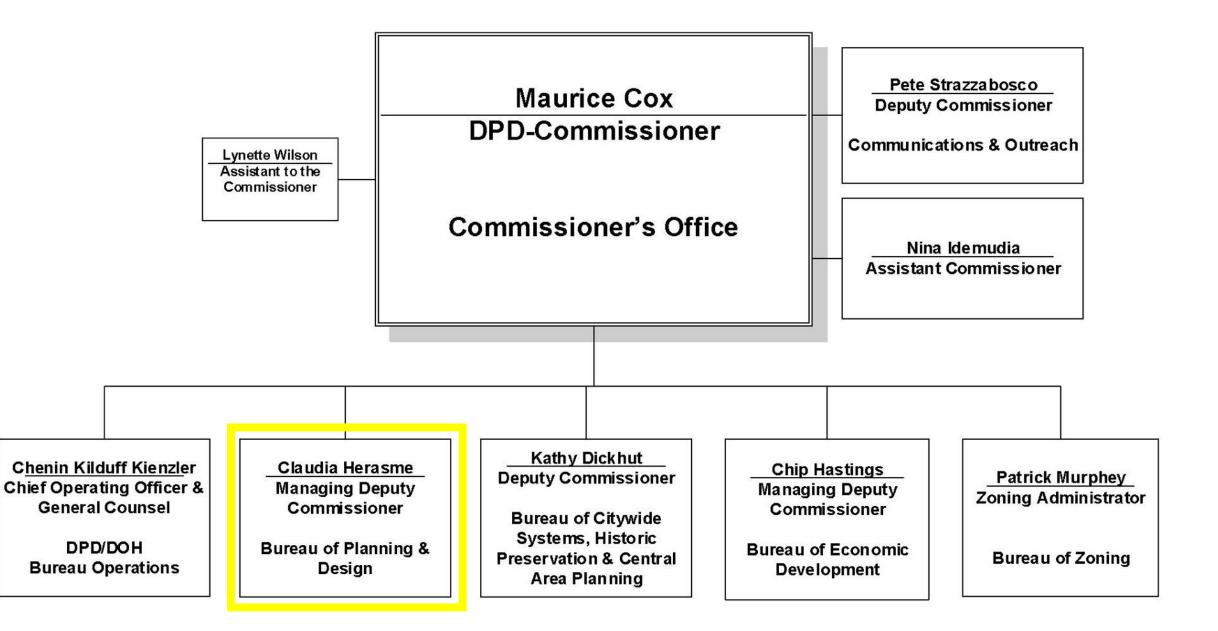
02 General Updates

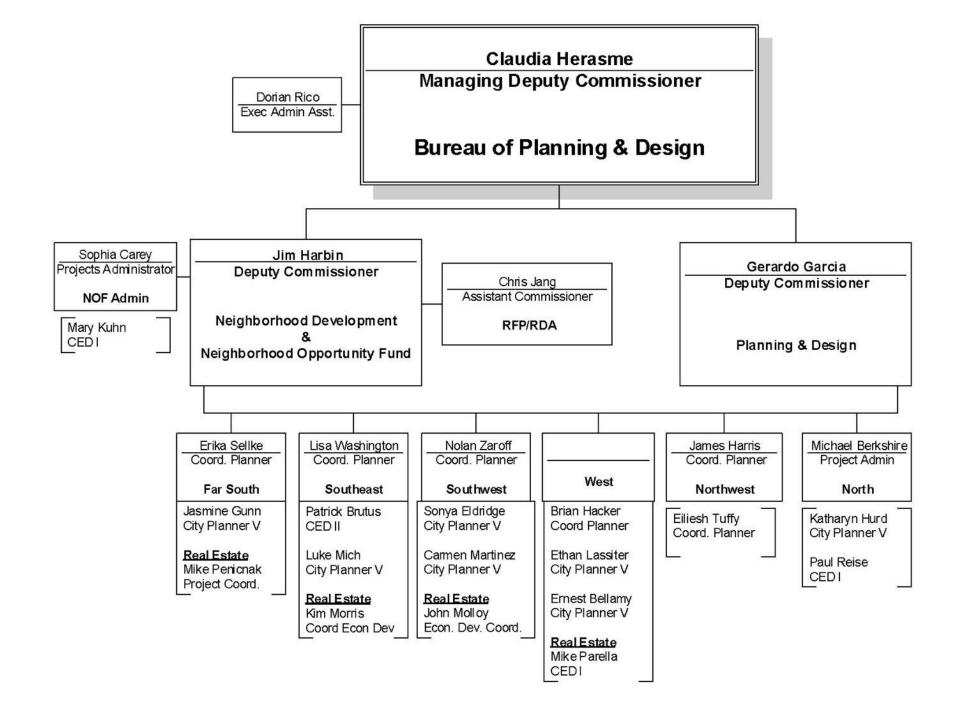
- Deputy Commissioner Claudia Herasme
- Red Line Extension Station Area Workshops
- ISW Year in Review
- 03 Corridor Manager Introductions
- 04 RFP Update
 - Pro-bono Design and Development Team
- 05 Plan Updates
- 06 Open Discussion & Next Steps



General Updates









JOIN US!

CTA Red Line Extension Virtual Station Meetings

The CTA is hosting a series of virtual public meetings to discuss project progress and YOUR VISION for the area around the four proposed stations for the Red Line Extension (RLE) project. Your input as a community member will help determine the needs and priorities for future development around each station area.

130th Street | Wednesday, January 27 (6:00 p.m. – 7:30 p.m.) 111th Street | Tuesday, February 2 (6:00 p.m. – 7:30 p.m.) 103rd Street | Tuesday, February 9 (6:00 p.m. – 7:30 p.m.) Michigan Avenue | Tuesday, February 16 (6:00 p.m. – 7:30 p.m.)

Due to COVID-19 restrictions, these meetings will be conducted virtually via Zoom and broadcasted on Facebook Live.

Registration is required to attend these meetings. Please register at: transitchicago.com/RLE/engage.

Attendees will receive information to join via Zoom or telephone. If you require assistance to register, call us at 1-888-968-7282 at least three [3] days before the meeting you plan to attend.

Each meeting will be broadcasted simultaneously on Facebook Live at facebook.com/CTARedExt.

Presentation audio in Spanish, American Sign Language interpretation and captioning will be available at each meeting for those joining online through Zoom only.

A recording will be posted online after each meeting at transitchicago.com/RLE/whats-new.

For questions about the RLE project, please contact the project team at RedExtension@transitchicago.com.



Share your ideas to inform the Red Line Extension Transit-Supportive Development Plan for a chance to win a **\$50 Visa gift card!** Multiple prizes are available for those who participate by February 7, 2021. Visit transitchicago.com/RLE/engage to earn up to three entries in the sweepstakes by creating an account and completing any of the following activities:

- 1. Fill out the survey (+1 entry)
- 2. Place a pin on the map (+1 entry)
- 3. Add a post to the ideas wall (+1 entry)

Terms and conditions apply. Visit tiny.cc/RLE-promotion for more information.

transitchicago.com/RLE/engage



Upcoming CTA Red Line Extension Virtual Station Meetings

130th Street Wednesday, January 27 6:00 p.m. – 7:30 p.m.

111th Street

Tuesday, February 2 6:00 p.m. – 7:30 p.m.

103rd Street

Tuesday, February 9 6:00 p.m. – 7:30 p.m.

Michigan Avenue

Tuesday, February 16 6:00 p.m. - 7:30 p.m.

Visit transitchicago.com/RLE/engage

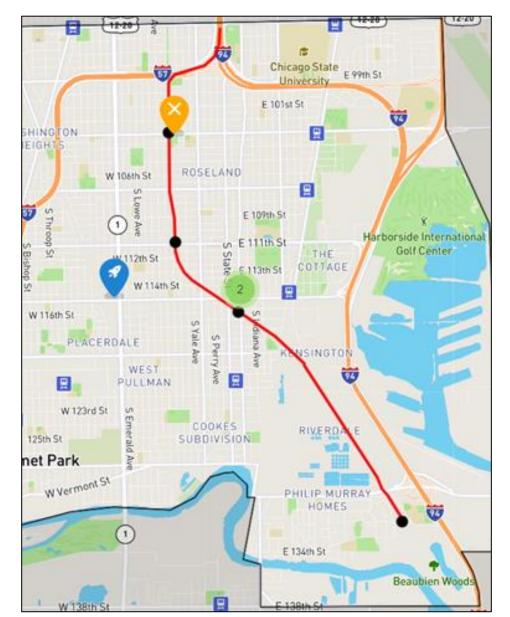
Engagement Site



<image>

Visit transitchicago.com/RLE/engage





INVEST South-West Year in Review

Foundational elements of ISW after the first year:



Process changes & increased community engagement: NOF, Roundtables, TIF, SBIF, City RFPs, etc.



Visible change on/around corridors with coordinated City efforts: over \$70M invested



Private sector & philanthropic commitments to our shared goals: over \$300M committed



INVEST South-West Year in Review

Process

NOF

 Based on community feedback, (a) regularlyscheduled application rounds; (b) expanded Technical Assistance program; (c) select escrow options; (d) free business workshops with BACP; (e) applicant readiness quiz

INVEST S/W Operations

- Dedicated ISW Leads in every department/agency meeting monthly to collaborate on projects on/near corridors (e.g., streetscapes near development sites)
- **Regional Business Centers** launching in ISW neighborhoods to bring City services and professional services support to small business community

Community

Neighborhood Roundtables

• **Monthly meetings** convened for every corridor, including business owners, Aldermen, community organizations to discuss public projects, private projects, RFPs, and more

City RFPs

- Community input-oriented RFP development process, including community visioning sessions and opportunity for Roundtable to review/provide finalist feedback
- Revised RFP evaluation criteria to emphasize community wealth-building and partnerships across developers that represent demographics of communities and build capacity
- Partnership with CAC to develop list of minority and women-run architecture and design firms

Corridor Managers

• Locally-based Corridor Managers being identified for each ISW corridor to identify investment opportunities, liaise with residents about INVEST S/W, and market the corridor based on community needs and feedback



9

INVEST South/West Corridor Managers





• Andrea Reed Executive Director



Sheilah Robinson

Retail Development Coordinator / Roseland SSA #71



Ciere Boatright

Vice President of Real Estate and Inclusion



•Beth Dybala

Director of Economic Development



11



- Local representation "on the ground" is critical to the success of the INVEST South / West program – to better understand communities' sentiments and needs, and to plug the community in closer with the City of Chicago's various departments and agencies
- A unified community voice for activity and investment on the corridor(s) helps the City to be targeted in its resource allocation
 + helps the broader city engage more meaningfully with the neighborhood and its opportunities
- The Corridor Manager role creates a close-knit partnership between the City of Chicago and the community's work and goals





- INVEST South/West program lead by program leads in all City departments and Sister Agencies, and driven by DPD and Mayor's Office / Community Engagement team
- Partner of Corridor Manager organizations

- URBAN MAIN[®]
- Corridor Manager contract partner, on behalf of the City of Chicago
- Organizational support in developing work plans, monitoring & evaluating progress, etc.

- Corridor Manager training partner
- Organization support in neighborhood/corridor marketing efforts, metrics tracking, etc.



13



Next steps:

- 1. Develop work plan
- 2. Outline goals
- 3. Identify metrics to measure progress

Goals (for example):

- 1. Build and maintain a team of engaged Roundtable members
- 2. Bring jobs to the community
- 3. ...



14



INVEST South/West Request for Proposals (RFP)



Draft RFP Timeline





Roseland RFP Team

Chicago Central Action Committee (CCAC)

• Kelly O'Brien – Pro-bono Team Manager

SmithGroup

- Site Planning
- Design Guidelines

Matt Dumich Rana Lee

Sterling Bay

- Market Analysis
- Development Pro Forma





Area Plan Updates



Current/Upcoming Plans



Far South Boundary

- **INVEST S/W Corridors**
- Red Line Extension (RLE)
- RLE Transit-Supported Development Plan
 - **Illinois Port District Master Plan**
 - LISC Quality-of-Life Planning
 - **Roseland Medical District Planning**
 - Historic Preservation Study (Michigan Ave)

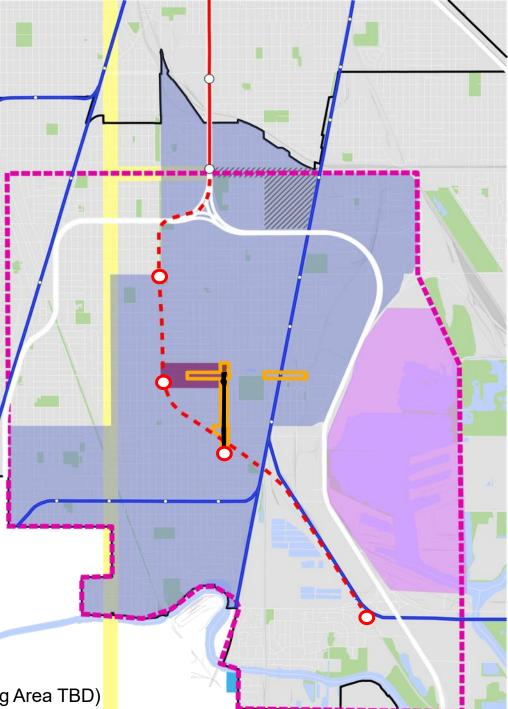


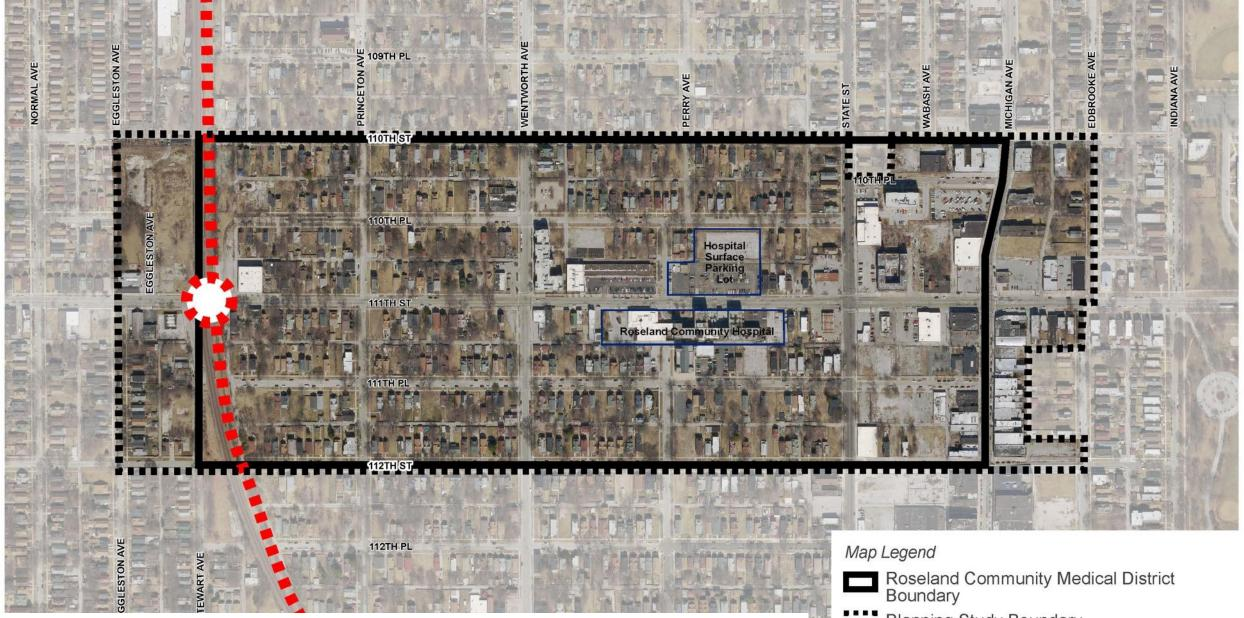
Modern Metra Electric (Station Updates)



Chicago State University Study

*Pullman Porter Museum Social Enterprise - Randolph's Dream (Planning Area TBD)





Roseland Community Medical District Study Boundary Planning Study Boundary

Roseland Community Hospital Properties

CTA Red Line Extension & Station

Open Discussion and Next Steps





01 Continue the RFP discussion with upcoming visioning sessions







<u>Owner</u>

- Red: City of Chicago
- Yellow: Judicial Drive Property Holding LLC
 - Young Chun Nam of McLean, VA

Geography

- 9th Ward, Ald. Anthony Beale
- Roseland/Michigan Avenue TIF
- Roseland community area
- Zoned M1-1 (private) and B1-3 (city)
- Roseland SSA #71



- **1** Former Gately People's Store 12001-15 S. Michigan Ave.
- Total area is 73,358 SF
 - City: 43,813 SF | Private: 29,545 SF
- Taxes Bought by Tax Buyer
- There are various encumbrances/liens



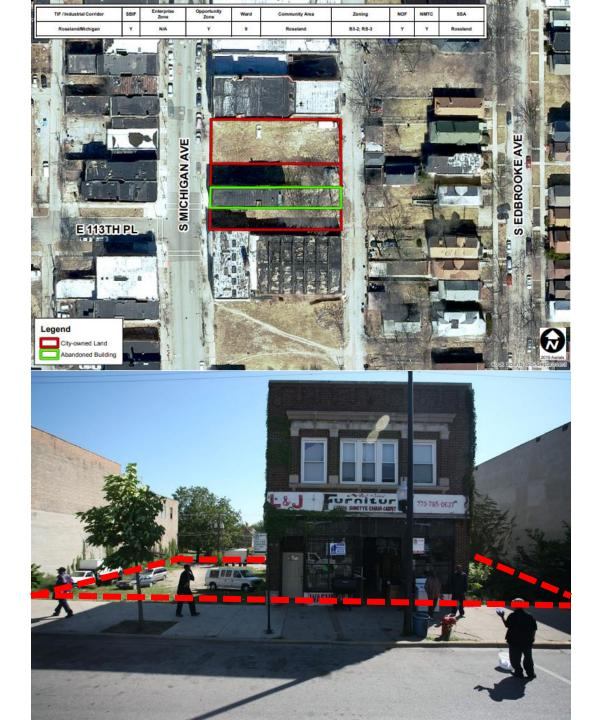


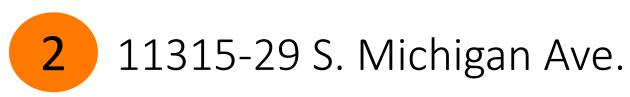
<u>Owner</u>

- Land: City of Chicago
- Building: Jeff Lewis of Loman, ID

Geography

- 9th Ward, Ald. Anthony Beale
- Roseland/Michigan Avenue TIF
- Roseland community area
- Zoned RS-3 and B3-2
- Roseland SSA #71

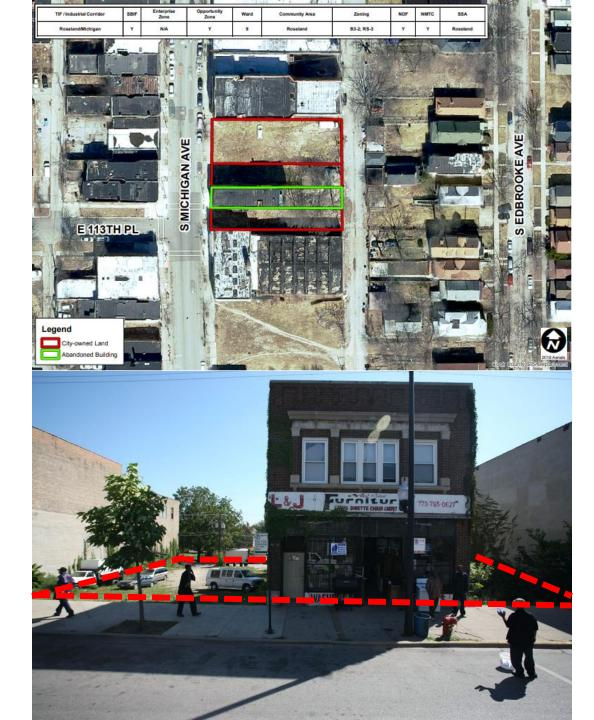




- Land 21,566 SF and Building 4,914 SF
- Taxes are "open" on the private PIN and past forfeit date

Observations

 Private building bisects the City-owned property





<u>Owner</u>

- Candace Professional, Inc.
 - Roderick V. Gardiner of Chicago, IL

Geography

- 9th Ward, Ald. Anthony Beale
- Roseland/Michigan Avenue TIF
- Roseland community area
- Zoned B3-2
- Roseland SSA #71

*Can be combined with adjacent City-owned land







21,919 SF building and 13,677 SF land

Taxes bought by buyer

• Must redeemed by the buyer within next 6 months

Observations

- Adaptive reuse of cultural icon
- Adjacent to City-owned land
- Property is in building court
 - Injunction preventing occupancy in parts of building

*Can be combined with adjacent City-owned land







• 15,430 SF of land

Observations

- Land is adjacent to Roseland Theater
- The land is in the middle of the block
- Land can be incorporated into Roseland Theater redevelopment
- Rezoning likely needed

*Can be combined with adjacent Roseland Theater Building





<u>Owner</u>

• City of Chicago

Geography

- 9th Ward, Ald. Anthony Beale
- Roseland/Michigan Avenue TIF
- Roseland community area
- Zoned B3-2 and C1-3
- Roseland SSA #71





<u>Owner</u>

• City of Chicago

Geography

- 9th Ward, Ald. Anthony Beale
- Roseland/Michigan Avenue TIF
- Roseland community area
- Zoned B3-2 and C1-3
- Roseland SSA #71

