Zoning 101



Department of Planning and Development
Bureau of Zoning

1

Bureau of Zoning

Bureau Overview

Zoning Ordinance Administration

- Review all applications
- Provide recommendations
- · Issue opinions
- Request inspections

Zoning Board of Appeals

- Decides all special use, variation and appeal cases
- All aggrieved parties can appeal to Circuit Court, no city council action
- Meets third Friday of the month

Chicago Plan Commission

- Provides recommendations on all planned developments
- Final review authority for Lakefront Protection Ordinance
- Meets third Thursday of the month

Bureau of Zoning

Bureau Overview

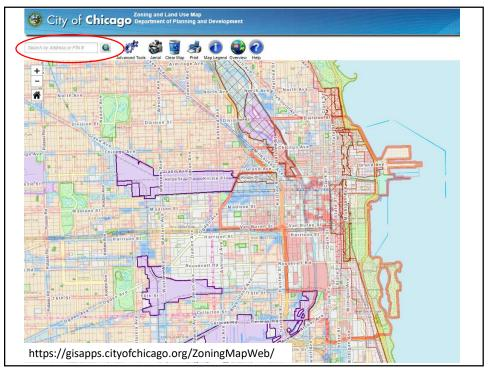
Legislative Functions

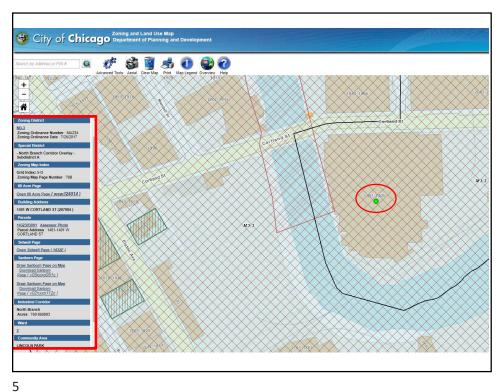
- Committee on Zoning, Landmarks and Building Standards and full City Council
 - Zoning Map Amendments
 - Types I and 2
 - Planned Developments (and associated amendments)
 - Industrial Corridor Map Amendments
 - · Zoning Ordinance text amendments
 - Signage which exceeds 100 sq ft or 24' in height (top of sign)
- Alley Access (6+ spaces)
- Use of Public Way (signage, canopies, café, etc)

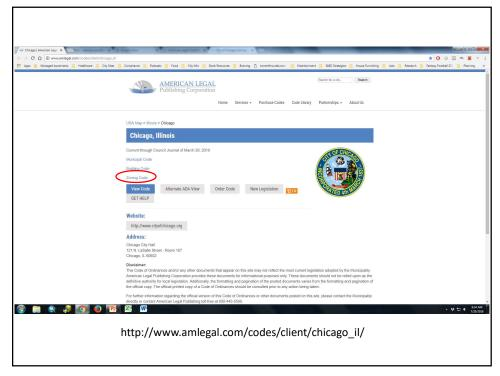
Administrative Authorities

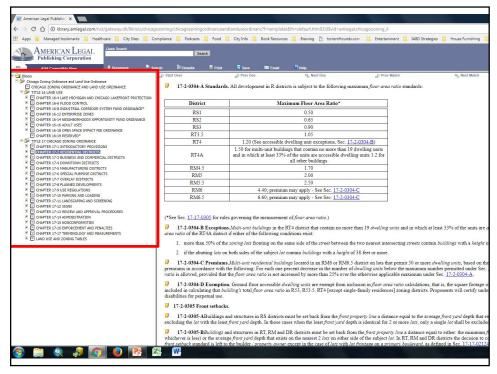
- Administrative Adjustments
 - Notice to adjacent landowners and alderman
- Signage (absent size or height triggers)
- Planned Developments
 - Minor Change
 - Site Plan Approval
- Parking Determinations
- · Advisory Opinion letters
- Certificates of Zoning Certification

3









7

ZONING DISTRICTS

- Establishes land uses and development rights
 - building height, floor area, setbacks, parking, open space & dwelling units
- Example: DX-5
 - DX: Downtown Mixed-Use in this case
 - 5: bulk designation (in this case, the maximum Floor Area Ratio would be 5.0)

FLOOR AREA RATIO

- Floor Area Ratio (FAR) depends on zoning district:
 - B3-3: maximum of 3.0 FAR
 - RM4.5: maximum of 1.70 FAR
- Maximum allowed building bulk
 - Net Site Area (site area minus public way) x by Maximum FAR

9

RESIDENTIAL (R) DISTRICTS

- Intended to create, maintain and promote a variety of housing opportunities
- Nonresidential uses that are compatible with residential neighborhoods are also allowed:
 - Public and Civic Uses (such as religious assembly, daycare, library, parks, public safety services)
 - Commercial: very limited (cemetery, residential support services)
 - Industrial: not allowed

RESIDENTIAL (R) DISTRICTS

- RS, Residential Single-Unit: Detached houses on individual lots and limited two-flats.
- RT, Residential Two-Flat, Townhouse and Multi-Unit: add townhouses and low-density, multi-unit residential buildings.
- RM, Residential Multi-Unit: adds multi-unit residential buildings with moderate- to highdensity.

11

BUSINESS (B) & COMMERCIAL (C) DISTRICTS

- Retail, service and commercial uses that are compatible with the character of existing neighborhoods
 - Residential allowed in all but C3 districts
 - Ground floor residential allowed by-right in B2
 - Public, Civic and Commercial uses allowed
 - Industrial uses are more permissive to C3

BUSINESS (B) DISTRICTS

- B1, Neighborhood Shopping: Broad range of small-scale retail and service uses.
- B2, Neighborhood Mixed-Use: permits ground floor residential by-right.
- B3, Community Shopping: Most permissive retail district; typical physical form is shopping centers or larger buildings.

13

COMMERCIAL (C) DISTRICTS

- C1, Neighborhood Commercial: auto-oriented commercial use types.
- C2, Motor Vehicle-Related Commercial: High intensity business or commercial.
- C3, Commercial, Manufacturing and Employment: Retail, service, commercial and manufacturing uses and a buffer between Mzoned and B, C or R-zoned areas; no residential.

DOWNTOWN (D) DISTRICTS

- "D" zoning districts are intended solely for application within the downtown area; defined boundary
 - Residential: Allowed in all but DS districts; ground floor residential allowed by-right only in DR
 - Public and Civic Uses
 - Commercial is generally not allowed in DR
 - DS is most permissive district for commercial and limited industrial

15

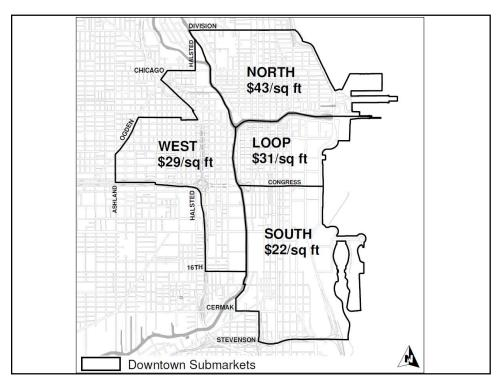
DOWNTOWN (D) DISTRICTS

- DC, Downtown Core: High-intensity office
- DX, Downtown Mixed-Use: Office, commercial, hospitality, public, institutional and residential
- DR, Downtown Residential: Residential and small-scale related commercial uses
- DS, Downtown Service: Commercial and service uses that support other D district uses and area neighborhoods

DOWNTOWN FLOOR AREA BONUS

- Only sites located within the downtown area are eligible for floor area bonuses
 - Bonuses are based on underlying zoning district
 - All projects seeking bonuses must be approved as Planned Developments
 - Minimum of 0.5 bonus FAR must be sought
 - Bonus fee: Cost Per Square Foot x Discount Factor x Bonus Square Feet
 - Neighborhoods Opportunity Fund 80%
 - Citywide Adopt-a-Landmark Fund 10%
 - Local Impact Fund 10%

17



MANUFACTURING (M) DISTRICTS

- Manufacturing, warehousing, wholesale and industrial uses outside the Central Area
 - Residential not permitted except for shelters
 - Public and Civic uses are restricted, allows for day care (not in M3) and open space
 - Commercial also restricted based on entertainment prohibitions and overall size/scope (office, restaurants and retail)
 - Most permissive industrial allowances

19

MANUFACTURING DISTRICTS

- M1, Limited Manufacturing/Business Park: Low-impact manufacturing, wholesaling, warehousing and distribution activities that occur within enclosed buildings
- M2, Light Industry: Moderate-impact manufacturing, storage and industrial uses and activities that can occur outside
- M3, Heavy Industry: High-impact manufacturing and industrial uses, including extractive and waste-related uses

PLANNED DEVELOPMENTS (PDs)

- Planned Development are intended to ensure:
 - Public review of major development proposals
 - Unified planning and development
 - Promote economically beneficial development
 - Ensure appropriate level of amenities
 - Allow flexibility in application use, bulk, and development standards
 - Encourage protection and conservation of natural resources

21

PLANNED DEVELOPMENTS (PDs)

- Allowed Uses:
 - Specific to the proposed development
 - Memorialized in PD statements and ordinance
 - · Based on those of the preceding zoning district
- Thresholds:
 - Mandatory based on unit count, height, use, bonus, etc
 - · Elective if partial thresholds are exceeded
 - Expansions of existing developments

LAKE MICHIGAN AND CHICAGO LAKEFRONT PROTECTION

- Overlay that requires Plan Commission vote
- Parcels having environmental, recreational, cultural, historical, community or aesthetic interests due to their proximity to lakefront
- Water Zone: to state line in Lake Michigan
- Public Use Zone: public open space and public ways which are adjacent to the lake
- Private Use Zone: Include all additional zoning lots included within the district

23

INDUSTRIAL CORRIDOR(S) CONVERSION FEE PULENTON BOTH BEARDS INDUSTRIAL CORRIDOR SYSTEM FEE APPLIES INDUSTRIAL CORRIDORS INDUSTR

INDUSTRIAL CORRIDOR(S) CONVERSION FEE

- Located within the North Branch and Kinzie overlay districts
- Mitigate the loss of industrial land and facilities in conversion areas by generating funds for investment in receiving corridors
- Conversion Fee: Net site area x Industrial site replacement cost (\$49/sf) x Developer's share

25

NORTH BRANCH FLOOR AREA BONUS WEBSTER ARMITAGE NBCO - A OR NO OR NO

NORTH BRANCH FLOOR AREA BONUS

- Sites located within the North Branch overlay district (Sub area A) are eligible
- All projects seeking bonuses must be PDs
- Minimum of 0.5 bonus FAR, maximum of 3.5
- Bonus fee: Cost Per Square Foot x Discount Factor x Bonus Square Feet
- North Branch Corridor Bonus Fund 70%
- Industrial Corridor System Fund 30%

27

ADDITIONAL ZONING CODES

- Special Purpose Districts: Open Space,
 Transportation and Planned Manufacturing
- Overlay Districts: Historic, Special Character, Planning Corridors and Signage