

## River Ecology & Governance Task Force

July 20, 2021 6:00 PM - 7:30 PM

## Agenda

- I. Introduction
- II. Presentation by DPD
  - a. Waste and Recycling Facilities Along the River
  - b. River-related use planning
- III. Lakeshore Recycling
- IV. Discussion

## River Ecology & Governance Task Force

35 years after the first plan for the river the

- City of Chicago
- Chicago Park District
- Forest Preserve District of Cook County
- Metropolitan Water Reclamation District
- US Army Corps of Engineers

Are collaborating on a federal planning initiative to identify areas of the river to rehabilitate.

The Task Force is public engagement forum for the initiative and is taking a system approach to reviewing projects on the river.

























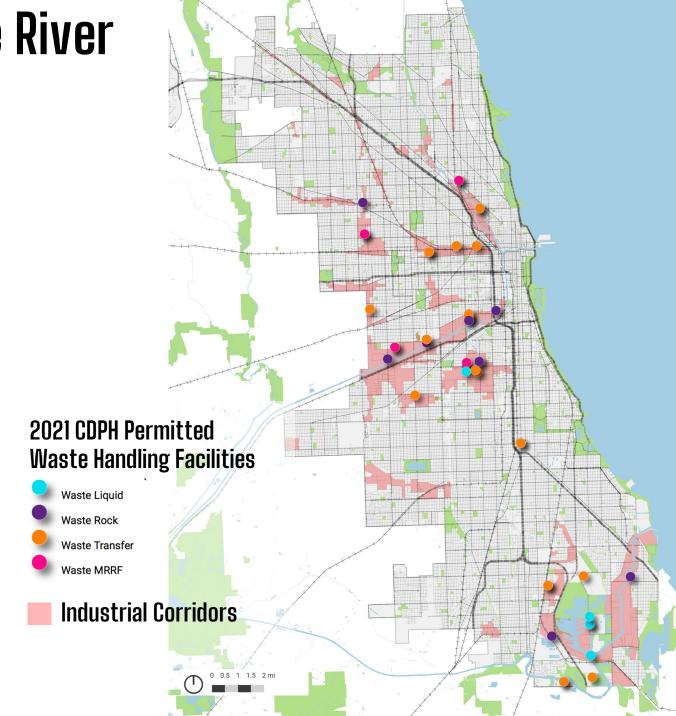


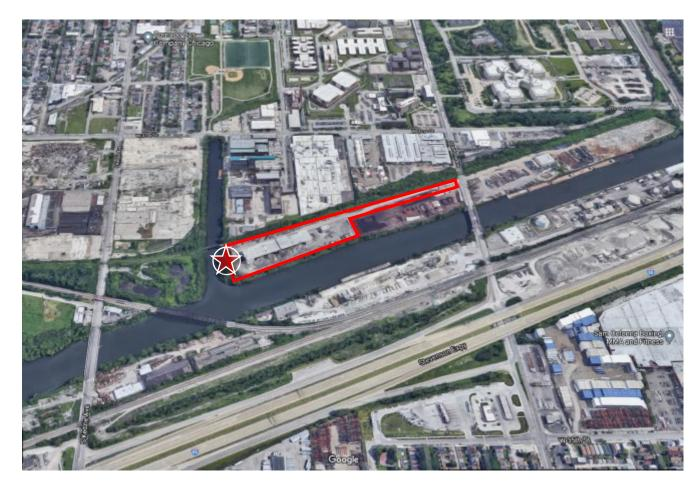




Waste Handling System & the River

- Includes waste handling facilities that:
  - Accept and process garbage and other waste
  - Recycling, re-processable construction / demolition (C/D) materials, and bulk storage facilities.
- Permitted by type of waste and volume
- Mostly located in industrial corridors
- Many located on river or near other transportation infrastructure





## 2021 CDPH Permitted Waste Handling Facilities

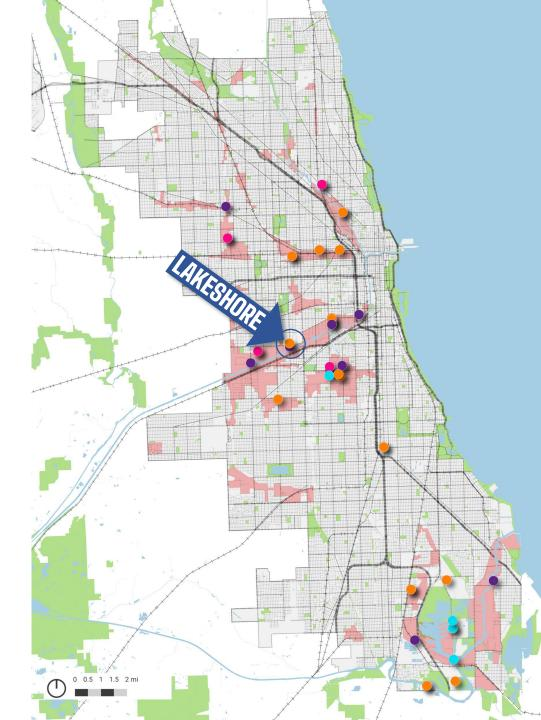


Waste Rock

Waste Transfer

Waste MRRF

Industrial Corridors





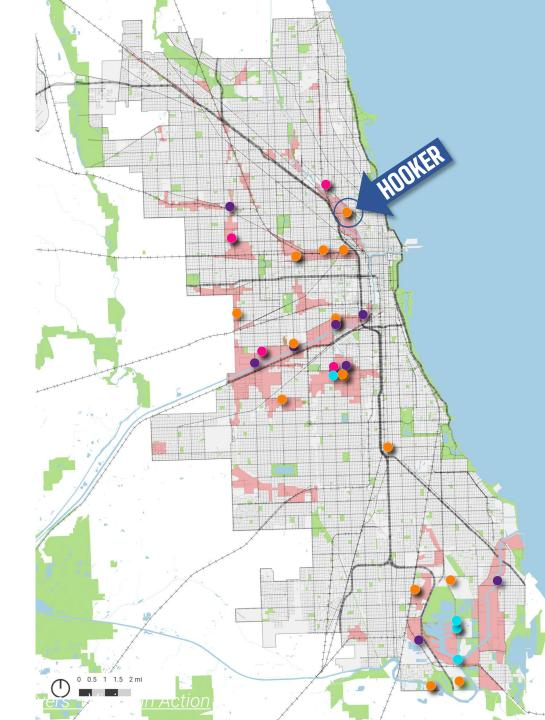
## 2021 CDPH Permitted Waste Handling Facilities

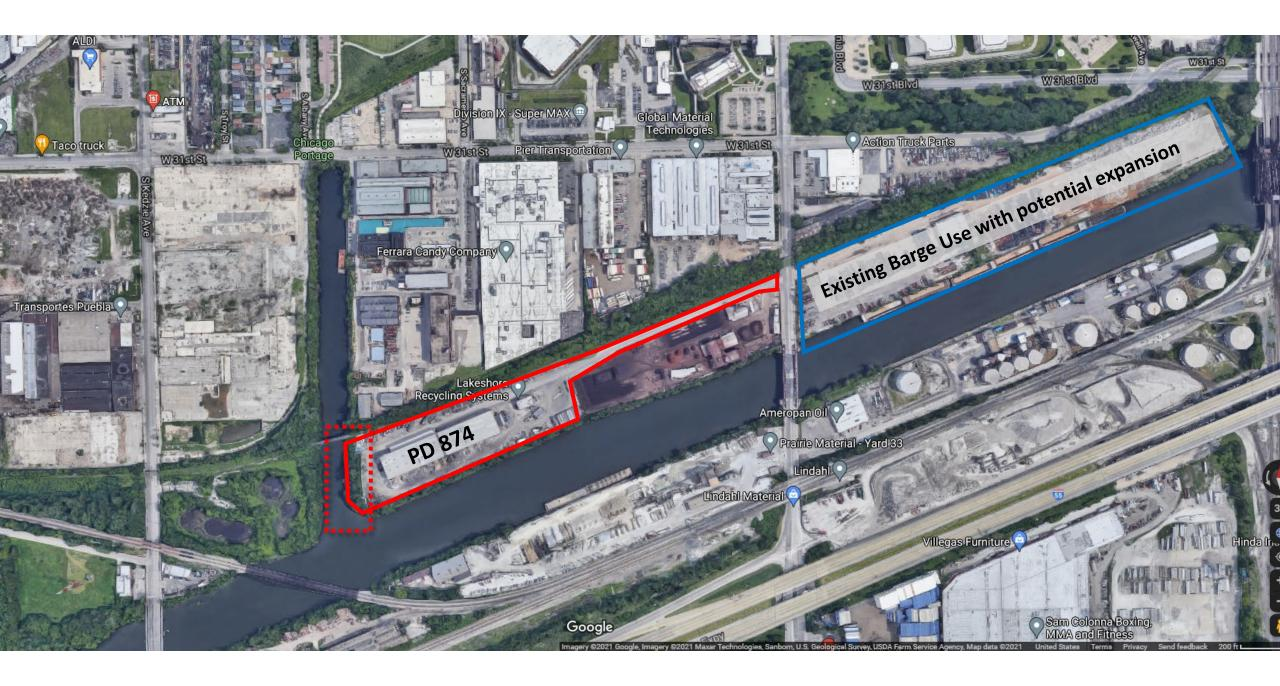
Waste Liquid
Waste Rock

Waste Transfer

Waste MRRF

Industrial Corridors

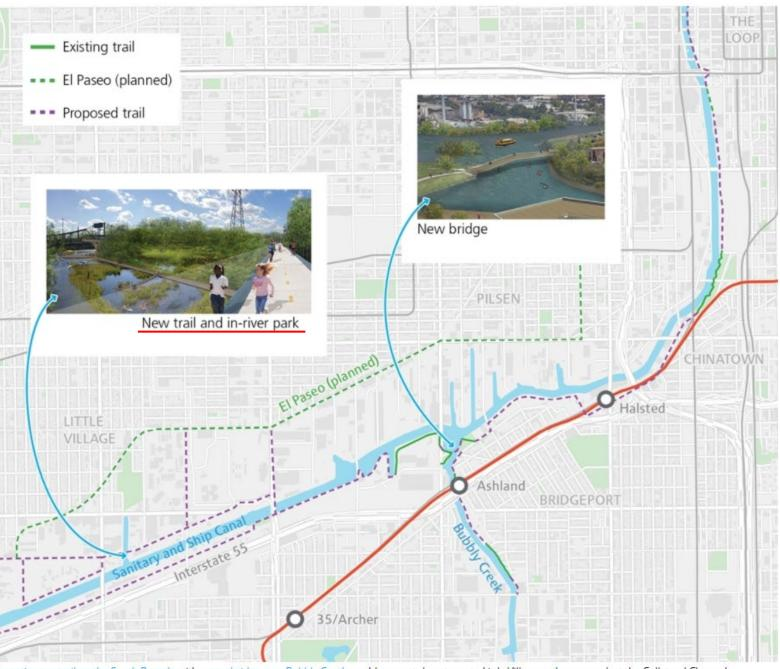






Vision for the Collateral Channel and Sanitary and Ship Canal

#### A CONTINUOUS TRAIL ON THE SOUTH BRANCH



A continuous trail on the South Branch, with a new bridge over Bubbly Creek, could connect downtown to Little Village and a new park at the Collateral Channel.

#### VISION IN ACTION







# Lakeshore Recycling Presentation



CHANNEL AREA:

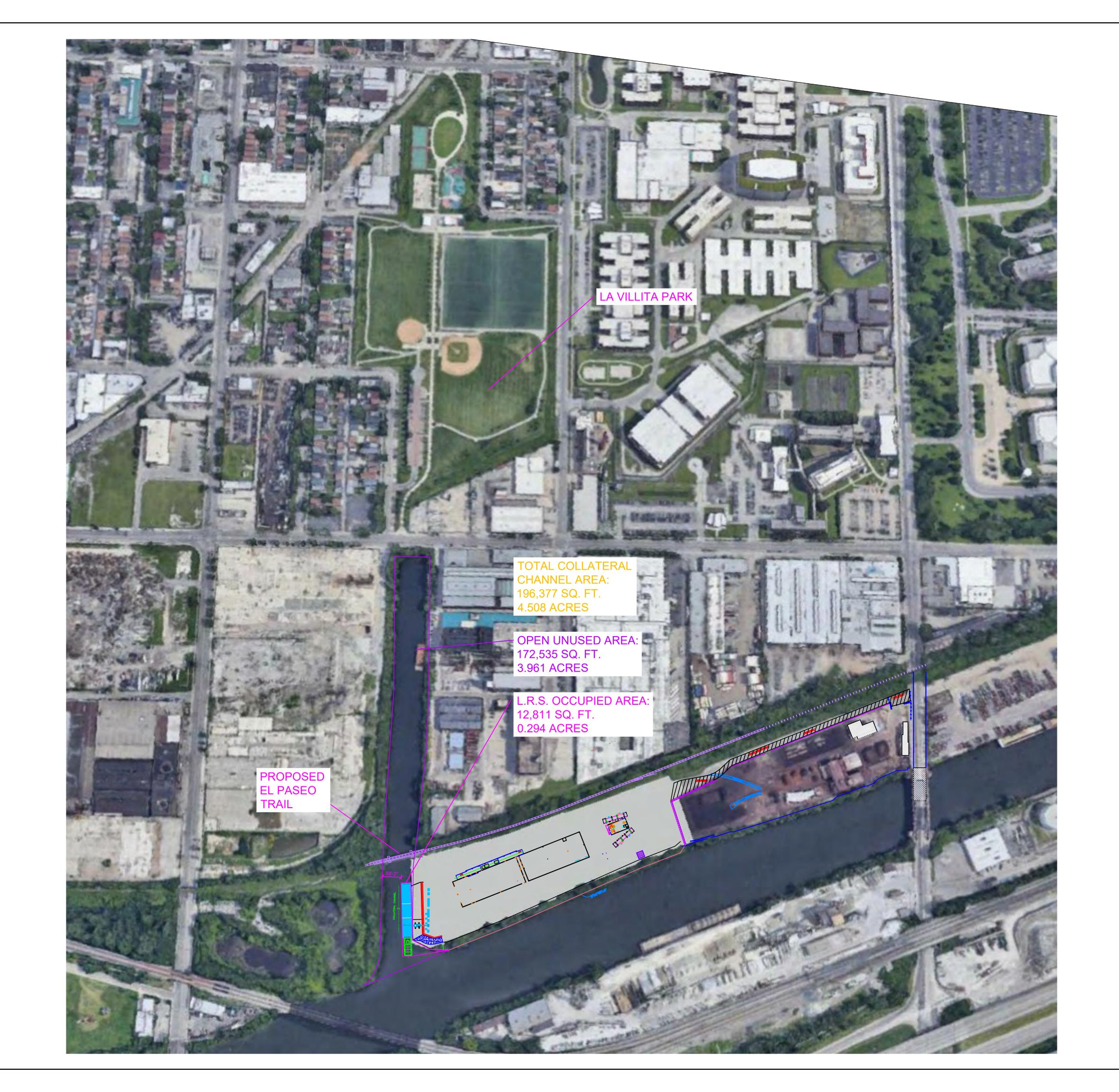


LAKESHORE RECYCLING SYSTEMS 3152 S. CALIFORNIA AVE. CHICAGO, IL 60608	
Revision Record	Sandman, Inc. 19657 W. Sharp Road Elwood, IL 60421 Ph: 312.656.8191
	Prepared for: John Koty
	Date: 2/12/21 Drawing Name:

SANDMAN, INC. HEREBY EXPRESSLY RESERVES
ALL COPYRIGHT AND OTHER PROPERTY RIGHTS
PRESENT WITHIN THESE DOCUMENTS.
REPRODUCTION, SALE, OR ALTERATION OF THESE
DOCUMENTS IN WHOLE, OR A PORTION THEREOF,
SHALL BE PROHIBITED WITHOUT PRIOR WRITTEN

CONSENT OF SANDMAN, INC.





SANDMAN, INC. HEREBY EXPRESSLY RESERVES
ALL COPYRIGHT AND OTHER PROPERTY RIGHTS
PRESENT WITHIN THESE DOCUMENTS.
REPRODUCTION, SALE, OR ALTERATION OF THESE
DOCUMENTS IN WHOLE, OR A PORTION THEREOF,
SHALL BE PROHIBITED WITHOUT PRIOR WRITTEN
CONSENT OF SANDMAN, INC.



# Discussion

### What do you think about this specific project? Fill out Form.

 Do you think Lakeshore Recycling should be able to expand along the Collateral Channel? Why or Why not.

II. The Chicago River Design Guidelines includes menu items to enhance Nature, Recreation and Connectivity. Which of these menu items should be pursued at this site?

# How are administrative processes different than reviews for Planned Developments?

I. What role can stakeholders and residents play with providing input?

II. How should these decisions be handled?

III. What are the factors that need to be considered? Both local and citywide.

IV. How does consistency get embedded within the process?

What are the types of impacts that these facilities have? And how can they be mitigated for the benefit of the community?

## What is the optimal way to have a waste facility on rivers?

I. How should this waste facility expansion engage in riverfront development?

II. What Riverfront Design Guideline menu items should be prioritized, what can be enhanced along the river?