



COMMITTEE ON DESIGN Department of Planning and Development

MORGAN PARK COMMONS 11420 South Halsted

Morgan Park / 34th Ward / Ald. Austin

Developer: Far South Community Development Corporation

Designer: Lamar Johnson Collaborative

Attorneys: Goldstein & McClintock

November 9, 2022



DESIGN NARRATIVE / PROJECT VISION

Vision:

- The 12.06-acre (525,334 square feet) proposed site seeks to demolish its existing 67,000 square foot retail store structure and replace it with:
 - 286-units of affordable and market-rate rental housing and townhomes (150 rentals, 136 townhomes)
 - 18,750 square-feet of retail, and a community center
 - 3-acres of outdoor public space connecting to the Major Taylor Bike Trail

Phase I Goals:

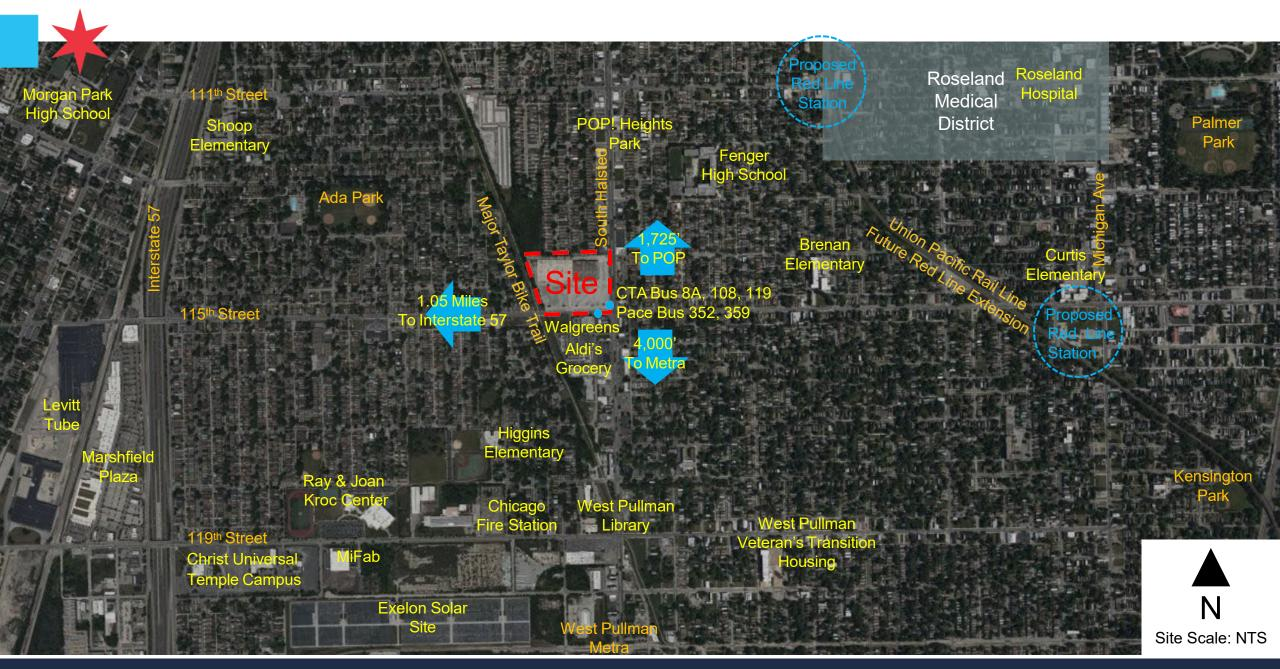
- 12-Acre site preparation and development
- 2-buildings (80 units with ground floor retail)
- 10,000 sf ground floor retail
- 2-gateway plazas (Halsted and 115th Street)
- Pace Pulse Intermodal Station
- Median crosswalk at 114th Place
- 3-acre privately owned public park



COMMUNITY CONCERNS


- Concern 1: Ensure commitment and process for minority contracting opportunities
- Concern 2: Affordability of rental and single-family units
- Concern 3: Increase retail onsite based on the needs of the residents
- Concern 4: Ensuring units are for minority individuals and families
- Concern 5: Safety of residents onsite
- Concern 6: Do not want plan to look like "project housing"







AERIAL VIEW



SITE PHOTO















Neighborhood Design Guidelines

City of Chicago Department of Planning and Development, September 2020

- Considers opportunities for re-purposing existing buildings, rather than building new.
- Provides visual buffers between on-site open spaces and adjacent incompatible land uses and/or views

Phalase Family Services and PSCC LISC Chaugh New Communities Network

GUALITY OF APP PLAN 2021

FAR SOUTH CHICAGO

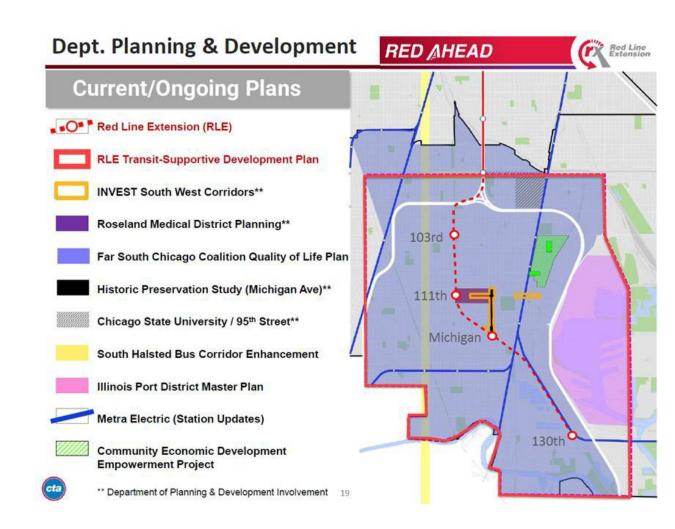
ONE BAND. ONE SOUND.



Quality of Life Plan - Roseland

Local Initiative Support Corporation, September 2021

 Considers community connections and plan for increasing equity and opportunities for residents and businesses on Chicago's far south side neighborhoods.









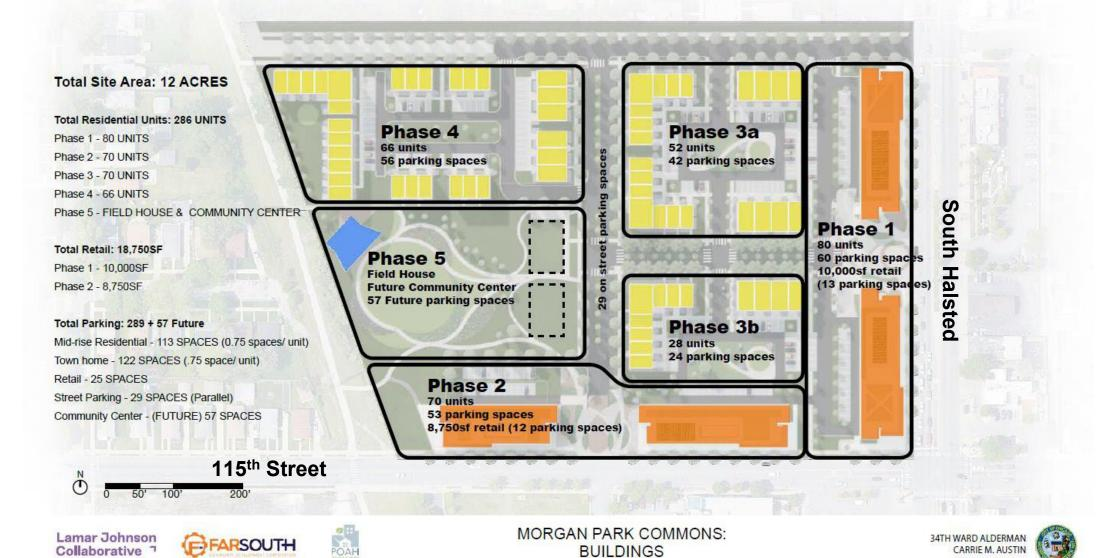
South Halsted Bus Corridor Enhancement Project

Pace Suburban Bus and the Chicago Transit Authority (CTA) are collaborating to improve public transportation along South Halsted Street. They've completed a study to evaluate transit needs and identify improvements to better serve local communities while enhancing connections to the regional transit network.



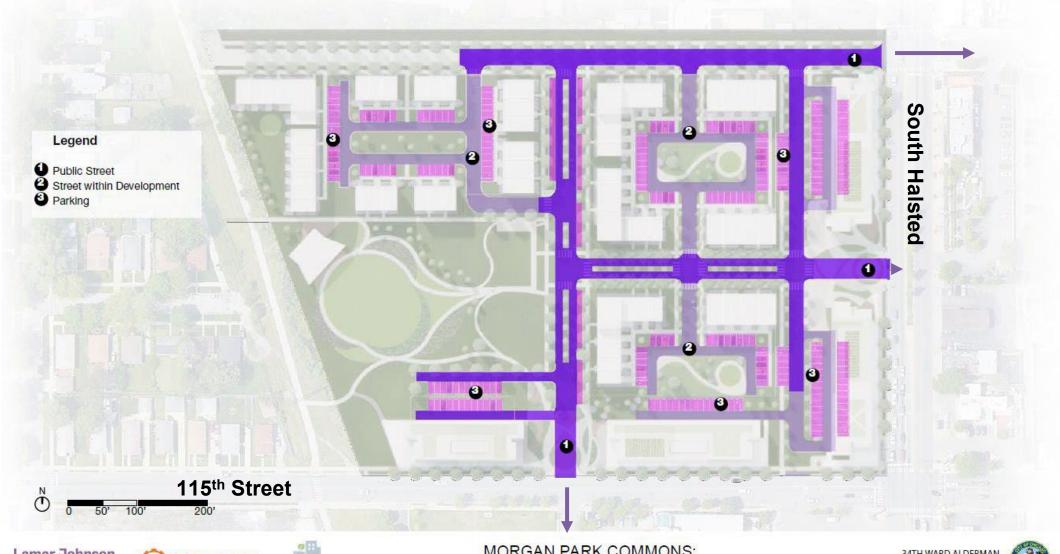










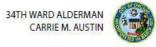


Lamar Johnson Collaborative





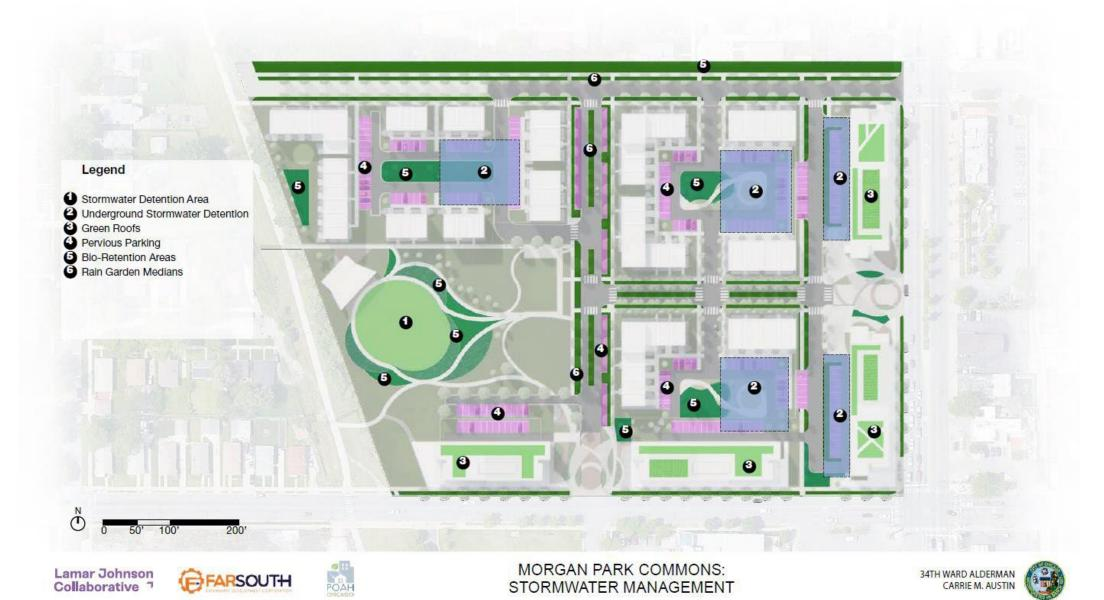
MORGAN PARK COMMONS: CIRCULATION





CIRCULATION















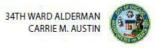


Lamar Johnson Collaborative



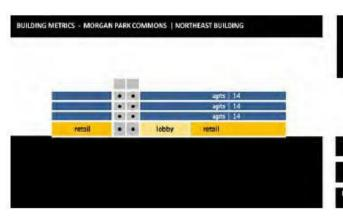


MORGAN PARK COMMONS: SITE PLAN









Level	FL Ht.	Residential RSF												Gross Exterior Area								
		Studio 440 eve. NSF	1 8R 610 avg. NSF	2 BR 885	2 BR corner 950 avc. NSF	Tgtal	subtotal NSF	Retail	Gross Rentable Area	Common Area	2500 E CO	Efficiency GRA/GEA	Balcony	Balcony	Terrace	MEF/BOH	Lowling	Parking spaces	Parking area	Gross Constr. Area	Gross Constr. Area	attributable FAR
Roof	47.01	avg. mar	avg. rear	avg. NSF	eng. Mar	units/flr	Nat		Alca		Alea						_		_	enclosed	-	- 30
9	10.67	3	6	3	2	14	9,850		9,850	1,930	11,780	83.6%	165	- 8	_				_	11,780	11,945	11,780
8	10.67	3	6	3	2	14	9,850		9,850	1,930	11,780	83.6%	165			- 3				11,780	11,945	11,780
7	10.67	3	6	3	2	14	9,850		9,850	1,930	11,780	83,6%	165							11,780	11,945	11,780
1	15.00							7,220	7,220	1,470	8,690	83.1%				325				9,015	9,015	9,015
SUBTOTALS		units	18 units	urvits	LATES	42 units	29,550 NSF	7,220 NSF	36,770 NSF	7,260 GSF	44,030 GSF	83.5%	495 SF	-	SF	kas si	SF	cars	SF	44,355 GSF	44,850 GSF	44,355 GSF
RSF SUBTOTALS		3,960 rsf	10,990 nsf	7,965 rei	5,310 risi	10000000	704 average unit NSF									approximate lot area : 32,950 sf			resulting FAR: recommended FAR:		1.35 1.50	
MIX % SUBTOTALS		21.4%	42.9%	21.4%	14.3%								4									





Triangle Square Apartments – Chicago, Illinois

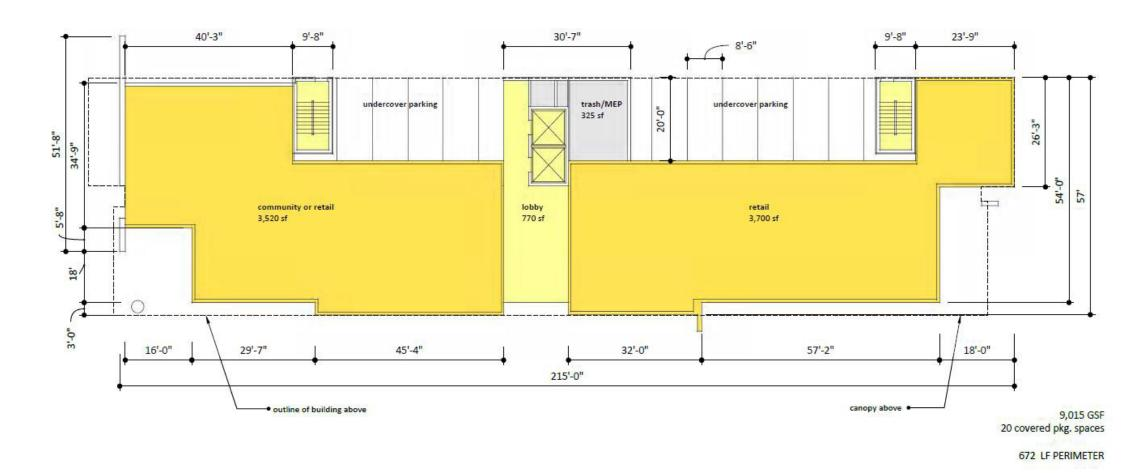
Sunnen Station - Maplewood, Missouri



Park + Regents - Madison, Wisconsin

3831 West Chicago Avenue - Chicago, Illinois

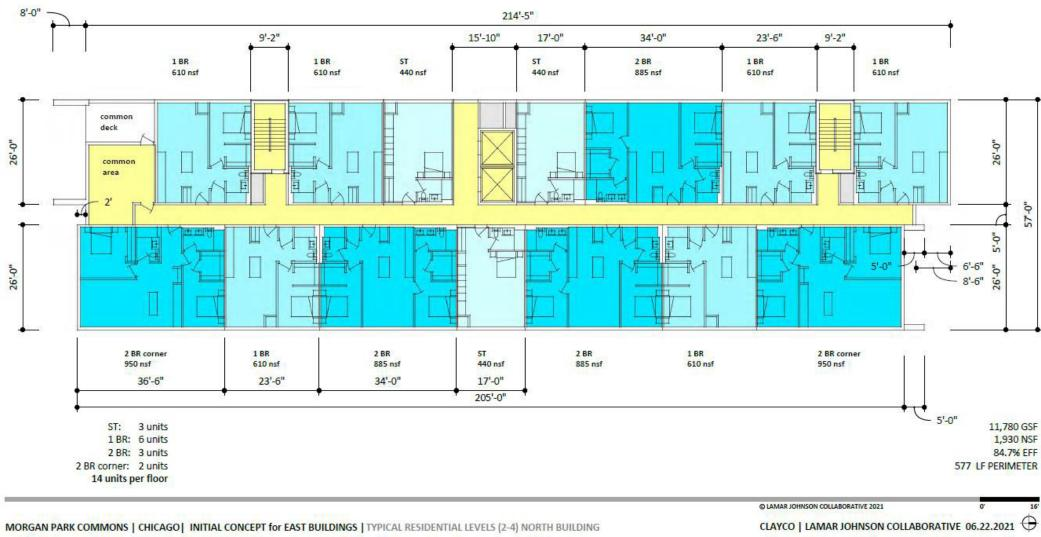




MORGAN PARK COMMONS | CHICAGO | INITIAL CONCEPT for EAST BUILDINGS | GROUND FLOOR NORTH BUILDING

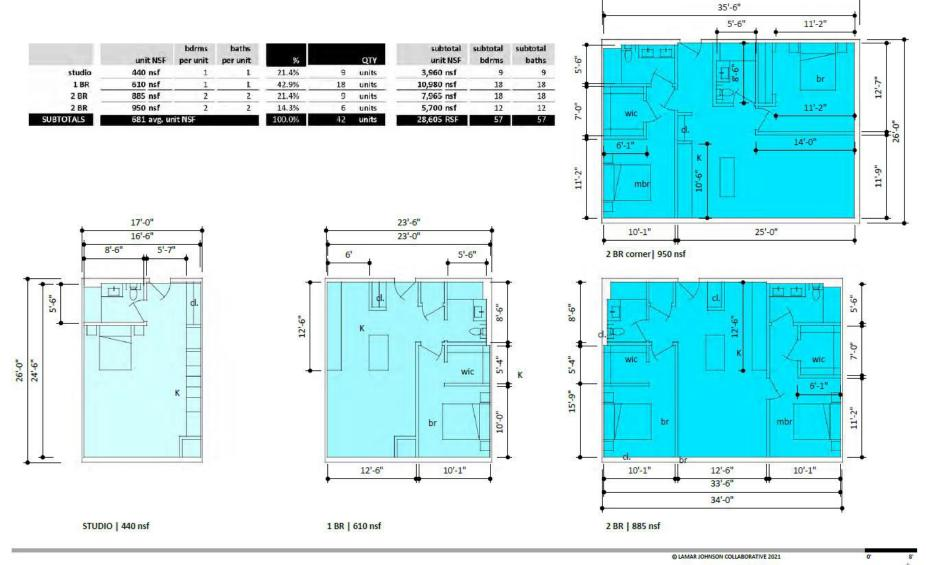
© LAMAR JOHNSON COLLABORATIVE 06.22.2021 CLAYCO | LAMAR JOHNSON COLLABORATIVE 06.22.2021





FLOOR PLANS





MORGAN PARK COMMONS | CHICAGO | INITIAL CONCEPT for EAST BUILDINGS | UNITS

CLAYCO | LAMAR JOHNSON COLLABORATIVE 06.22.2021

36'-6"

FLOOR PLANS 20





MORGAN PARK COMMONS | CHICAGO | INITIAL CONCEPT for EAST BUILDINGS | ELEVATIONS NORTH BUILDING

CLAYCO | LAMAR JOHNSON COLLABORATIVE 06.22.2021





MORGAN PARK COMMONS | CHICAGO | INITIAL CONCEPT for EAST BUILDINGS | ELEVATIONS NORTH BUILDING

CLAYCO | LAMAR JOHNSON COLLABORATIVE 06.22.2021

























COMMITTEE ON DESIGN Department of Planning and Development

11420 South Halsted

Morgan Park / 34th Ward / Ald. Austin

Developer: Far South Community Development Corporation

Designer: Lamar Johnson Collaborative

Attorneys: Goldstein & McClintock

November 9, 2022