

COMMITTEE ON DESIGN Department of Planning and Development

North: 500-520 N. Des Plaines Street / 509 N. Union Street, Chicago, Illinois South: 708-732 W. Hubbard / 456-476 N. Milwaukee / 461-483 N. Milwaukee / 448-470 N. Union / 449-467 N. Union, Chicago, Illinois

July 13, 2022

Near West Side / 27th Ward / Ald. Burnett

Shapack Partners

ODA

DLA Piper



The project is a **mixed-use** development with hotel, residential, office, and retail programs that compliment the existing and surrounding context. The mix of uses allows the project to be diverse and active – creating a vibrant morning, noon, and night neighborhood.

The massing of the project considers the surrounding context and the varying heights among adjacent neighborhoods.

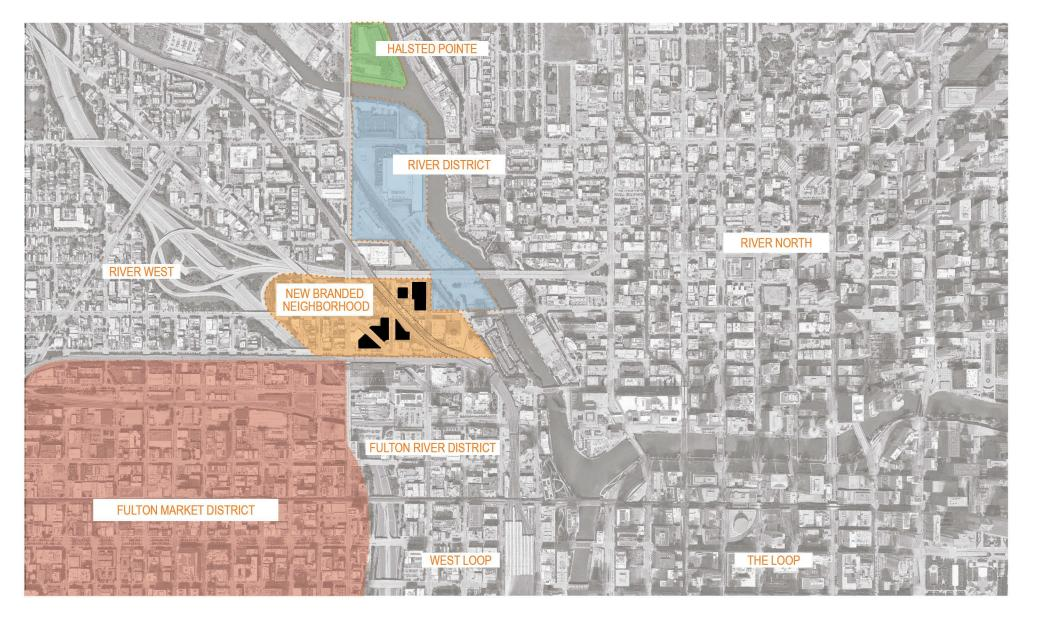
The project places high importance on the pedestrian realm using The Mews, plazas, and pedestrian connectors in order to enhance the public open space and invite pedestrians to experience the different uses and ground floor activation.



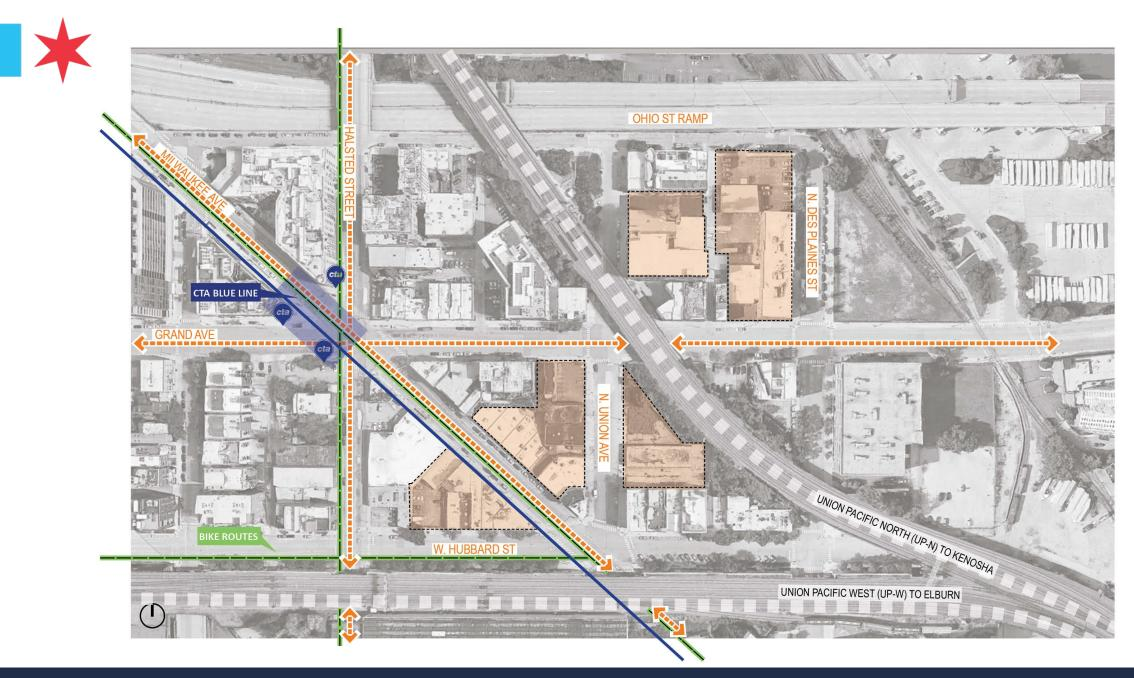
Considerations:

- Quality Materials
- Street Level Activation
- Emphasis on Public Realm
- Complimentary Building Massing
- Pedestrian Connectivity





SITE/CONTEXT ANALYSIS



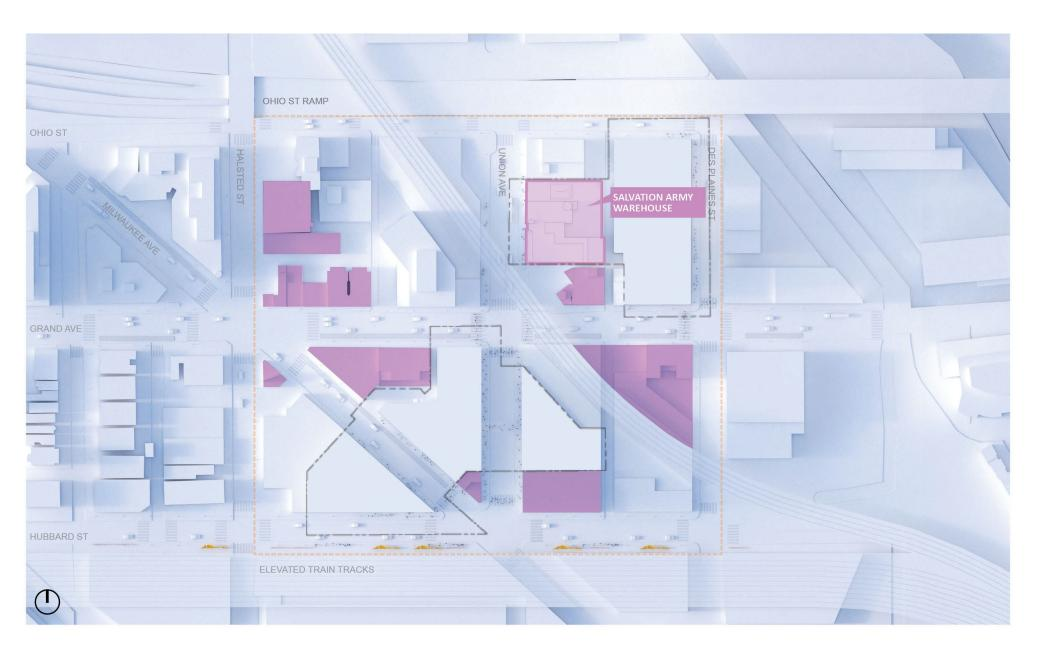
Existing Neighborhood – Neighborhood Circulation





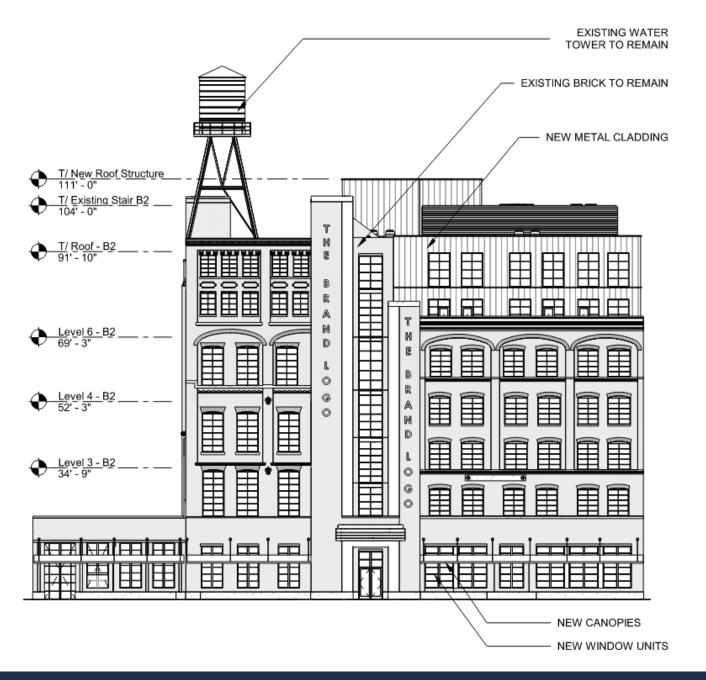
Existing Neighborhood – Character Buildings





Vision Plan – Salvation Army Warehouse

*

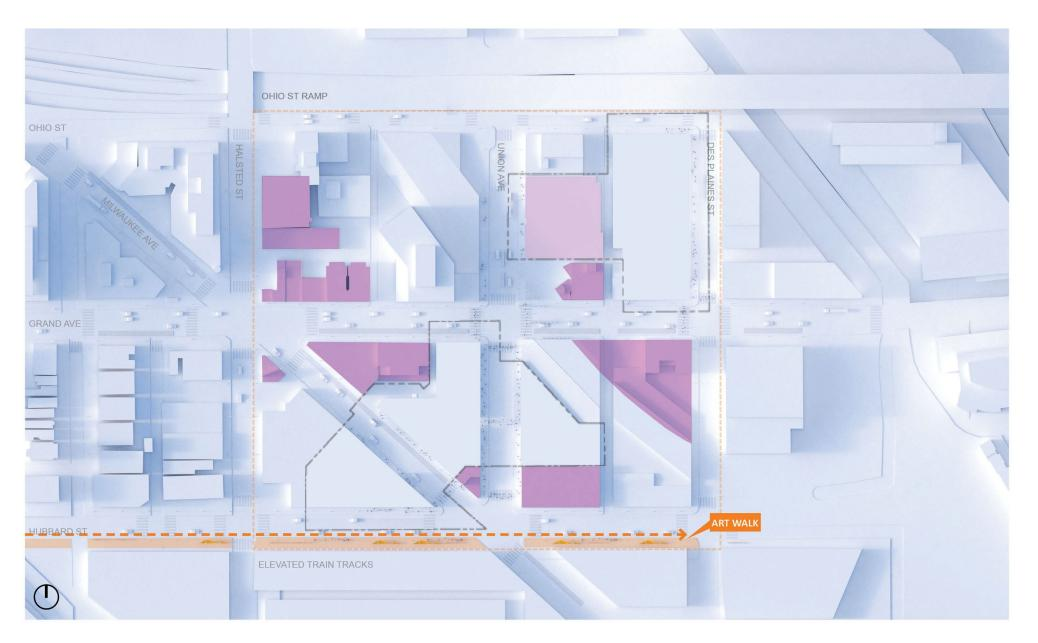


Salvation Army Warehouse Rehabilitation



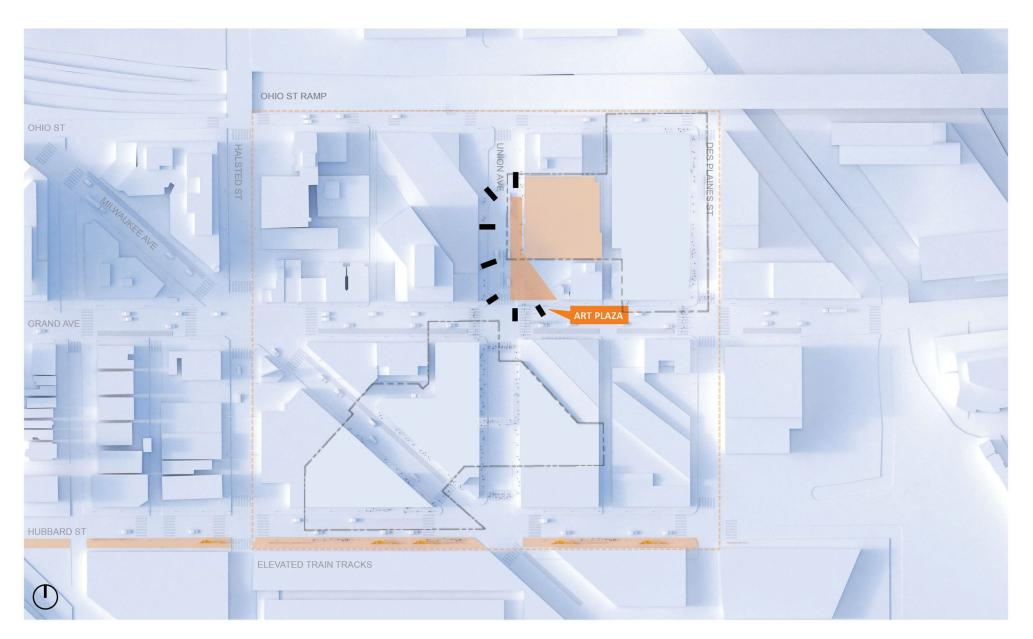
Salvation Army Warehouse Rehabilitation





Vision Plan – Future Art Walk





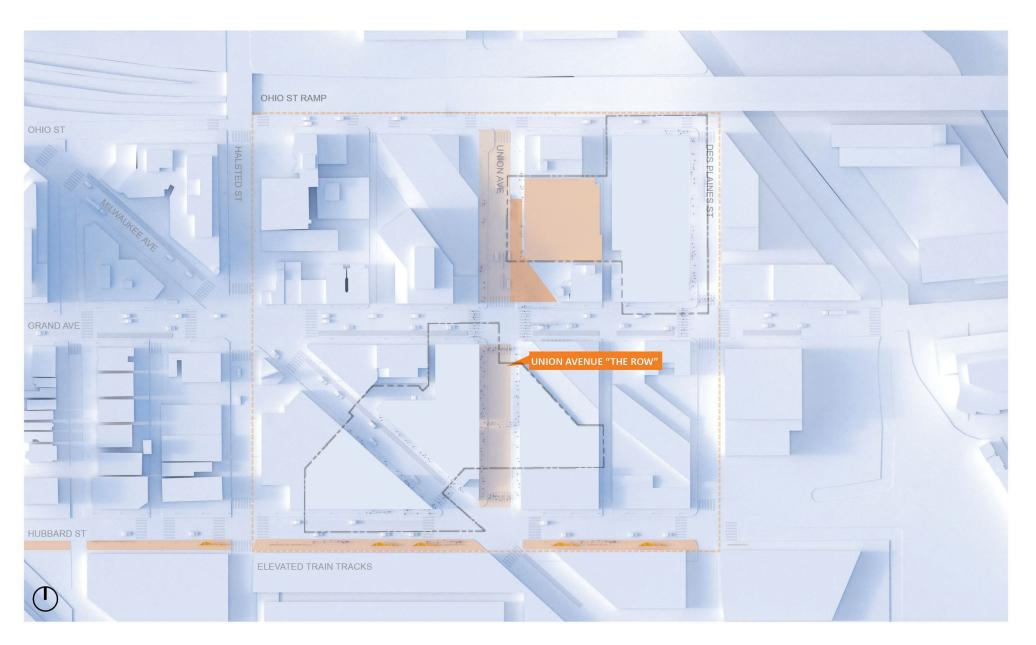
Vision Plan – Art Plaza





Vision Plan – Art Plaza





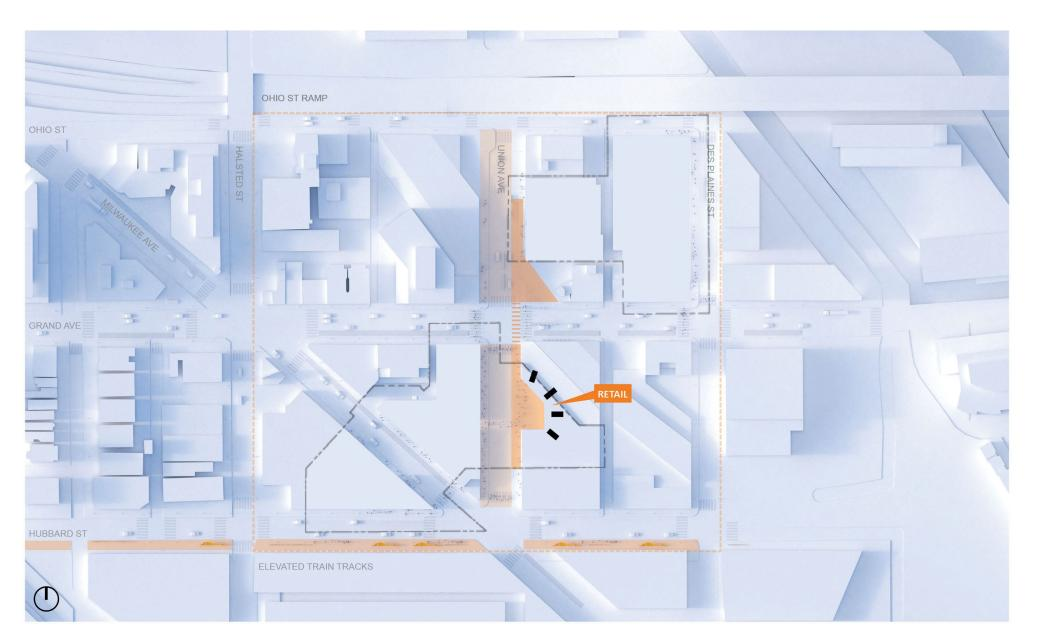
Vision Plan – Union Avenue "The Row"

*



Vision Plan – Union Avenue "The Row"





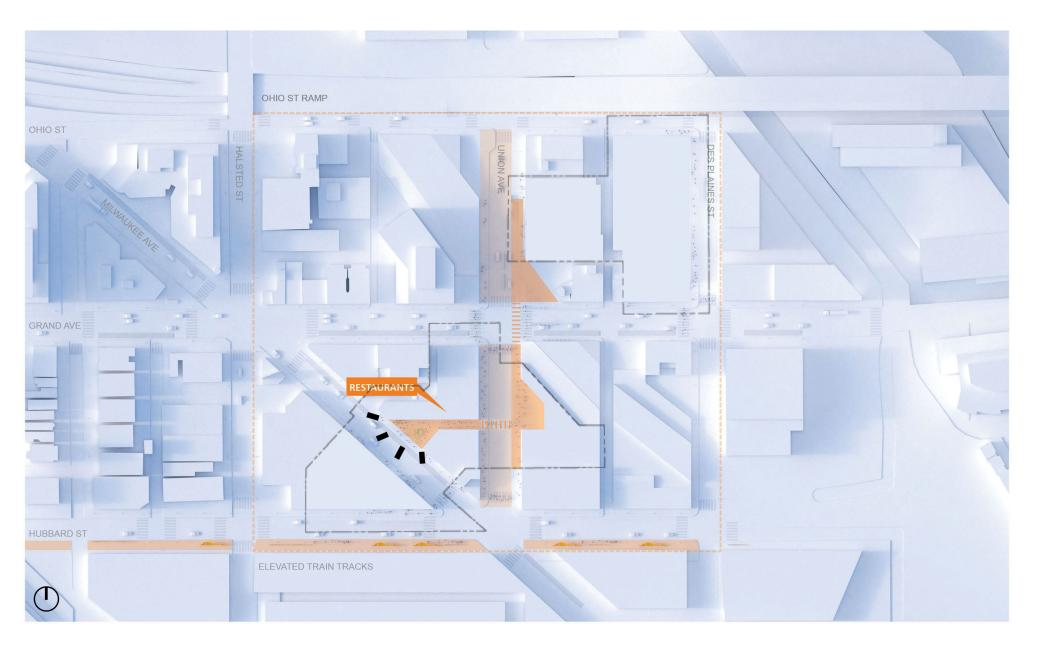
Vision Plan – Block C Retail Plaza






Vision Plan – Block C Retail Plaza





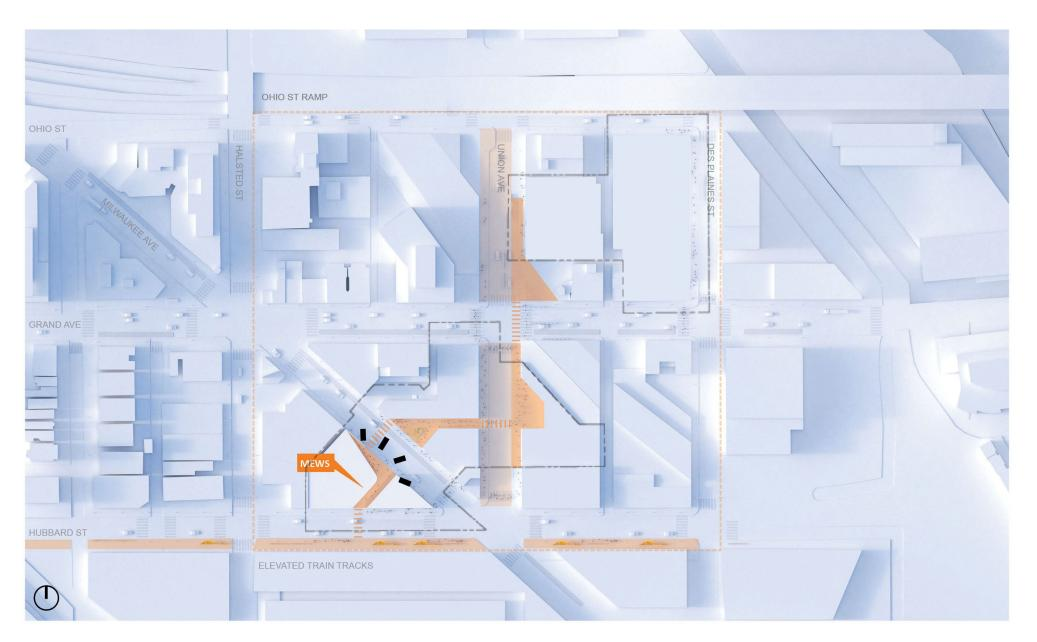
Vision Plan – Block B Restaurants





Vision Plan – Block B Restaurants





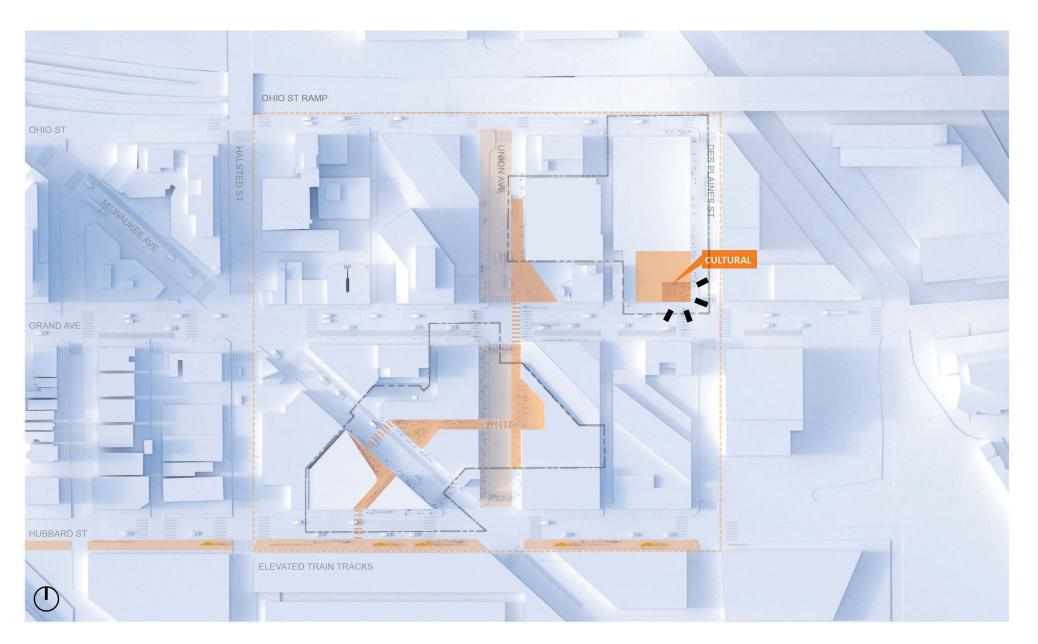
Vision Plan – Block A Mews





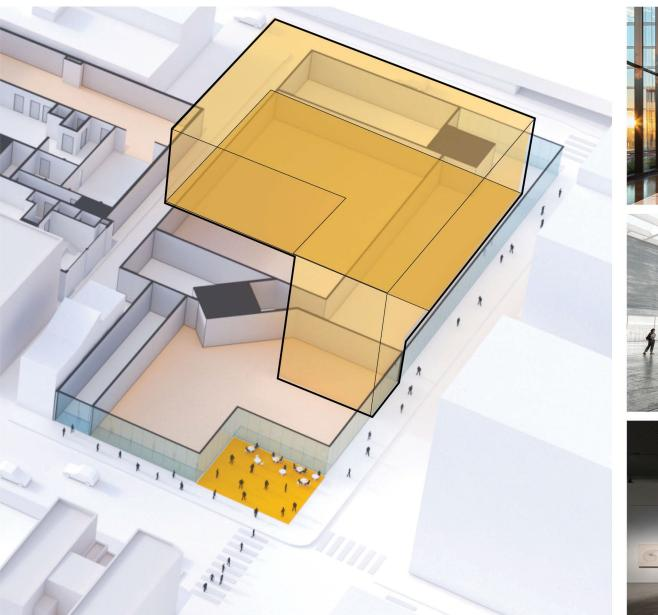
Vision Plan – Block A Mews





Vision Plan – Block G Cultural

*



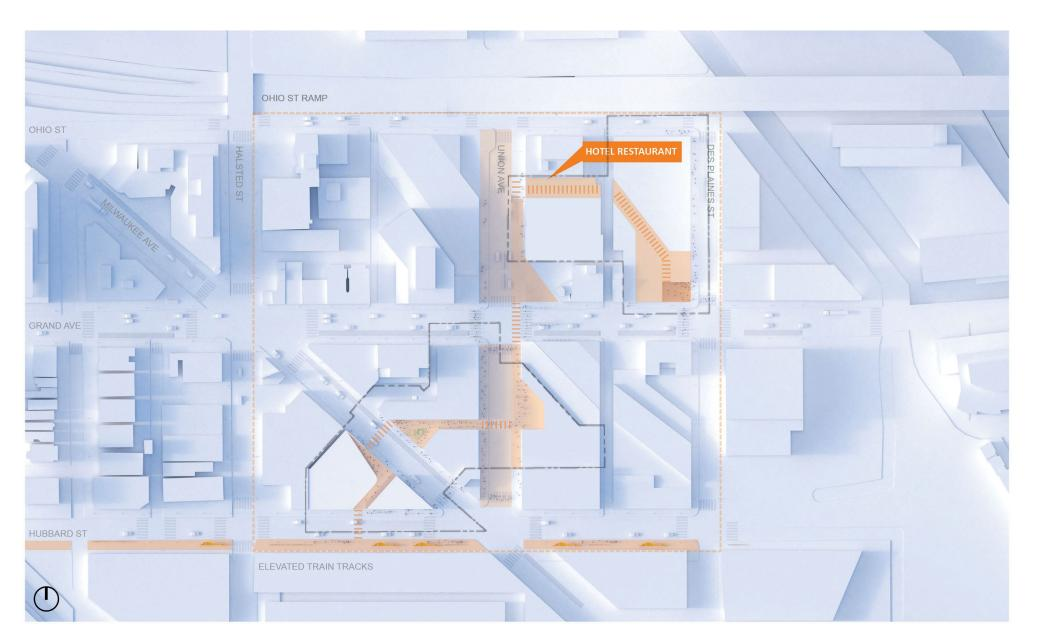






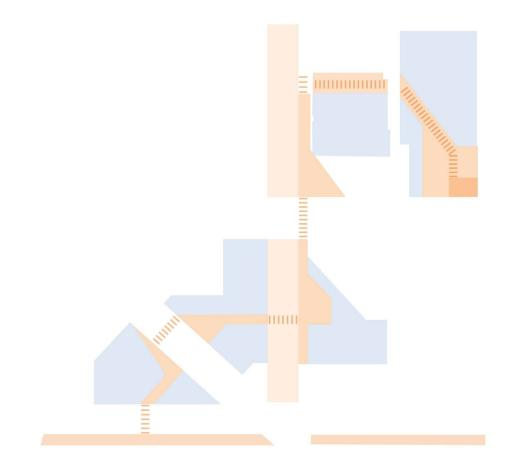
Vision Plan – Cultural – Flexible Exhibition Space





Vision Plan – Block H Hotel Restaurant





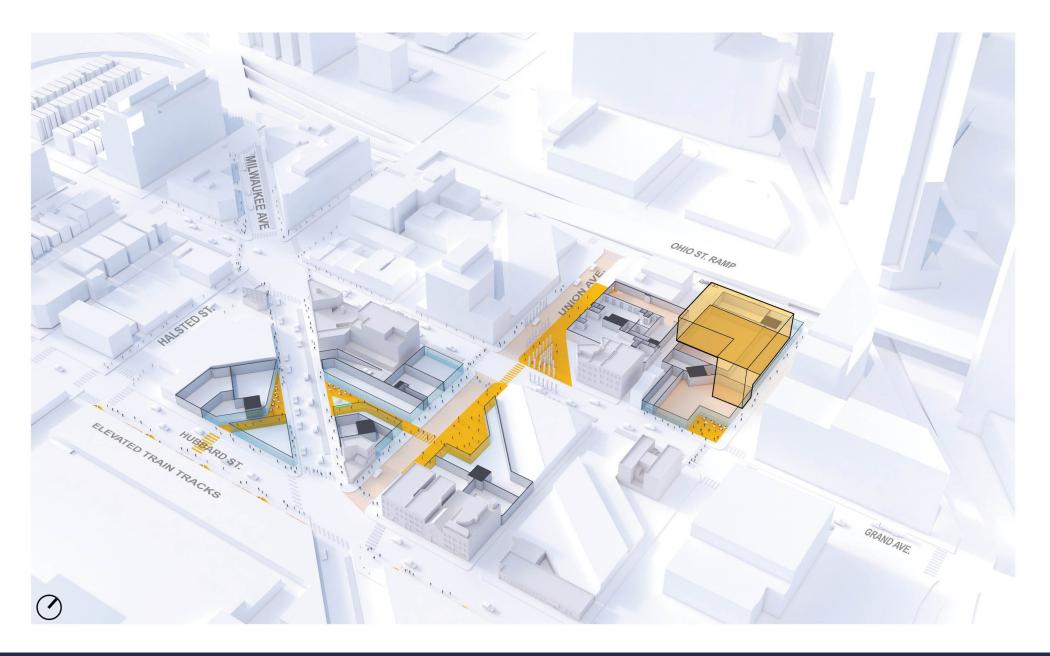
Vision Plan – Ground Floor Parti





Vision Plan – Ground Floor Parti





Vision Plan – Ground Floor Connections



1040 Dean St, Brooklyn, NY



2222 Jackson, Long Island City, NY

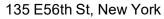


Denizen Bushwick, Brooklyn, NY

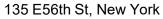




2222 Jackson, Long Island City, NY





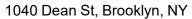




Denizen Bushwick

Precedent Images – Building Scale







Innovation QNS, Queens, NY



Denizen Bushwick, Brooklyn, NY

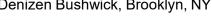


Innovation QNS, Queens, NY

Denizen Bushwick



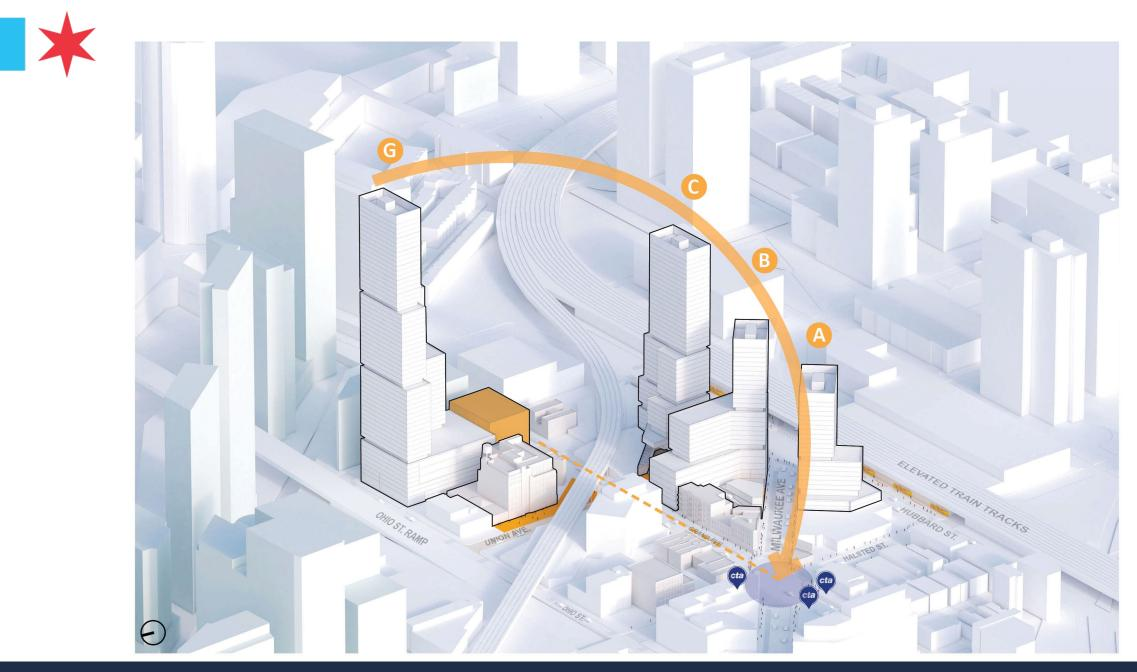
Denizen Bushwick






Denizen Bushwick


Precedent Images – Pedestrian Scale



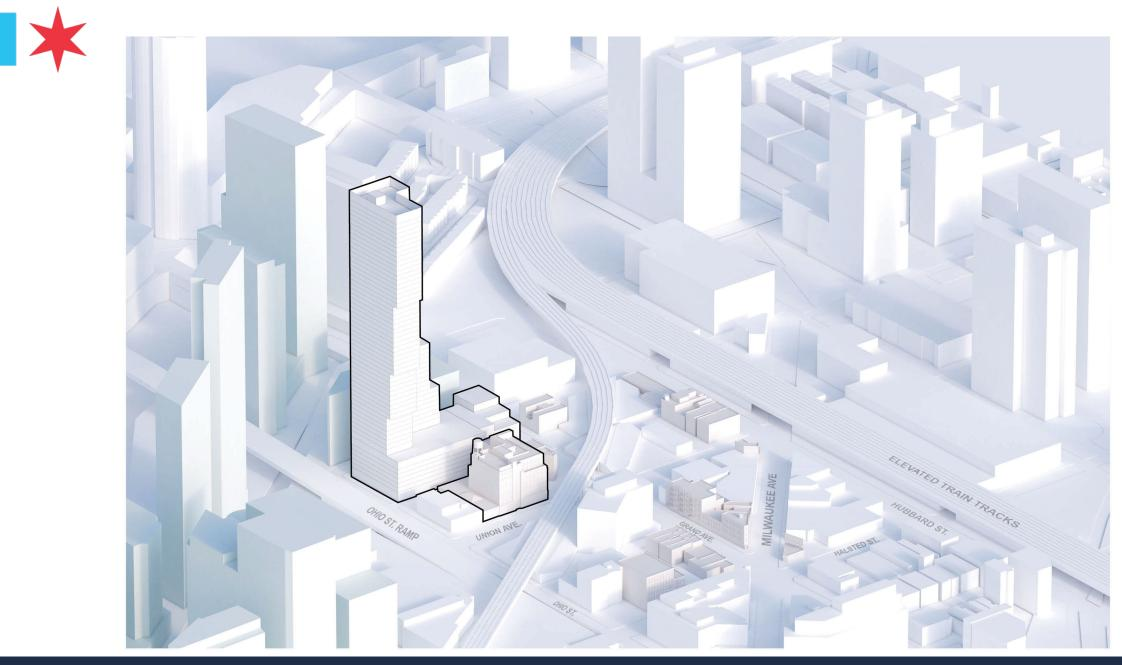
Vision Plan Massing




Massing Option 1



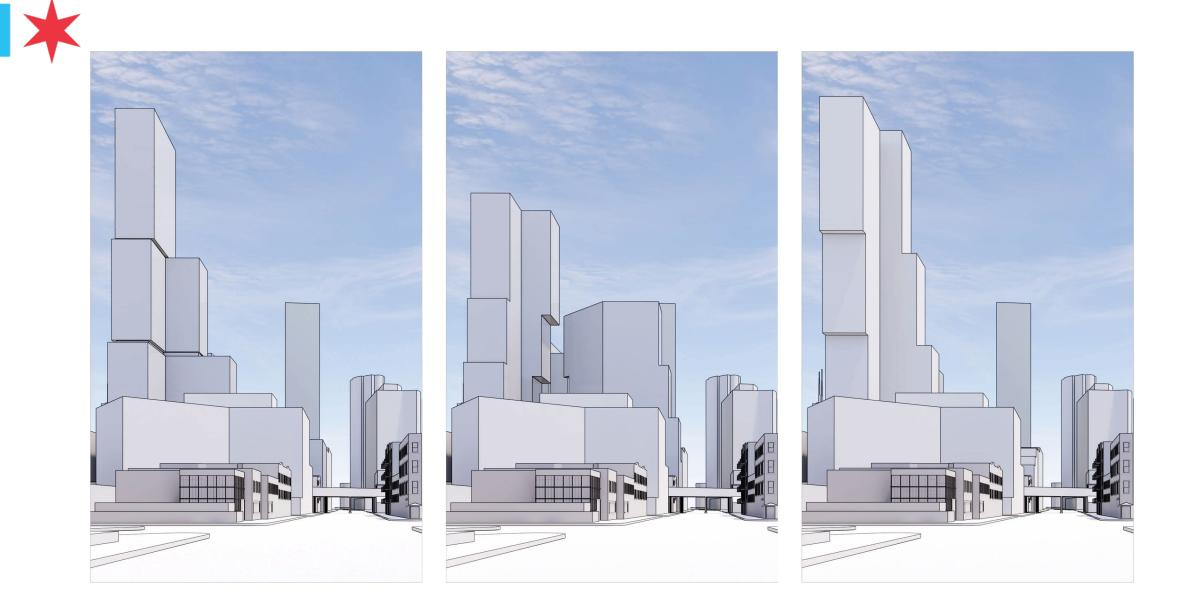
Massing Option 2




Massing Option 3




Massing Options



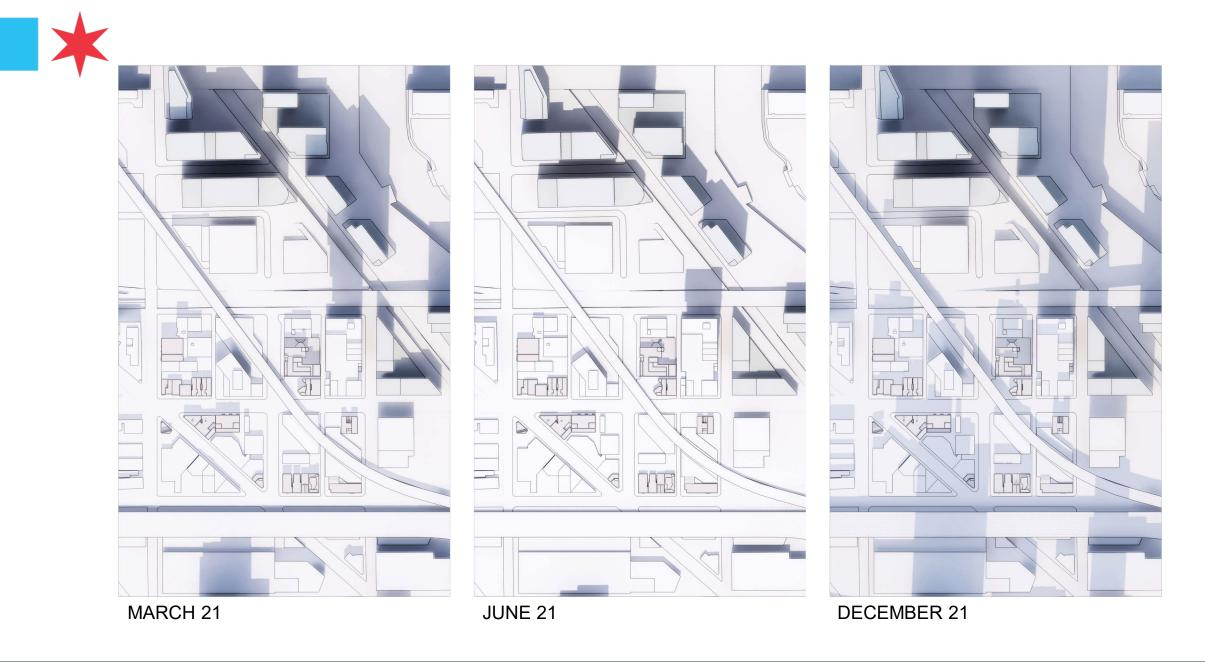
Massing Options – Perspective View



Massing Options – Perspective View



Massing Options – Perspective View



Massing Option 3 – Shadow Analysis



COMMITTEE ON DESIGN Department of Planning and Development

North: 500-520 N. Des Plaines Street / 509 N. Union Street, Chicago, Illinois South: 708-732 W. Hubbard / 456-476 N. Milwaukee / 461-483 N. Milwaukee / 448-470 N. Union / 449-467 N. Union, Chicago, Illinois

July 13, 2022

Near West Side / 27th Ward / Ald. Burnett

Shapack Partners

ODA

DLA Piper