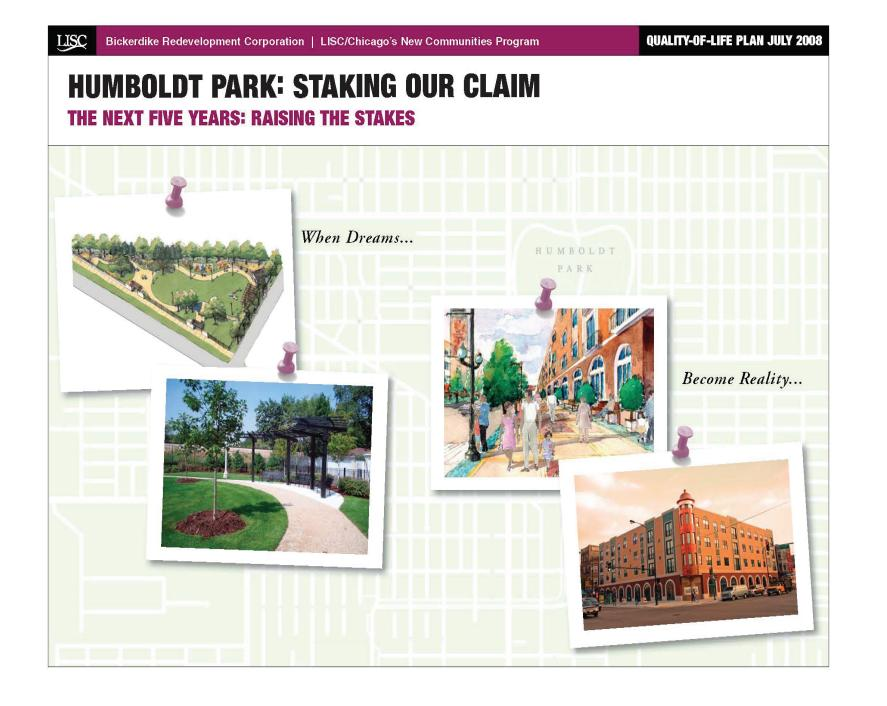


CITY OF CHICAGO INVESTIGATION SOUTH × VEST MAYOR LORI E. LIGHTFOOT

Previous Planning in HUMBOLDT PARK



Humboldt Park Quality of Life Plan: Staking Our Claim "Our neighborhood will be a prosperous, inclusive community in which children are well educated and cared for, adults can find adequate jobs or start their own businesses, and all enjoy safe streets, dependable public transportation, affordable health care, attractive open space and excellent city services."

Facilitated by LISC in partnership with Bickerdike Redevelopment Corporation



* * * *

"North Avenue at the edge

of Chicago and the Village

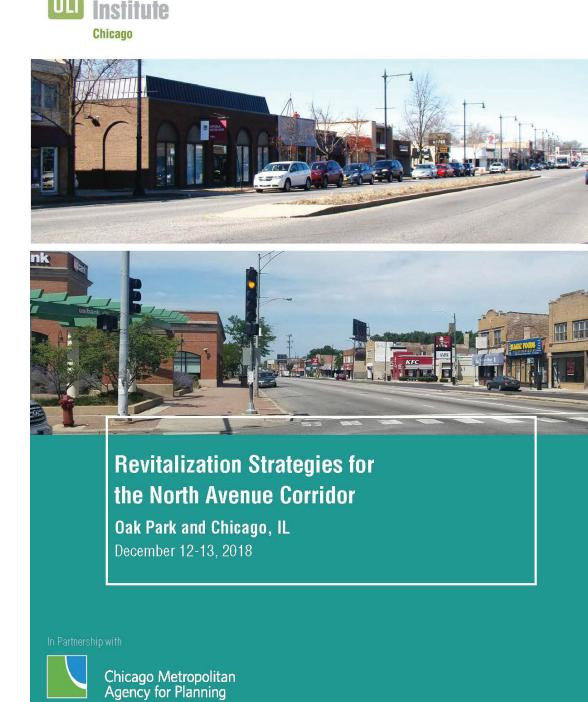
of Oak Park is poised for

transformation – but only

if it can capitalize on its

hidden potential and

create a plan for revival."



Revitalization Strategies for the North Avenue Corridor

Facilitated by ULI and CMAP



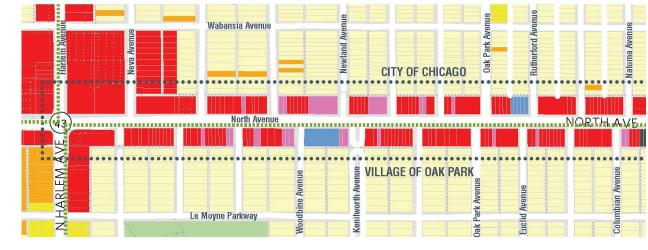


Figure 2. Study Corridor: Existing Land Uses Data Source: Land Use Inventory 2013, Northeastern Illinois Development Database (NDD), CMAP, Base Map Source: CMAP Note: Land use inventory is based on parcel data; "vacant" land use category DOES NOT include parcels with vacant structures or unused surface parking lots. Study Corridor