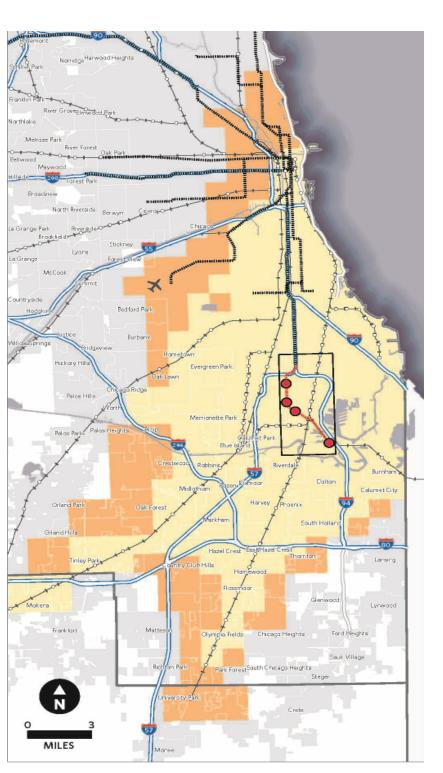




Previous Planning in PULLMAN and ROSELAND

"The quality of life in Chicago is benefiting because persons are going to be able to have resources, are going to be able to share those resources across the government, across the city...we become a better, stronger city, a better community, because persons in the society will be able to participate and raise the quality of life..."





Improving Access, Increasing Livability: the CTA Red Line South Extension

Facilitated by CMAP in partnership with the Developing Communities Project and Chicago Transit Authority

119th Street Corridor Plan

Facilitated by CMAP, the City of Chicago, Alderman Austin, and the Far South Community Development Corporation



FAR SOUTH
Community Development Corporation
Alderman Carrie M. Austin, 34th Ward

119th Street Corridor Plan
West Pullman, Chicago
FINAL PLAN
Soutambre 2015



The vision of the 119th Street Corridor is to attract jobs; industry, and resources to create a vital economic corridor on the Far South Side of Chicago and support the diverse and proud residential neighborhoods in the West Pullman community.







MAYOR LORI E. LIGHTFOOT

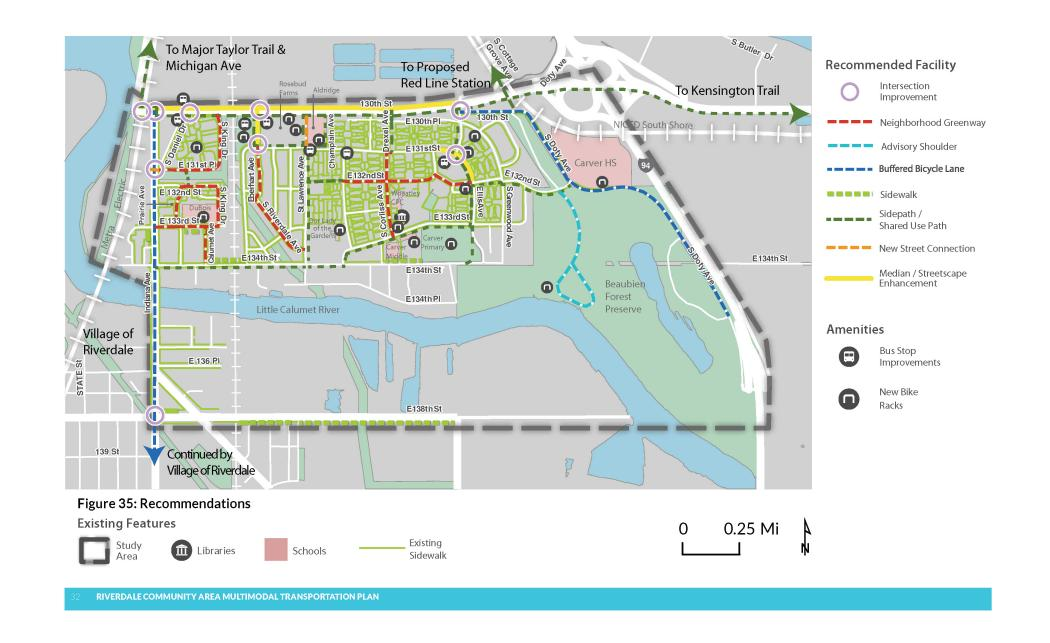
Previous Planning in PULLMAN and ROSELAND



This plan would utilize the City of Chicago's Complete Streets Policy and Pedestrian First Modal Hierarchy to develop recommendations for improving access to existing transit, recreation, and job opportunities, as well as identifying future improvements that increase the number and safety of walking, biking, and transit trips.


Riverdale Community Area Multimodal Transportation Plan

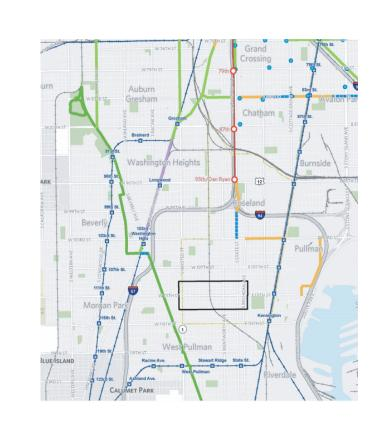
Facilitated by CMAP and the City of Chicago




Roseland Medical District: Existing Conditions Report & Market Analysis

Facilitated by CMAP in partnership with the Far South Community Development Corporation







This report prioritizes the main issues facing the corridor and the surrounding community, including assessments of mobility, land use, and economic development potential. This report explores changing community trends, discusses emerging challenges, and promotes new opportunities.







Previous Planning in PULLMAN and ROSELAND


Washington Heights/ 95th Street Planning Priorities Report

Facilitated by CMAP in partnership with the Endeleo Institute





This report considers the main challenges and assets of Washington Heights and the 95th Street corridor, proposing recommendations that will prepare the community for long-range planning.



The Pullman Transportation Plan provides a holistic set of recommendations to improve access to and from Pullman National Monument and its surround ing neighborhoods for both visitors and residents. In this plan, we identify short-, medium-, and long-term actions that anticipate the influx in activity expected.

Pullman Transportation Plan

Facilitated by CMAP in partnership with the National Parks Conservation Association





