How did you learn about today's event?

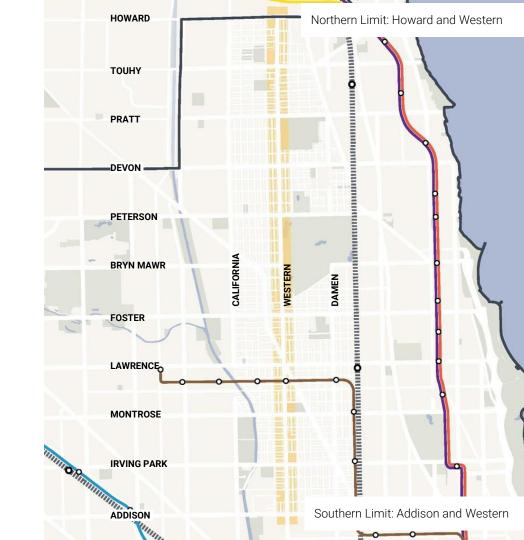




Meeting Purpose

Inform and Listen

- Introduce the community to the Western Avenue Corridor Study and planning process
- Start gathering initial input to create a community-led, long-term vision for the Western Avenue corridor, from Addison to Howard.
- Share resources for additional feedback opportunities



Submitting Questions During the Meeting

Enter questions in the Zoom "Q&A" window at any point in the meeting

- ☐ Panelists may:
 - Provide written responses
 - Answer the question verbally at the end of the meeting
 - Aggregate unanswered questions into "FAQ" to be posted and distributed after the meeting

Submitting Comments or Questions After the Meeting

☐ Fill out the survey, linked at chicago.gov/western

Email WesternAve@cityofchicago.org

City of Chicago Planning Team



Katharyn HurdCity Planner, North Region



Michael BerkshireNorth Region Lead Planner



Gerardo Garcia
Deputy
Commissioner



Claudia Herasme
Managing
Deputy Commissioner



Jim Harbin
Deputy
Commissioner

Department of Planning and Development (DPD)



Lubka BenakDirector of Livable Streets



Ellen Schmidt Streetscape & Sustainable Design Program

Chicago Department of Transportation (CDOT)

Alderman Group

47th Ward



50th Ward

40th Ward

49th Ward

7

Consultant Team



site

Project Leadership Planning & Urban Design



Sam Schwartz
Mobility &
Transportation



SOMPlanning &
Urban Design



Latent Design
Architecture &
Urban Design
Support



Borderless Stu lio
Community
Engagement

Territory Youth Engagement Collaborator

Working Groups

Steering Committee

- + Guide planning team
- + Draft material review and engagement support

Youth Council

- + Provide youth engagement and perspective
- + Group activities

Focus Groups & Interviews

- Feedback on specific topics or geographies, throughout the process
- If you'd like to be considered for a focus group,
 please email WesternAve@cityofchicago.org





Western Avenue Today... Pedestrian Environment









Western Avenue Today... Commercial and Retail









Western Avenue Today... New Development











How do we imagine the *future* of Western Avenue?







Detroit East Riverfront Framework Plan (SOM + Sam Schwartz)

How do we imagine the *future* of Western Avenue?

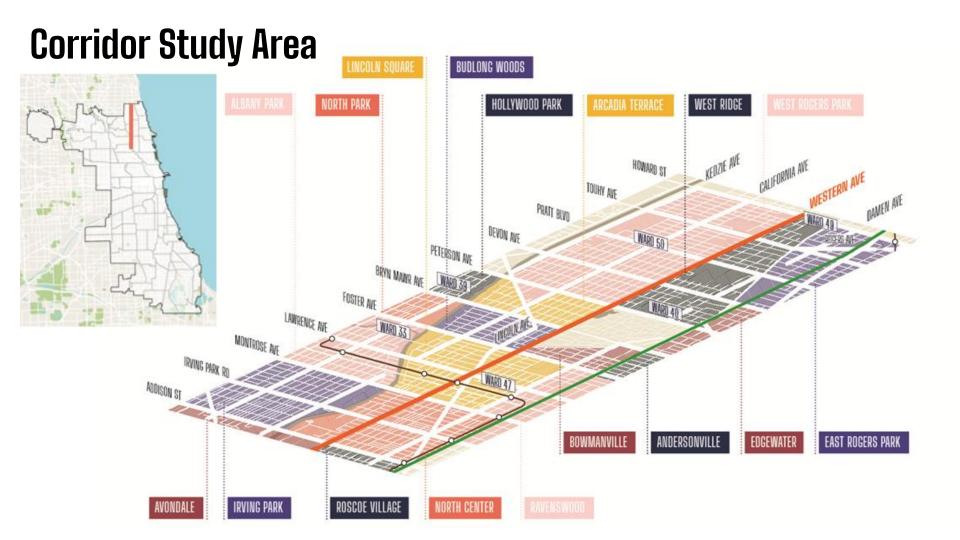






Milwaukee Equitable Growth TOD Planning Study (SOM)

How do we imagine the *future* of Western Avenue?



Initial Study Goals

The study aims to analyze and identify the potential to:

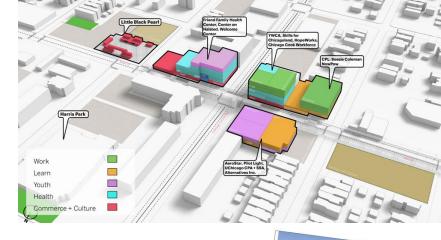
- + Increase **density** where appropriate and identify to what degree density should be increased.
- + Promote a greater mix of land uses.
- + Improve how development relates to the surrounding community.
- + Enhance the **pedestrian experience and safety** along the five-mile stretch of the corridor, while maintaining the corridor as a main arterial street.



Expected Study Deliverables

The final document will be a report that presents:

- Long-term vision for the corridor that will include future land use, zoning, development, and infrastructure recommendations
 - + Opportunity sites for future development
 - + Public realm improvements
 - + Mobility improvements
- + **Design guidelines** along the corridor
- Resource Reference Guide for stakeholders





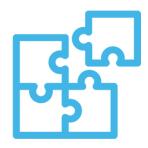
Western Avenue Corridor Study Timeline



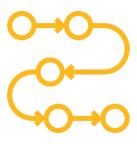
Participation Principles: The Corridor



We will **envision the long-term future** grounded in data-driven and feasible strategies.



We will create a collective vision for Western Avenue that acknowledges the diverse conditions of the entire five-mile corridor from Addison to Howard.




A cohesive long-term vision is the **first of many steps** toward change. **Implementation will entail future projects** with their own processes.

Participation Principles: The Conversation



We will be transparent by sharing relevant information, ideas, and concerns with one another.



We will seek inclusion by listening to as many voices as possible while embracing productive tensions and respectful disagreements.



We will **communicate in good faith,** in a spirit of collaboration and mutual respect.

WESTERN AVE CORRIDOR STUDY



An Introduction to Western

Cook County-owned roadway.

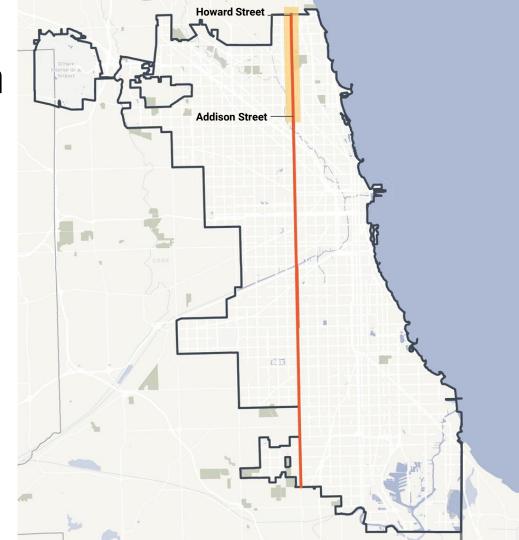
"Chicago's longest street" at 27 miles.

Connects 16 of the 77 community areas.

Between 1851 and 1869, it was the **western** boundary of the City.

Local Street Classification:

- Howard-Peterson: minor arterial
- Peterson-Addison: principal arterial



Western as a Key Connector

Long-time critical thoroughfare to move both people and goods:

- Western Avenue **streetcar (1900s)**
- CTA Route 49 9th highest ridership route
- Nine (9) buses + the Brown Line cross the corridor
- Transit Signal Priority (TSP) implemented
- One of 6-8 corridors slated for additional Bus
 Priority Zone (BPZ) program improvements





Moving People


Traffic volumes highest along southern portion of Western corridor

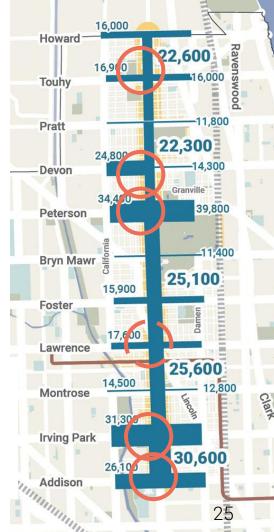
Busiest intersections:

- Peterson / Western
- 2. Irving Park / Western
- 3. Addison / Western
- 4. Devon / Western
- 5. Touhy / Western
- 6. Lawrence / Western*

Highest east-west traffic flow:

- 1. Peterson (US 14)
- 2. Irving Park (IL 19)
- 3. Addison
- 4. Devon





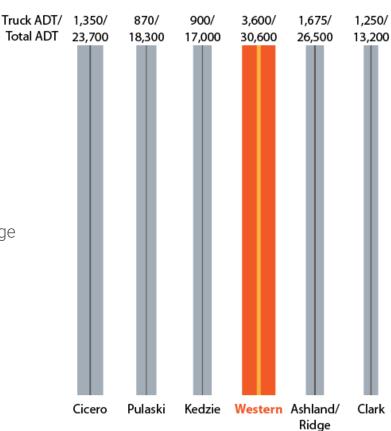
^{*} Brown Line Connection

Moving People and Goods

11.7%

daily traffic are trucks

of Western Ave total average



manana mananan of

A Growing Corridor

Growing Community Area populations

Higher population density and larger households to the north.

Smaller households to the south.

More non-residential use to the south: cemetery, recreation, hospital, business park

102,806 41,058 2.47

Population Households Avg Size

36.2 \$67,299 \$365,138

Median Median Age Household Inc

Median Median Household Income Home Value

^{*}within a half mile of Western Avenue

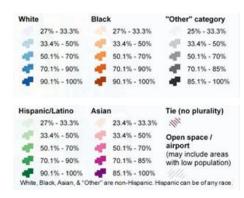
Western as Diverse Corridor

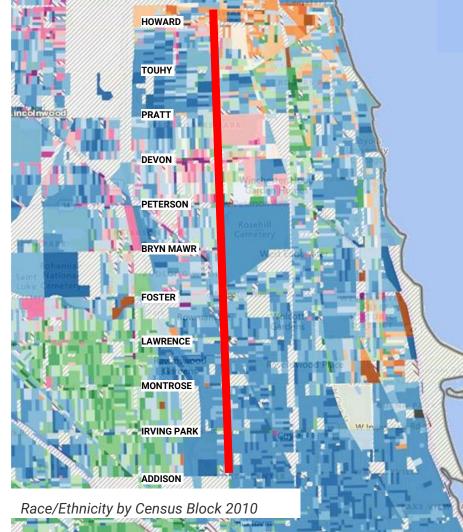
Increasing diversity to the north.

Cultural hubs at

- Devon/Western
 (Little India
 Heritage District)
- Lincoln/Lawrence (German Heritage District)

Language spoken include: **English, Spanish, Urdu, Vietnamese, and Arabic**





Corridor Character: Unique Architecture

From Top to Bottom (L-R): Desi Mart, Waveland Bowl, Northtown Library at Western and Pratt, Lane Tech High School, 4101 Western











Corridor Character: Auto-Centric Uses

From Top to Bottom (L-R): Toyota at Western and Glenlake, BP at Western and Irving Park, Hollywood Services at Western and Hollywood, Mobil at Western and Berwyn, Western and Bryn Mawr











Corridor Character: Auto-Oriented Development

From Top to Bottom (L-R): Western and Granville, Western and Berwyn, Western and Chase, Western and Glenlake









Corridor Character: Mixed-Use Development


From Top to Bottom (L-R): Western and Dakin, Western and Leland, Western and Leland





Corridor Character: Vacancies and Underutilized Sites

From Top to Bottom (L-R): Western and Glenlake, Western and Berenice, Western and Berenice, Western and Leland









Corridor Character: Residential Development

From Top to Bottom (L-R): Winnemac and Western, Berenice and Western, Ainslie and Western, Montrose and Western









Corridor Character: Open Space

From Top to Bottom (L-R): Welles Park, West Ridge Nature Preserve, Rosehill Cemetery, Horner Park









Corridor Character: Pedestrian Realm









Corridor Character: Pedestrian Realm











COMMUNITY ENGAGEMENT



Getting the word out





Online tools for initial input

Website

+ Visit our website chicago.gov/western

Social Media

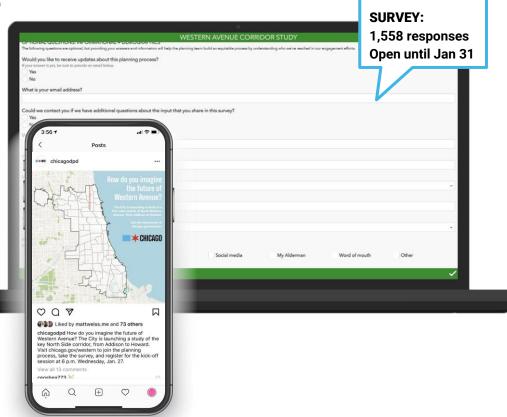
- + Reply / Comment on posts we're documenting and reading them all!
- + Share with your followers

Online Survey

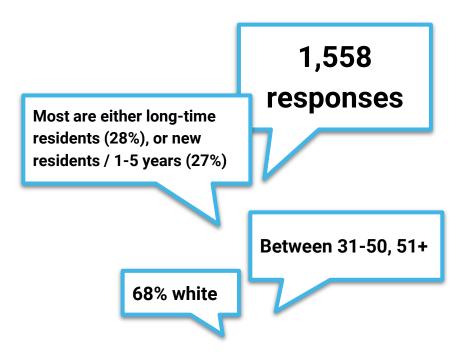
- Take the introductory survey
- Additional surveys to be released at key milestones

Public Events

Three (3) Zoom meetings at key milestones

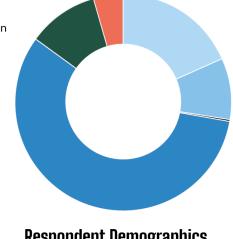


Who are we hearing from



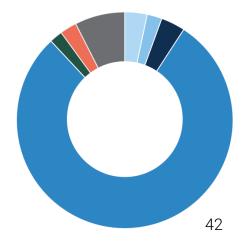


Prefer Not to Answer



Study Area Demographics

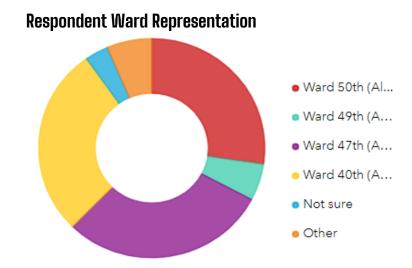




Who are we hearing from

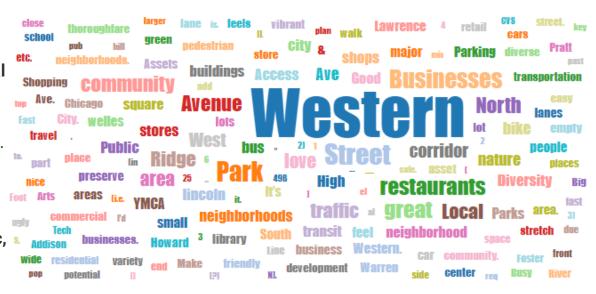
Neighborhoods (in order of total respondents)

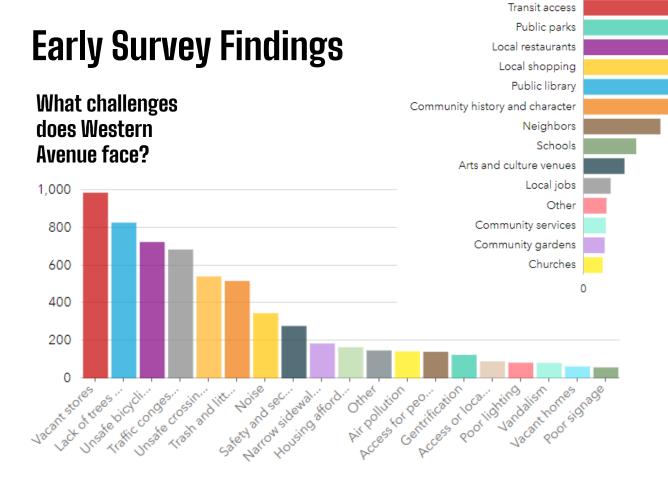
- Lincoln Square
- 2. West Ridge
- 3. North Center
- 4. West Rogers Park



Early Survey Findings

- Comments focus on parks, businesses, restaurants, and community.
- Strengths include diversity, local shopping, and transit.
- Mostly positive, with a focus on opportunities for improvements.
- **Geographic distribution** of comments fairly **equal**. (north, central, south).
- Issues mentioned include traffic, sometimes vacant lots and buildings, bike infrastructure.





1.500

What makes

unique?

1.000

500

Western Avenue

Listening to Local Businesses



Hollywood Services (Auto Shop) **48 years**



Milaknis Animal Hospital **85 years**

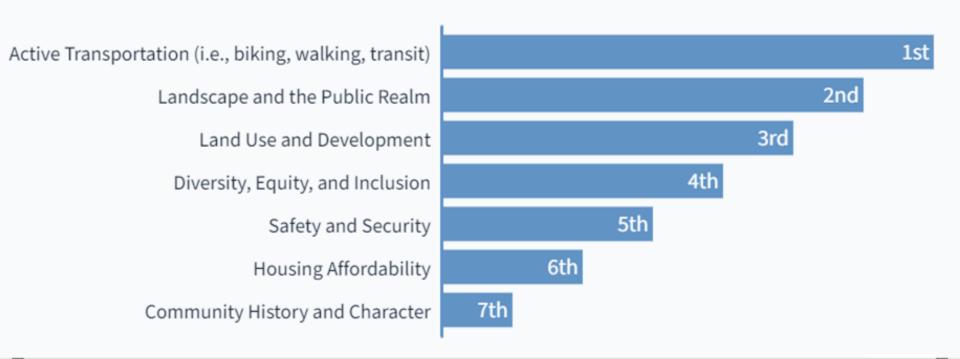


Rosehill Barber Shop **2 months**





What are your top priorities for Western Avenue? Rank in order of importance.



Start the presentation to see live content. For screen share software, share the entire screen. Get help at pollev.com/app

NEXT STEPS

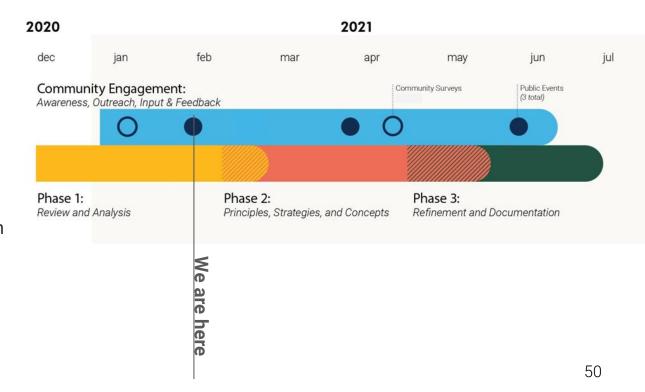


Join our Next Event!

Public Event# 2 Late March, 2021

Strategy Development

- + Review initial feedback results
- Discuss draft principles, strategies, and concepts
- Activities to look more closely at the future vision for the corridor and areas along it.



Get Involved & Stay Connected

Have you participated in the community survey?

If not, please visit:
bit.ly/westernavenuecorridor



Stay connected!

f @chicagodpd

@chicago.dot

@ChicagoDPD @ChicagoDOT

Send additional questions to WesternAve@cityofchicago.org

Sign up for email updates: https://bit.ly/3qP5crl

Visit our website: chicago.gov/western

