



## CHICAGO PLAN COMMISSION Department of Planning and Development

## **AMENDMENT TO PD 796**

- Technical Amendment to Permit Non-Retail Uses
- 6111-6199 N. Lincoln Avenue and 6231-6257 N. McCormick Boulevard (50th Ward)
- TCB-Lincoln Village, LLC and TCB-LV GL, LLC

02/17//2022



#### **General Population Characteristics, 2020**

|                                    | North Park | City of Chicago | CMAP Region |
|------------------------------------|------------|-----------------|-------------|
| Total Population                   | 17,559     | 2,746,388       | 8,577,735   |
| Total Households                   | 6,658      | 1,142,725       | 3,266,741   |
| Average Household Size             | 2.6        | 2.4             | 2.6         |
| Percent Population Change, 2010-20 | -2.1       | 1.9             | 1.7         |
| Percent Population Change, 2000-20 | -5.2       | -5.2            | 5.3         |

Source: 2000, 2010 and 2020 Census.

#### Race and Ethnicity, 2015-2019

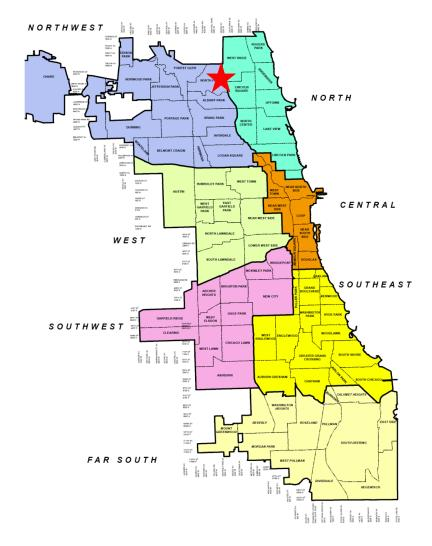
|  | North Park |         | City of Chicago |         | CMAP Region   |               |
|--|------------|---------|-----------------|---------|---------------|---------------|
|  | Count      | Percent | Count           | Percent | Count         | Percent       |
| White (Non-Hispanic)   | 9,128      | 48.3    | 901,769         | 33.3    | 4,331,282     | 51.1          |
| Hispanic or Latino (of Any Race)                                 | 3,807      | 20.1    | 780,167         | 28.8    | 1,952,500     | 23.0          |
| Black (Non-Hispanic)   | 523        | 2.8     | 790,893         | 29.2    | 1,406,500     | 16.6          |
| Asian (Non-Hispanic)   | 4,764      | 25.2    | 177,195         | 6.5     | 610,365       | 7.2           |
| Other/Multiple Races (Non-Hispanic)                              | 692        | 3.7     | 59,510          | 2.2     | 182,620       | 2.2           |
| Source: 2015-2019 American Community Survey five-year estimates. |            |         |                 |         | Universe: Tot | al population |

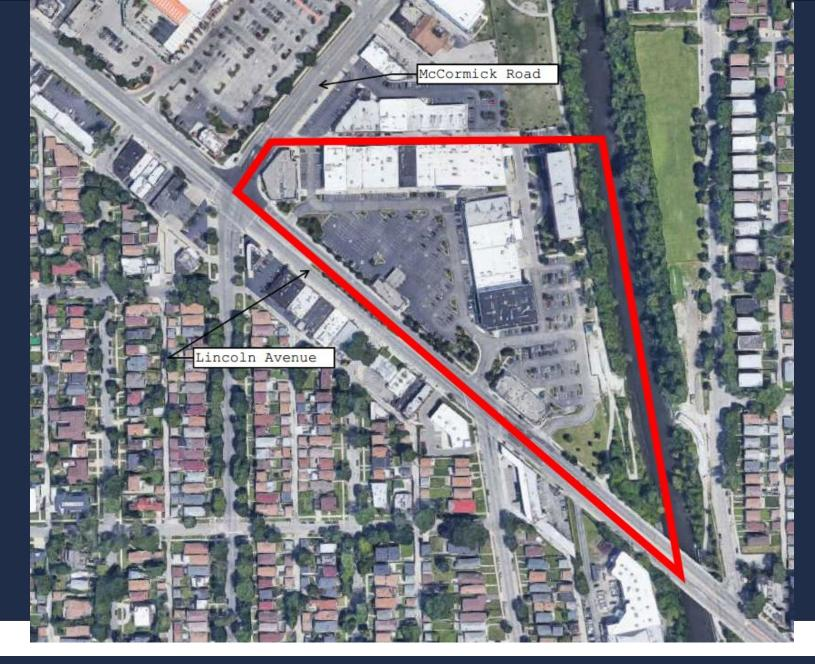
Age Cohorts, 2015-2019

|                                 | No                                | North Park |         | City of Chicago |               | CMAP Region    |  |
|---------------------------------|-----------------------------------|------------|---------|-----------------|---------------|----------------|--|
|                                 | Count                             | Percent    | Count   | Percent         | Count         | Percent        |  |
| Under 5                         | 1,434                             | 7.6        | 171,323 | 6.3             | 518,065       | 6.1            |  |
| 5 to 19                         | 3,310                             | 17.5       | 462,093 | 17.1            | 1,644,152     | 19.4           |  |
| 20 to 34                        | 3,852                             | 20.4       | 739,281 | 27.3            | 1,794,152     | 21.1           |  |
| 35 to 49                        | 3,562                             | 18.8       | 546,045 | 20.2            | 1,701,494     | 20.1           |  |
| 50 to 64                        | 3,012                             | 15.9       | 453,823 | 16.7            | 1,635,766     | 19.3           |  |
| 65 to 74                        | 1,895                             | 10.0       | 195,049 | 7.2             | 691,947       | 8.2            |  |
| 75 to 84                        | 1,034                             | 5.5        | 100,949 | 3.7             | 346,833       | 4.1            |  |
| 85 and Over                     | 815                               | 4.3        | 40,971  | 1.5             | 150,858       | 1.8            |  |
| Median Age                      | 38.7                              |            | 34.6    |                 | 37.5          |                |  |
| Source: 201E-2019 Amorican Comm | with Common firm wars action at a |            |         |                 | Universe: Tet | - I manufation |  |

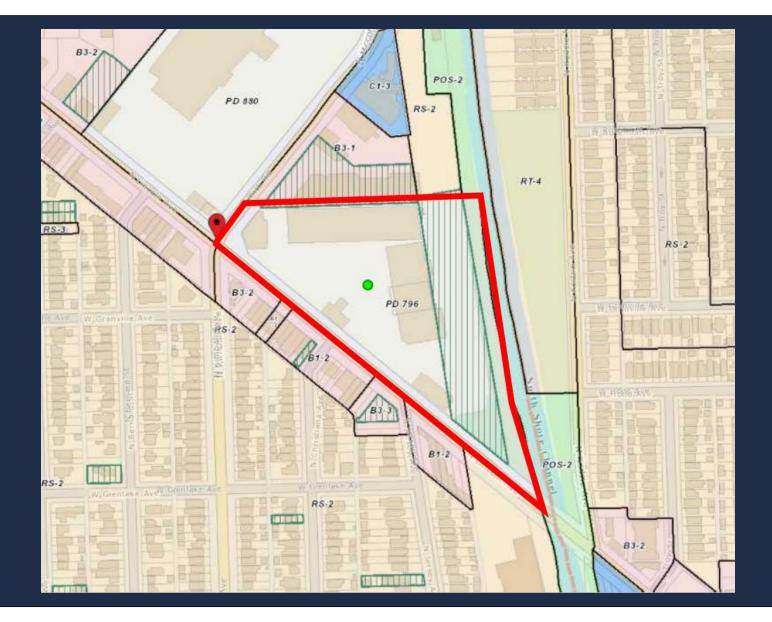
Source: 2015-2019 American Community Survey five-year estimates.

Universe: Total population






### SITE CONTEXT PLAN



### LAND USE CONTEXT PLAN



#### AERIAL VIEW FROM THE SOUTH



#### AERIAL VIEW FROM LINCOLN AVENUE LOOKING NORTH

# **Project Timeline and Summary**

- Lincoln Village Shopping Center opened in 1951
- Planned Development 796 approved in 2001
- Underlying zoning is B5-2 (now B3-2)
- PD 796 permits 109 senior dwelling units on land leased from MWRD and "all retail uses" in the underlying zoning district
- Non-retail uses include:
  - Banks
  - Restaurants
  - Medical uses and physical therapy
  - Nail salon
  - All of these uses have existed and continue to exist within the PD



DPD has concluded that **this proposal is appropriate for this site and supports this development** for the following reasons:

- The proposal promotes economically beneficial development patterns that are compatible with the character of existing neighborhoods (17-8-0103)
- The proposal is compatible with the character of the surrounding area (17-13-0609-B)