



CHICAGO PLAN COMMISSION Department of Planning and Development

400 N. ELIZABETH LIFE SCIENCES

400 N. Elizabeth Street (27th Ward)

Mark Goodman & Associates, Inc.

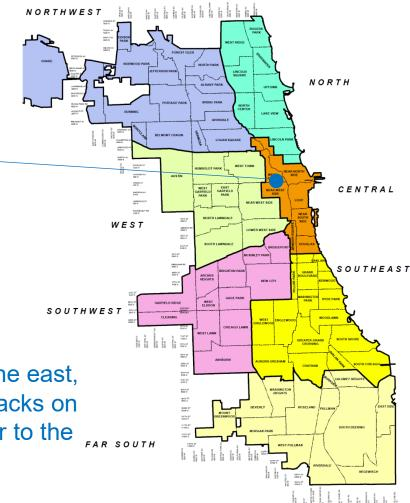


X Community Area Snap Shot

COMMUNITY AREA INFORMATION:

- West Town, 400 N. Elizabeth Street
- Demographic Data: source CMAP
 - 87,781 population
 - Avg HH Income: \$104,639
 - 42,920 housing units
 - Median Age: 32
 - 45.7% of residents are between the ages of 20 to 34
 - 39.7% drive to work
- Neighborhood Context:

"The boundaries of the community area are the Chicago River to the east, the Union Pacific railroad tracks to the south, the former railroad tracks on Bloomingdale Avenue to the North, and an irregular western border to the west that includes the city park called Humboldt Park." Wikipedia










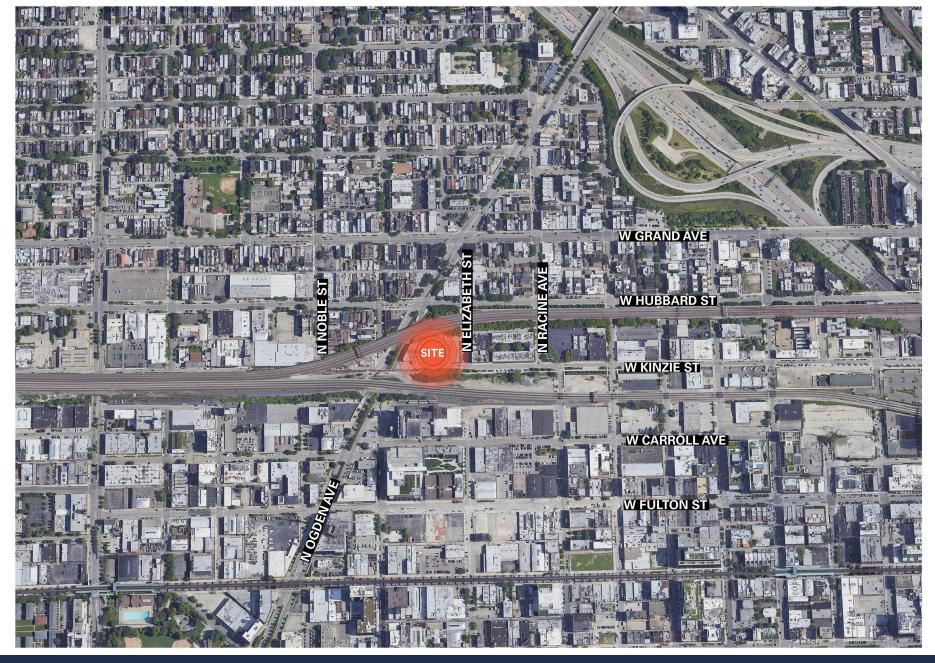






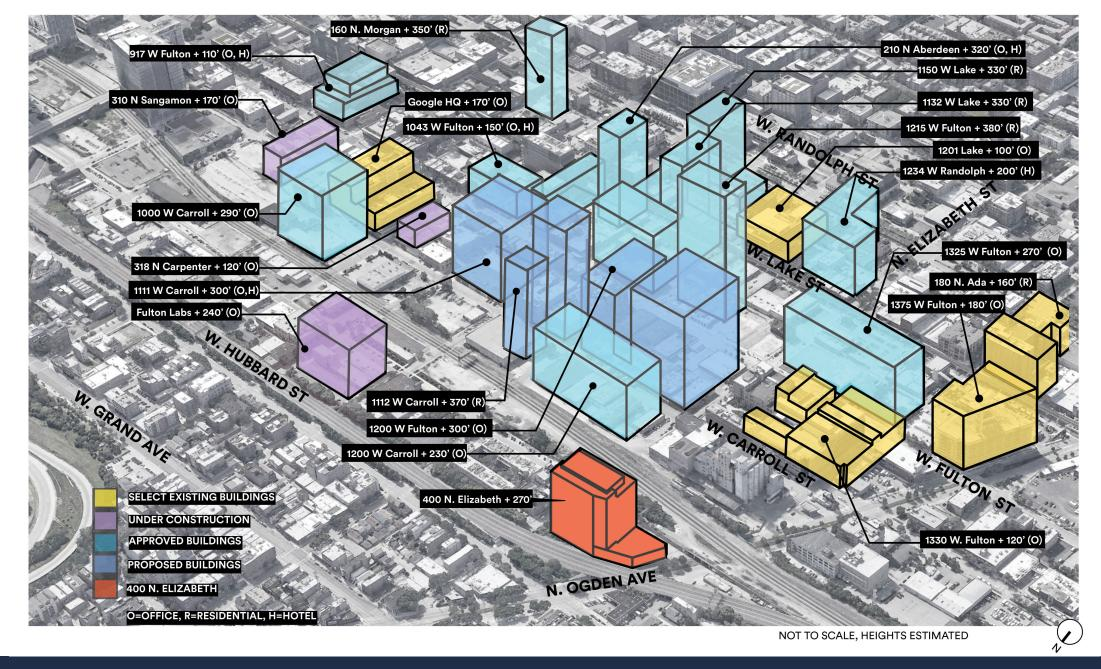


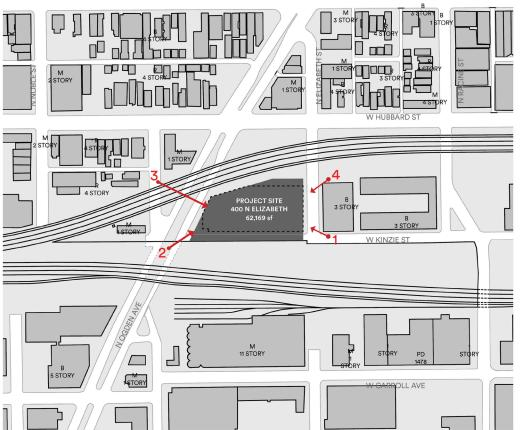
COMMUNITY CONTEXT







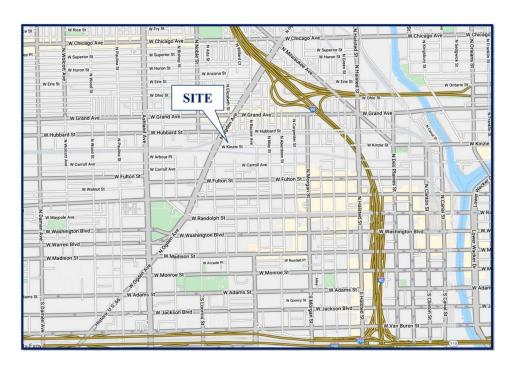




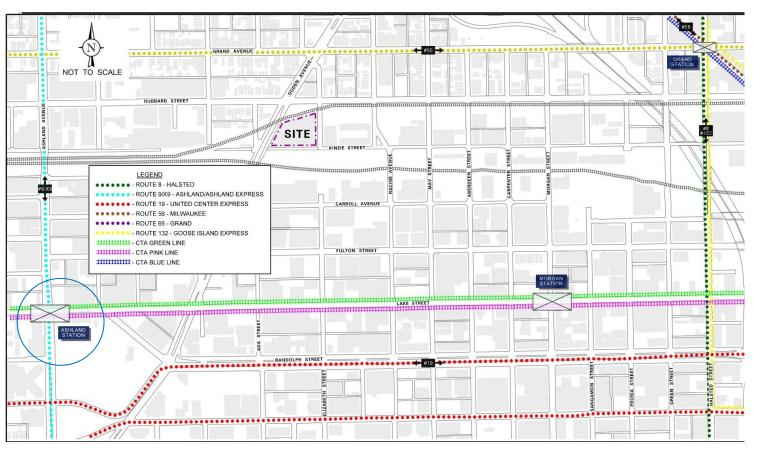
PD BOUNDARY AND PROPERTY LINE MAP



ZONING MAP DISTRICT: C3-3




STREETS




MASS TRANSIT

Ashland Station:

On 11 min On 6 min





AERIAL RENDERING LOOKING NORTHEAST





VIEW LOOKING WEST ON ELIZABETH

VIEW LOOKING SOUTH ON ODGEN

STREET LEVEL VIEWS





VIEW LOOKING NORTH / EAST ON ODGEN

CURRENT VIEW

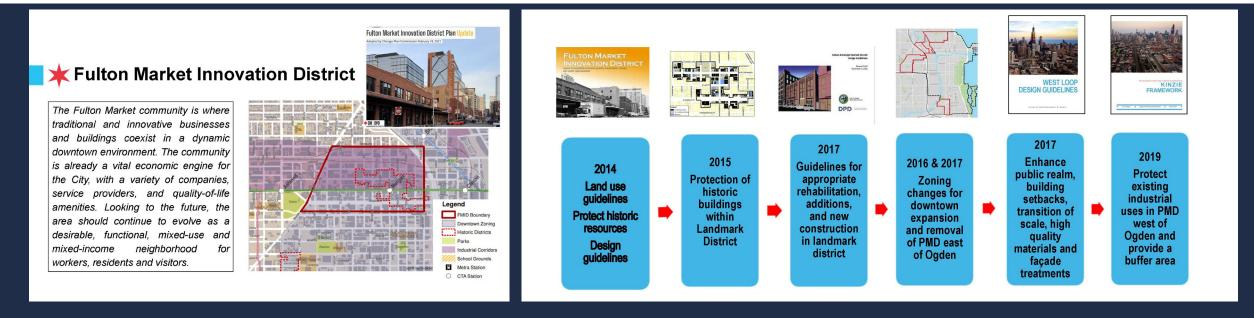




VIEW FROM CORNER OF KINZIE CURRENT VIEW

PEDESTRIAN CONTEXT

Planning Context



- FULTON MARKET INNOVATION DISTRICT (FMID) GOALS: TRADITIONAL AND INNOVATIVE BUSINESSES COEXISTING TO FOSTER A
 DYNAMIC DOWNTOWN AREA
- WEST LOOP DESIGN GUIDELINES: ENHANCE PUBLIC REALM WITH MASSING TRANSITIONS, PEDESTRIAN EXPERIENCE, AND QUALITY
 MATERIALS
- COMMUNITY BENEFITS TO EVOLVE, IMPROVING QUALITY OF LIFE, INFRASTRUCTURE AND AMENITIES
- BUILD A FUNCTIONAL MIXED-USE NEIGHBORHOOD THAT IS DESIRABLE TO THE COMMUNITY AND THE CITY

Date of Initial PD Filing:

May 26, 2021

Dates of Community Meetings (2021):

May 10 NOWL

May 18 400 N. Racine Condos

May 19 MCA
June 1 WLCO

July 6 Community Wide Mtg

August 25 407 N. Elizabeth


September 28 Community Wide Mtg

Project Changes based on Feedback from DPD:

• Site plan adjustment to provide vehicular access via Elizabeth

Community Feedback resulted in the following revisions:

- Reduction in height from 309'-6" to 270'
- Reduction in stories from 19 to 16
- Increased setback along Elizabeth (to 21')
- Above grade parking (2 levels) moved to below grade

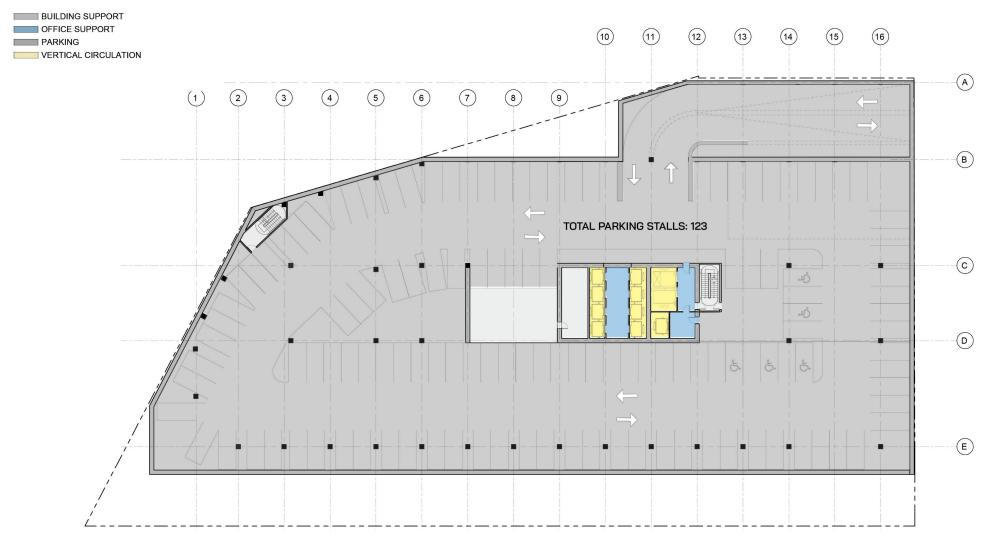


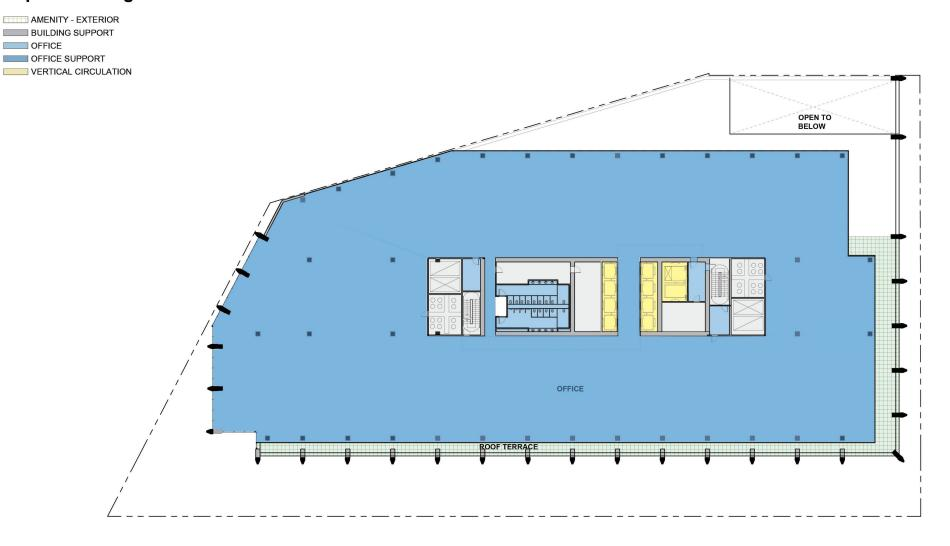


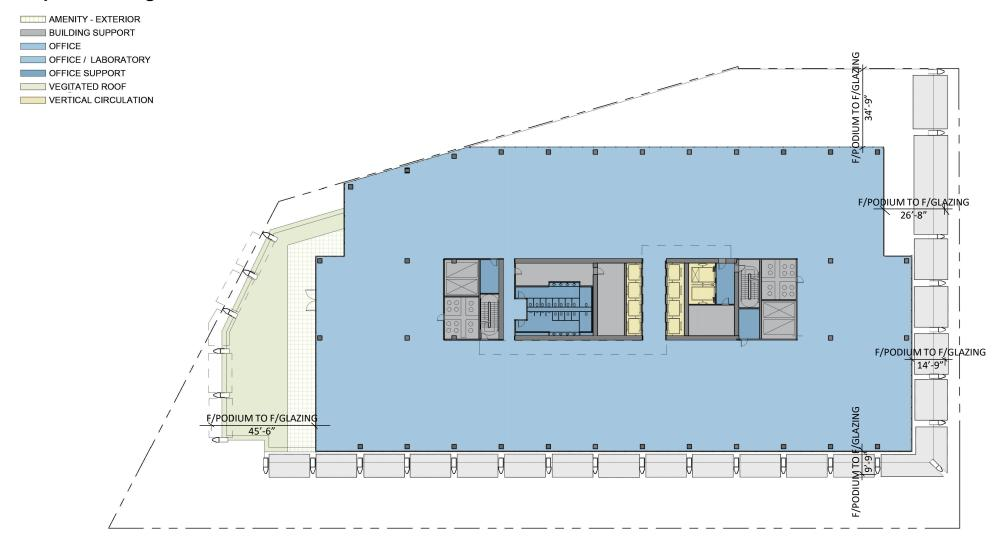


PROJECT TIMELINE + COMMUNITY OUTREACH









BUILDING SUPPORT
OFFICE
OFFICE SUPPORT
OPEN TO OUTDOORS
VEGITATED ROOF
VERTICAL CIRCULATION



AMENITY

AMENITY - EXTERIOR

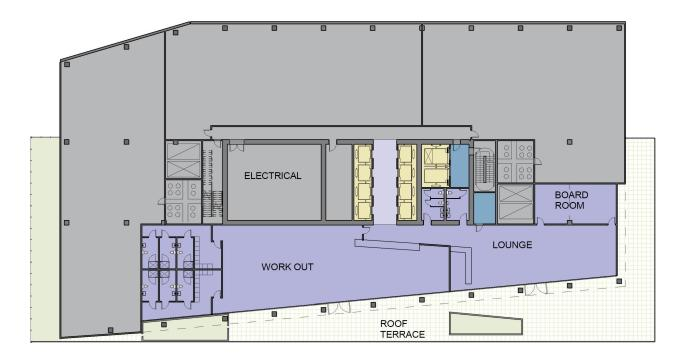
BUILDING SUPPORT

LOBBY

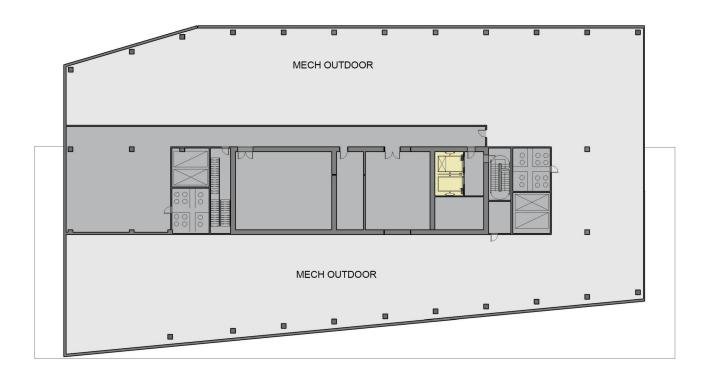
OFFICE SUPPORT

VEGITATED ROOF

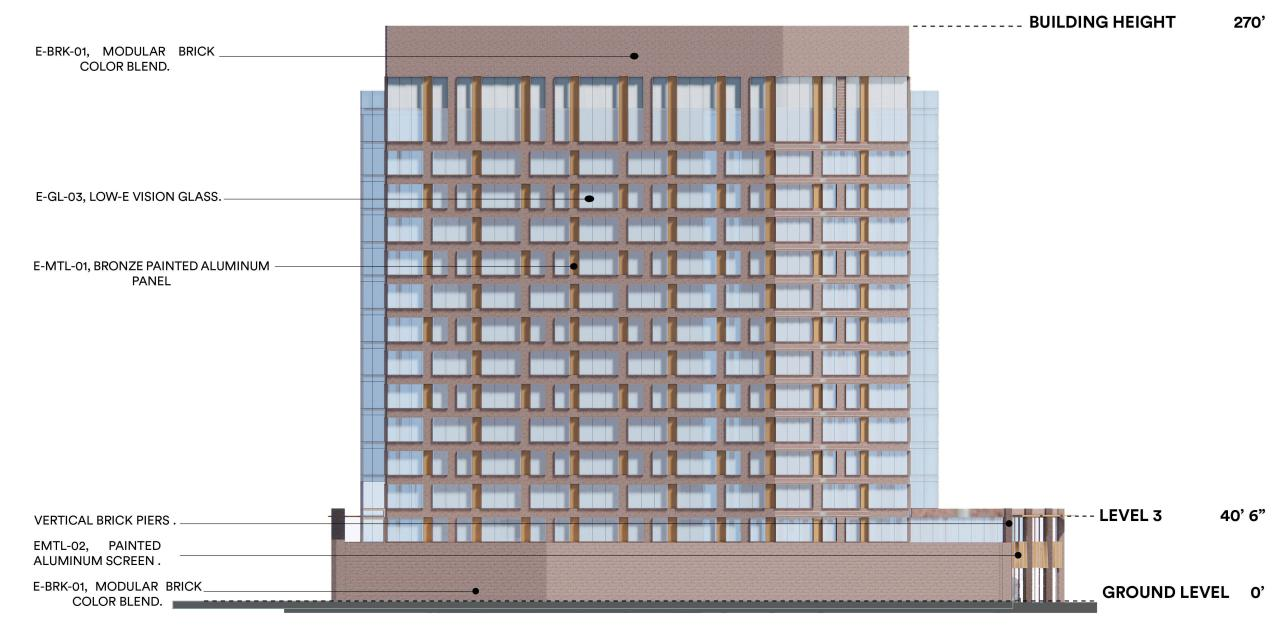
VERTICAL CIRCULATION



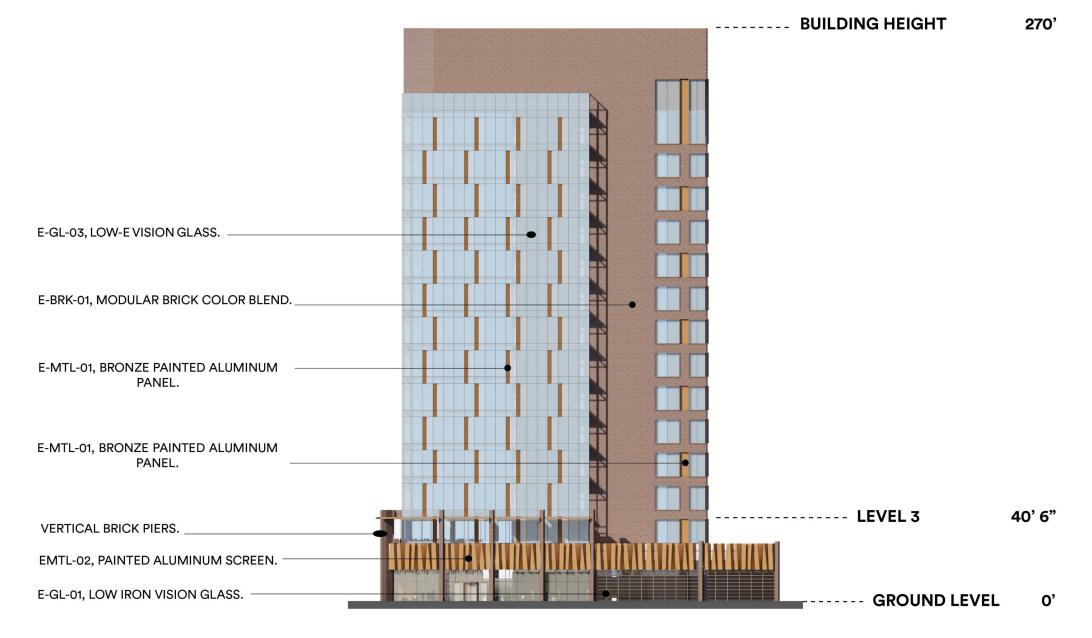
BUILDING SUPPORT
OPEN TO OUTDOORS
VERTICAL CIRCULATION



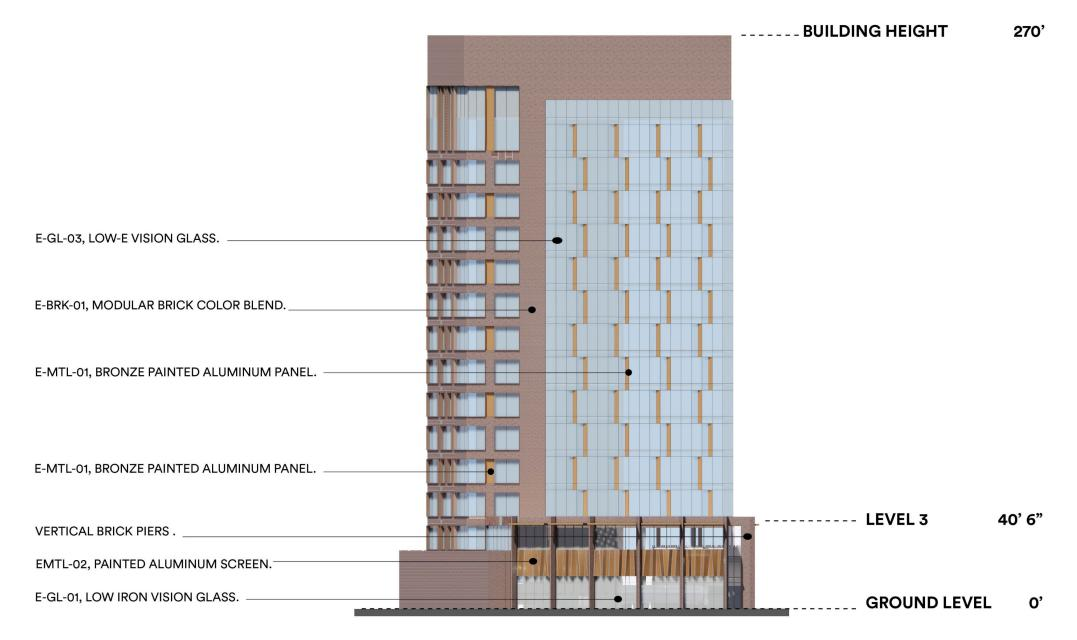


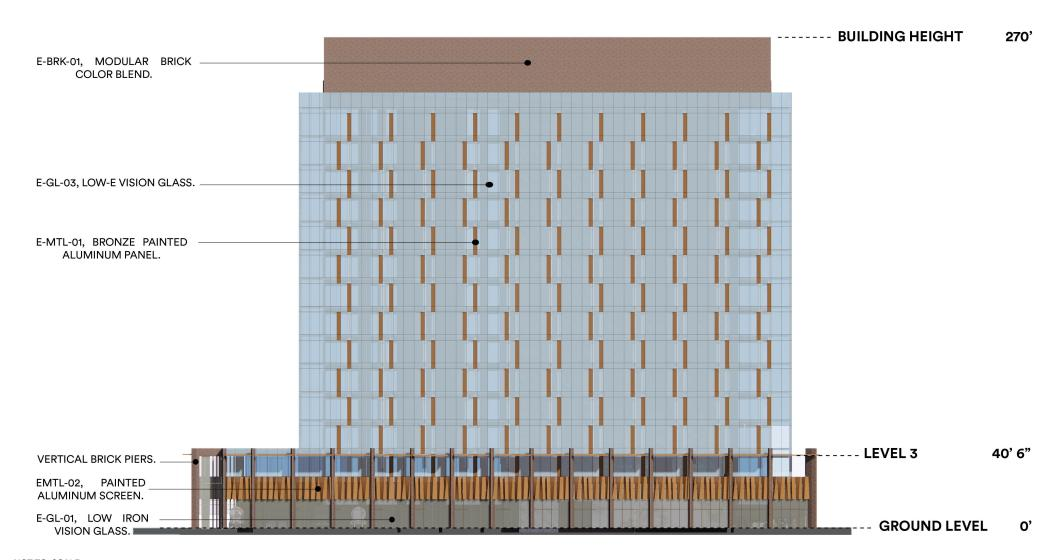


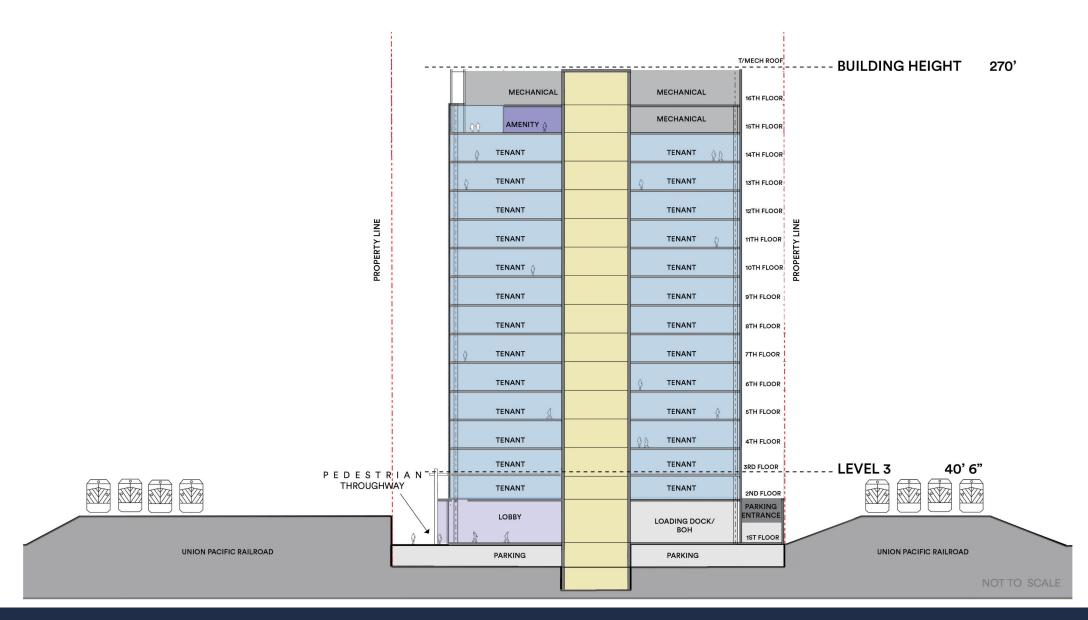
BUILDING ELEVATIONS - NORTH




BUILDING ELEVATIONS - EAST









ROOFTOP TERRACE WITH CITY VIEW

BLENDED BRICK MASS TO NORTH TERMINATES AT MECHANICAL ROOF ENCLOSURE

FLOOR TO FLOOR LOW-E VISION GLASS

BRONZE PAINTED ALUMINUM PANELS LOCATED ALONG THE FAÇADE CREATES A DYNAMIC RHYTHM

PLANTED TERRACE THAT
ACTIVATES PODIUM ZONE
ENHANCING TENANT AND STREET
LEVEL EXPERIENCE

PAINTED ALUMINUM FOLDED SCREEN CREATING DEPTH AND RECALLING THE RAIL LINE HISTORY AND CONTEXT

FLOOR TO CEILING VISION GLASS PROMOTING A CONNECTION AT THE STREET LEVEL ENHANCING ACTIVE STREET SCAPE AND PEDESTRIAN THROUGHWAY



FLOOR TO FLOOR LOW-E VISION GLASS

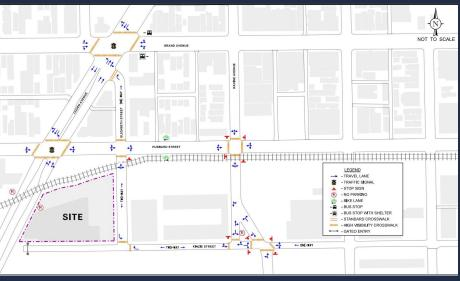
BRONZE PAINTED ALUMINUM PANELS LOCATED ALONG THE FAÇADE CREATES A DYNAMIC RHYTHM

PAINTED ALUMINUM FOLDED SCREEN CREATING DEPTH AND RECALLING THE RAIL LINE HISTORY AND CONTEXT

BRICK PIERS LEND TEXTURE AND CONTEXT WHILE ESTABLISHING A RHYTHMIC ARCADE EFFECT THAT ENHANCES STREET AND PEDESTRIAN EXPERIENCE

FLOOR TO CEILING VISION GLASS PROMOTING A CONNECTION AT THE STREET LEVEL ENHANCING ACTIVE STREETSCAPE AND PEDESTRIAN THROUGHWAY






17-8-0904 Transportation, Traffic and Parking

- PROMOTE SAFE AND EFFICIENT CIRCULATION OF PEDESTRIANS, CYCLISTS AND MOTOR VEHICLES
- ENCOURAGE THE USE OF MASS TRANSIT AND BICYCLE USE
- MINIMIZE AND MITGATE EXISTING TRAFFIC PATTERNS IN THE VICINITY
- ENSURE ACCESSIBILTY FOR PERSONS WITH DISABILITES
- MINIMIZE THE VIEW OF LOADING AND SERVICE AREA BY PROVIDING DEPTH IN LOADING BAYS
- MINIMIZE THE VISUAL IMPACT OF VEHICLE PARKING ON THE SITE BY PLACING PARKING BELOW GRADE
- IMPROVE PEDESTRIAN ORIENTATION


TRANSPORTATION, TRAFFIC, AND PARKING




- GIVEN THE LOCATION OF THE SITE WITHIN AN URBAN AREA AND ITS PROXIMITY TO ALTERNATIVE MODES OF TRANSPORTATION, THE TOTAL NUMBER OF NEW VEHICLE-GENERATED TRIPS WILL BE REDUCED.
- THE EXISTING STREET SYSTEM GENERALLY HAS ADEQUATE CAPACITY TO ACCOMMODATE THE TRAFFIC THAT WILL BE GENERATED BY THE PROPOSED DEVELOPMENT.
- IT IS RECOMMENDED THAT THE TRAFFIC SIGNAL AT THE INTERSECTION OF OGDEN AVENUE WITH HUBBARD STREET BE MODIFIED TO ALLOW FOR THE PROVISION OF A PROTECTED SOUTHBOUND LEAD PHASE.
- THE INTERSECTION OF OGDEN AVENUE WITH GRAND AVENUE SHOULD BE MONITORED IN THE FUTURE TO DETERMINE IF THE BACKGROUND TRAFFIC VOLUMES RESULT IN THE NEED FOR TRAFFIC SIGNAL TIMING MODIFICATIONS.
- THE INTERSECTION OF RACINE AVENUE WITH HUBBARD STREET SHOULD BE MONITORED IN THE FUTURE TO DETERMINE IF THE BACKGROUND TRAFFIC VOLUME INCREASES WILL RESULT IN THE NEED FOR A TRAFFIC SIGNAL.
- GIVEN THE LIMITED VOLUME OF NORTHBOUND TRAFFIC THAT UTILIZES THE WEST LEG OF RACINE AVENUE AND DUE TO THE SIGHT DISTANCE RESTRICTIONS FOR NORTHBOUND VEHICLES THAT ARE CREATED BY EXISTING ON-STREET PARKING AND LANDSCAPING, CONSIDERATION SHOULD BE GIVEN TO CONVERTING THE WEST LEG OF RACINE AVENUE AT ITS TWO-WAY STOP SIGN CONTROLLED INTERSECTION WITH KINZIE STREET TO ONE-WAY SOUTHBOUND ONLY.
- THE PROPOSED GARAGE ACCESS DRIVE ON ELIZABETH STREET WILL ADEQUATELY ACCOMMODATE THE TRAFFIC GENERATED BY THE PROPOSED DEVELOPMENT WITH OUTBOUND MOVEMENTS SHOULD BE UNDER STOP SIGN CONTROL. VISUAL WARNING DEVICES SHOULD BE PROVIDED AT THE GARAGE EXIT.

1.1 DESIGN EXCELLENCE

- 1. Proposed building's massing breaks down volume and reinforces desirable urban features within the west loop.
- 2. High performance curtain wall uses latest technology and state of the art construction.
- 3. Incorporates vibrant public open space which integrates into the future development plan of the neighborhood.
- 4. Brick, bronze and glass material palette is inspired by the history of the neighborhood rail economy and the character of existing neighborhood buildings.
- 5. Exceeds the requirements of the sustainable development policy by targeting Leed Silver and Well certifications.



1.2 PRESERVE AND ENHANCE STREET WALLS



1.3 DESIGN OF BUILDING BASE

- 1. Office lobby and flexible event space promote an active public realm.
- 2. The base volume is articulated with masonry piers, decorative metal panel, and glazing with active program that all lends texture through contextual materiality.
- 3. The base is articulated as a 2-story volume, relating to the 3 story residential building to the East.
- 4. Active gathering areas promote a lively environment.



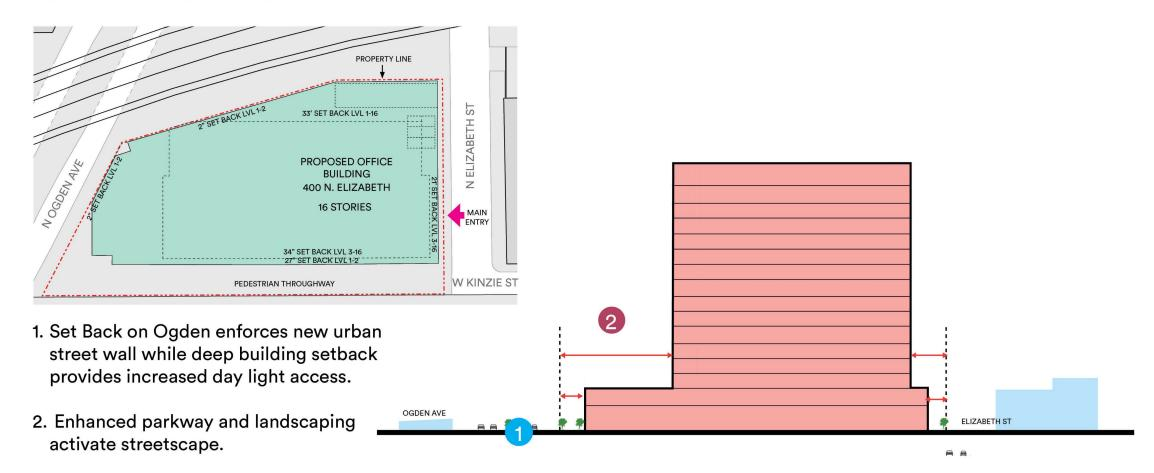


1.5 ARCHITECTURAL COMPONENTS 1.6 MATERIAL GUIDELINES

- 1. Building entrance near the corner, and within a transparent lobby space making it easily identifiable.
- 2. Bronze, brick and glass enhance industrial and rail-oriented neighborhood character.
- 3. Punched brick volume to the north emphasizes the industrial past while the advanced curtain wall system to the south emphasizes the modern, technological future of the West Loop.
- 4. Level 16 plane is recessed, creating outdoor space.




3.2 SITE SPECIFIC GUIDELINES - OGDEN AVE

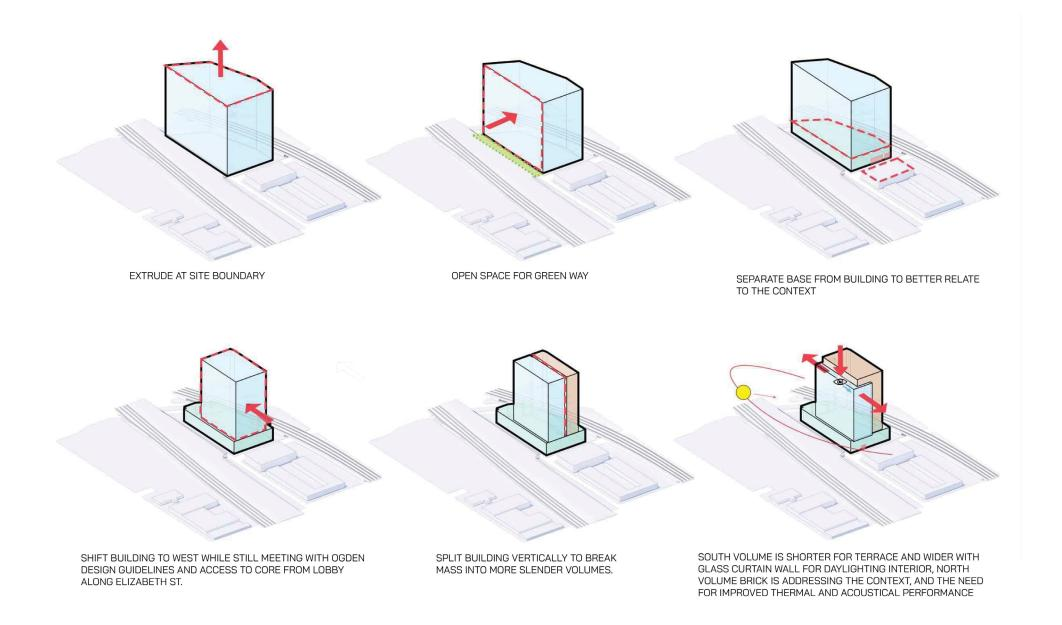


4.0 PUBLIC REALM GUIDELINES

- 1. Pedestrian throughway with landscaping, art and food/retail opportunities creates a public connection to the current and future transit infrastructure and to the West Loop.
- 2. Bicycle zones promote bike safety.
- Rich material and texture palette combined with art and nature create a beautiful and enjoyable streetscape.





URBAN DESIGN





- Project provides landscaped pedestrian throughway with lighting and paving features
- Use of open space and plantings enhance public pedestrian/street experience



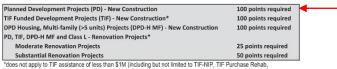


Chicago Sustainable Development Policy 2017.01.12



Compliance Options	Poin	ts Required		Sustainable Strategies Menu																															
Compliance Paths Options Without Certification		Number of Optional Points Required New Construction / Substantial Rehab / Moderate Rehab	1.1 Achieve WELL Building Standard	Energy							Stormwater							Landscapes			Green Roofs		Water		Transportation						Solid Waste	Work Force	Wil	ldlife	
					Choose one			Choose one		Choose one		•								Choose one		Choose one											Choo	Choose one	
	Starting Points			2.1 Designed to earn the Energy Star	2.2 Exceed Energy Code (5%)	2.3 Exeed Energy Code (10%)	2.4 Exeed Energy Code (25%)	2.5 Exeed Energy Code (40%)	2.6 Onsite Renewable Energy (3%)	2.7 Onsite Renewable Energy (5%)	3.1 Exceed Stormwater Ordinance by 25%	3.2 Exceed Stormwater Ordinance by 50%	3.3 100% Stormwater Infiltration	3.4 Sump Pump Capture & Reuse	3.5 100-year detention for lot-to-lot buldings	3.6 100-year Detention for Bypass	4.1 Working Landscapes	4.2 Natural Landscapes	4.3 Tree Planting	4.4 Achieve Sustainable Sites Certification	5.1 Green Roof 50-100%	5.2 Green Roof 100%	6.1 Indoor Water Use Reduction (25%)	6.2 Indoor Water Use Reduction (40%)	7.1 Proximity to Transit Service	Bikeshare Sponsors	7.3 Bike Parking Residential	7.4 Bike Parking Commercial & Industrial	7.5 EV Charging Stations	7.6 EV Charger Readiness	7.7 CTA Digital Displays	8.1 80% Waste Diversion	8.2 Workforce Development	9.1 Bird Protection (Basic)	9.2 Bird Protection (Enhanced)
Il Options Available	0	100 / 50 / 25	40	30	20	30	40	50	10	20	10	20	40	5	5	5	5	5	5	20	10	20	10	20	5	5	5	5	10	5	5	10	10	5	10
ptions With Certification		100100120		00	20	- 00	10	00	10	Lo	10	20	10	0	-	-	Ů			20	10	20	10	20	0	-			10		0	10	10	-	
EED Platinum	95	5/0/0	40	NA	NA	NA	NA	NA	NA	NA	10	20	40	5	5	5	NA	NA	NA	20	10	20	NA	NA	NA	5	NA	NA	NA	5	5	NA	10	5	1
EED Gold	90	10/0/0	40	NA	NA	NA	NA	50	10	20	10	20	40	5	5	5	5	NA	5	20	10	20	NA	NA	NA	5	NA	NA	10	5	5	10	10	5	
EED Silver	80	20/0/0	40	NA	NA	NA	40	50	10	20	10	20	40	5	5	5	5	5	5	20	10	20	NA	20	NA	5	NA	NA	10	5	5	10	10	5	
reen Globes 4-Globes	90	10/0/0	40	NA	NA	NA	NA	50	10	20	10	20	40	5	5	5	5	NA	5	20	10	20	NA	NA	NA	5	NA	NA	10	5	5	10	10	5	
reen Globes 3-Globes	80	20/0/0	40	NA	NA	NA	40	50	10	20	10	20	40	5	5	5	5	NA	5	20	10	20	NA	NA	NA	5	NA	NA	10	5	5	10	10	5	177
reen Globes 2-Globes	70	30/0/0	40	NA	NA	NA	40	50	10	20	10	20	40	5	5	5	5	5	5	20	10	20	NA	20	NA	5	NA	NA	10	5	5	10	10	5	
ving Building Challenge	100	0/0/0	40	NA	NA	NA	NA	NA	NA	NA	10	20	40	5	5	5	NA	NA	NA	20	NA	NA	NA	NA	NA	NA	NA	NA	10	5	NA	NA	10	5	1 8
ving Building Challenge Petal	90	10/0/0	40	NA	20	30	40	50	NA	NA	10	20	40	5	5	5	5	NA	5	20	10	20	10	20	NA	5	NA	NA	10	5	5	10	10	5	
nterprise Green Communities*	80	20/0/0	40	NA	NA	NA	NA	NA	10	20	10	20	40	5	5	5	5	5	5	20	10	20	10	20	5	5	NA	NA	10	5	5	10	10	5	
assiveHouse	70	30/0/0	40	NA	NA	NA	NA	NA	10	20	10	20	40	5	5	5	5	5	5	20	10	20	10	20	5	5	5	5	10	5	5	10	10	5	

^{*}only available to affordable housing projects funded by DPD's Housing Bureau



Streamlined TIF and SBIF programs)

Moderate Renovation Projects = projects including partial or minor upgrades to building sytems and minor repairs to the exterior envelope Substantial Renovation Projects = projects including new and/or upgraded building systems and extensive repairs to the exterior envelope

- Planned Development Project required to have 100 points
- Project to achieve 120 points via:
 - 80 pts. LEED Silver Certification
 - 40 pts. WELL Certification
- Strategies include:
 - Storm Detention
 - Proximity to transit
 - EV charging station / readiness

Stormwater Management

- REGULATED DEVELOPMENT REQUIRING BOTH RATE AND VOLUME CONTROL
- ANTICIPATED NEED FOR DETENTION VAULT
- VOLUME CONTROL WILL BE ACHIEVED THROUGH THE USE OF GREEN ROOFS

STORMWATER MANAGEMENT ORDINANCE COMPLIANCE

400 N. Elizabeth Public Benefits

- Estimated construction jobs:2,400
- •Estimated life-science jobs:1,350
- •Street level café open to the public
- •Improved streetscape along east side of Ogden Avenue between Kinzie & Hubbard
- •Pedestrian way created on vacated Kinzie connecting the neighborhood to Ogden Avenue and a potential Metra station. The pedestrian way will have lighting, seating, art mural(s) and landscaping. Could be a place for food trucks at lunch
- •Zoning bonus payment to 8.1 FAR of approximately \$4,471,000 (\$447,100, at 10%, for the neighborhood)

Applicant has agreed to help fund or facilitate completion of the following:

- •Installation of left turn signal for southbound Ogden Avenue onto eastbound Hubbard Street
- •If and when warranted, installation of a traffic signal at the intersection of Racine Avenue and Hubbard Street
- •Signal modification from eastbound and westbound approaches to northbound and southbound approaches during weekday morning peak hours at intersection of Ogden Avenue and Grand Avenue
- •Conversion of southbound Racine Avenue to one way at Kinzie Street
- •Ogden and Hubbard intersection incandescent signal heads and countdown pedestrian signals to be replaced with LED signal heads
- •Flashing or one or double-sided stops at Grand Avenue and Racine Streets
- •Landscaping along Hubbard Street north of Union Pacific railroad tracks
- •Repairs to sidewalks and viaduct and installation of lighting and public art at Elizabeth Street viaduct
- Creation of pedestrian park at Racine Avenue and Kinzie Street

ECONOMIC AND COMMUNITY BENEFITS



■ ★ DPD Recommendations (staff to complete)