# CHICAGO PLAN COMMISSION Department of Planning and Development

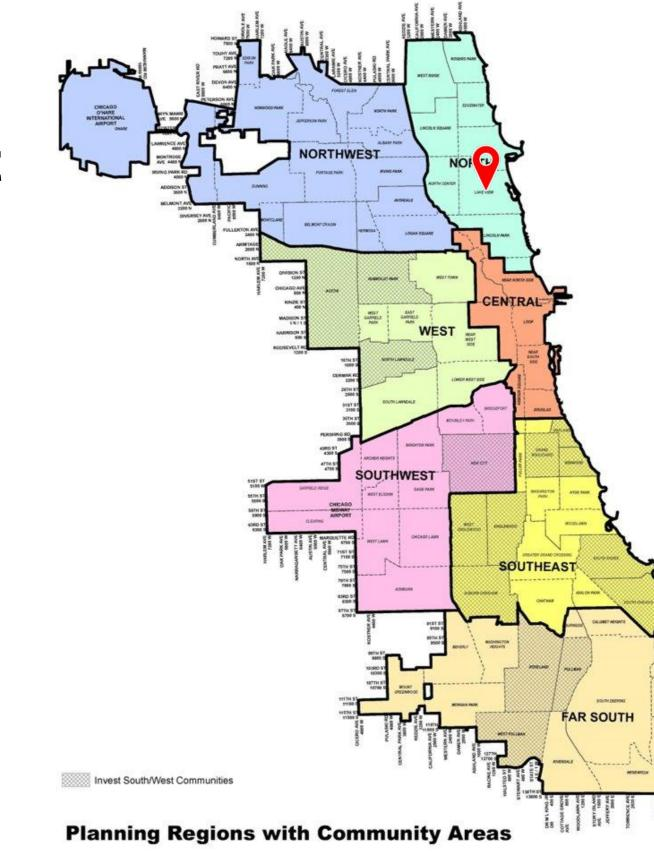
900 W Nelson Site Plan Approval PD 50 Illinois Masonic Hospital (44 Ward)





# **X** Community Area Snapshot

- North Region
- Lake View Community Area
- •44<sup>th</sup> Ward Alderman Tunney







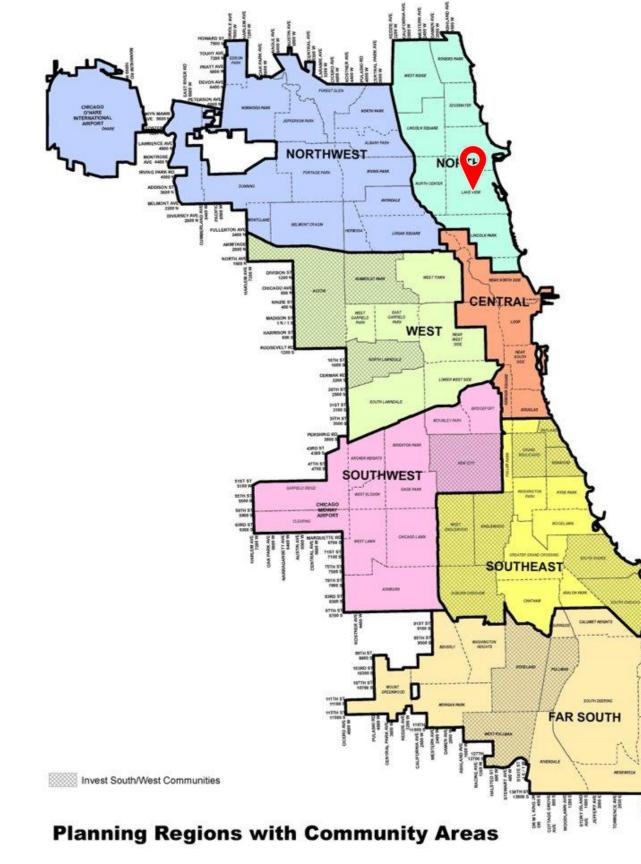
# **X** Community Area Snapshot

#### **COMMUNITY AREA INFORMATION:**

- **Lakeview Community**
- Total Population: 103,050
  - 78% White non-Hispanic
  - 9% Hispanic or Latino
  - 4% Black non-Hispanic
  - 7% Asian non-Hispanic
- Median Income: \$92,386

SOURCE: CMAP COMMUNITY DATA SNAPSHOT; LAKE VIEW, CHICAGO COMMUNITY AREA, AUGUST 2021 RELEASE



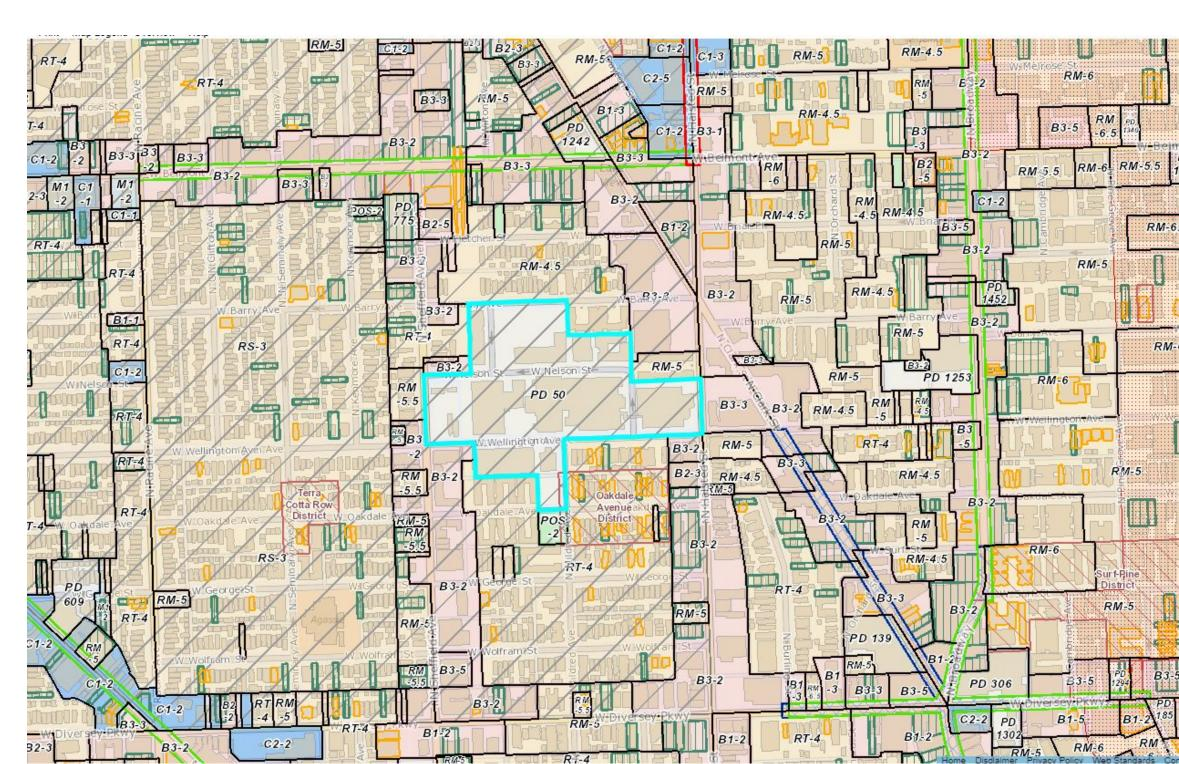


# **Zoning Information**

#### -Current Zoning:

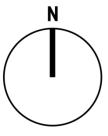
- **C2-2**
- M1-2
- RS-3
- **Future Zoning:** No
  Change
- **Net Site Area:** 588,687





# **AERIAL**








Vacated W. Nelson St. looking northeast



Barry St. looking southwest



Barry St. looking east



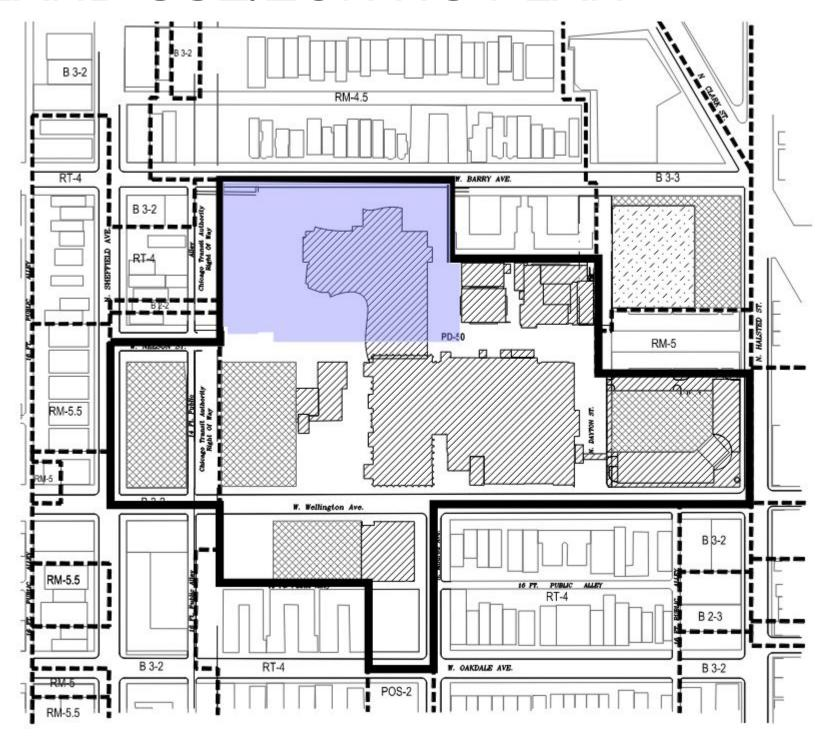
Barry St. looking west


# NORTH STREETSCAPE – BARRY AVENUE






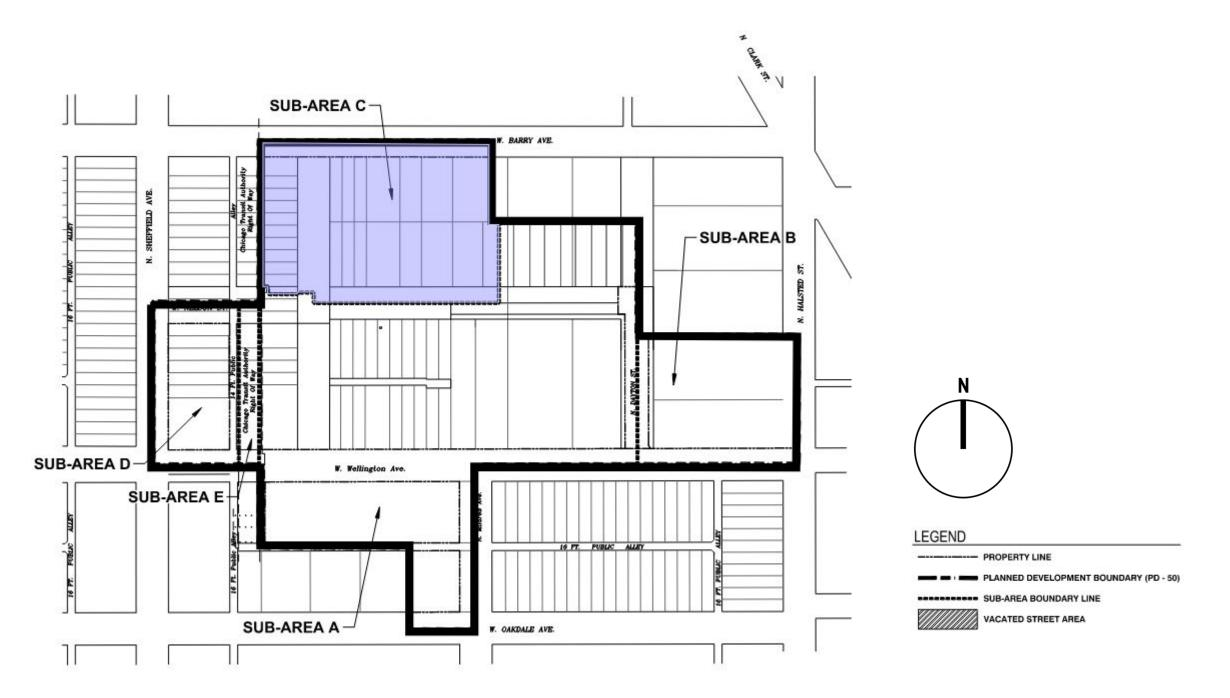
# LAND USE/ZONING PLAN



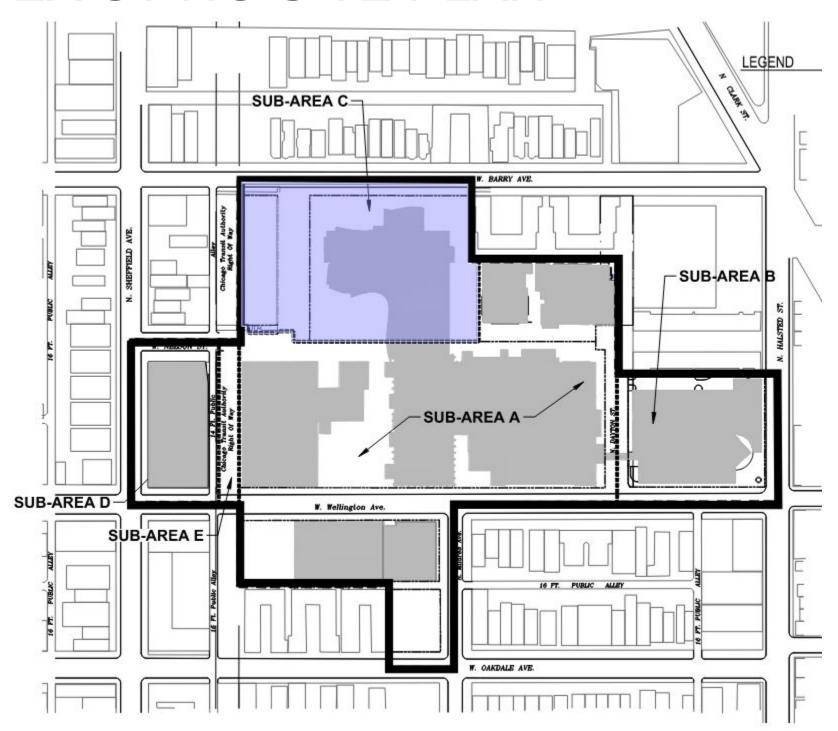


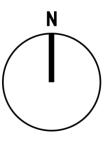


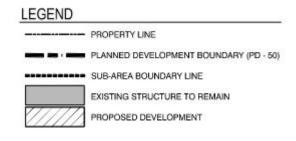
# SUB-AREA PLAN



# **EXISTING SITE PLAN**

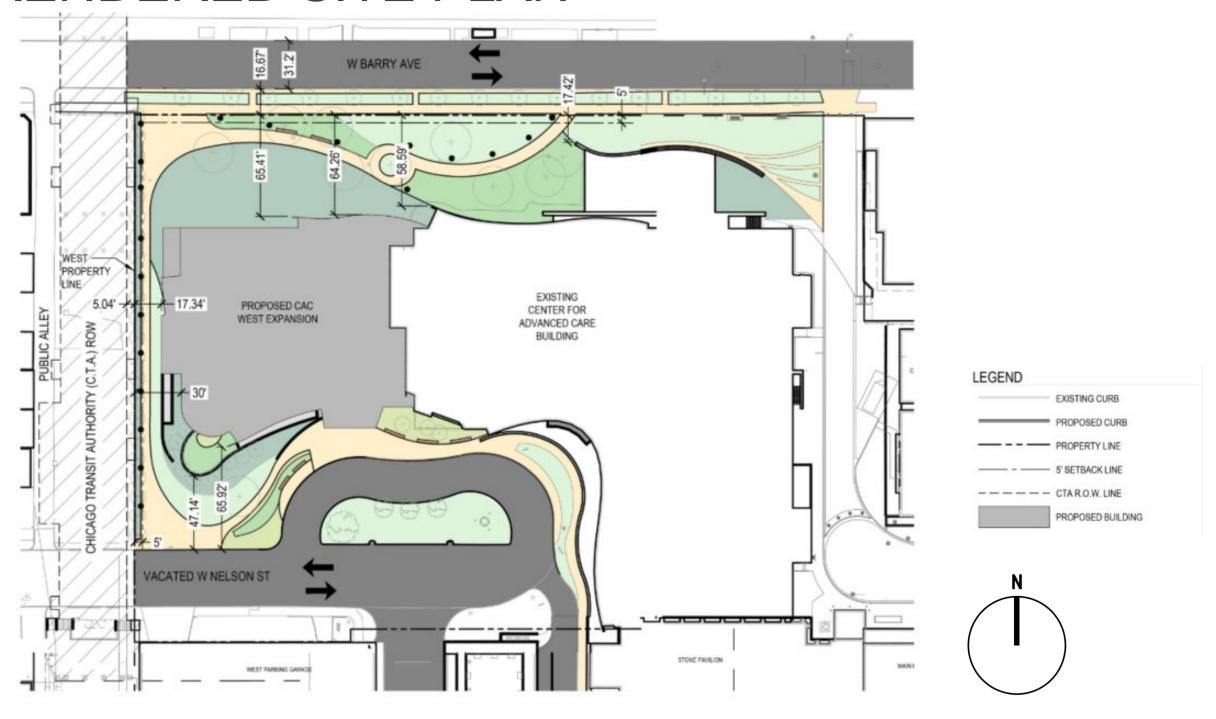




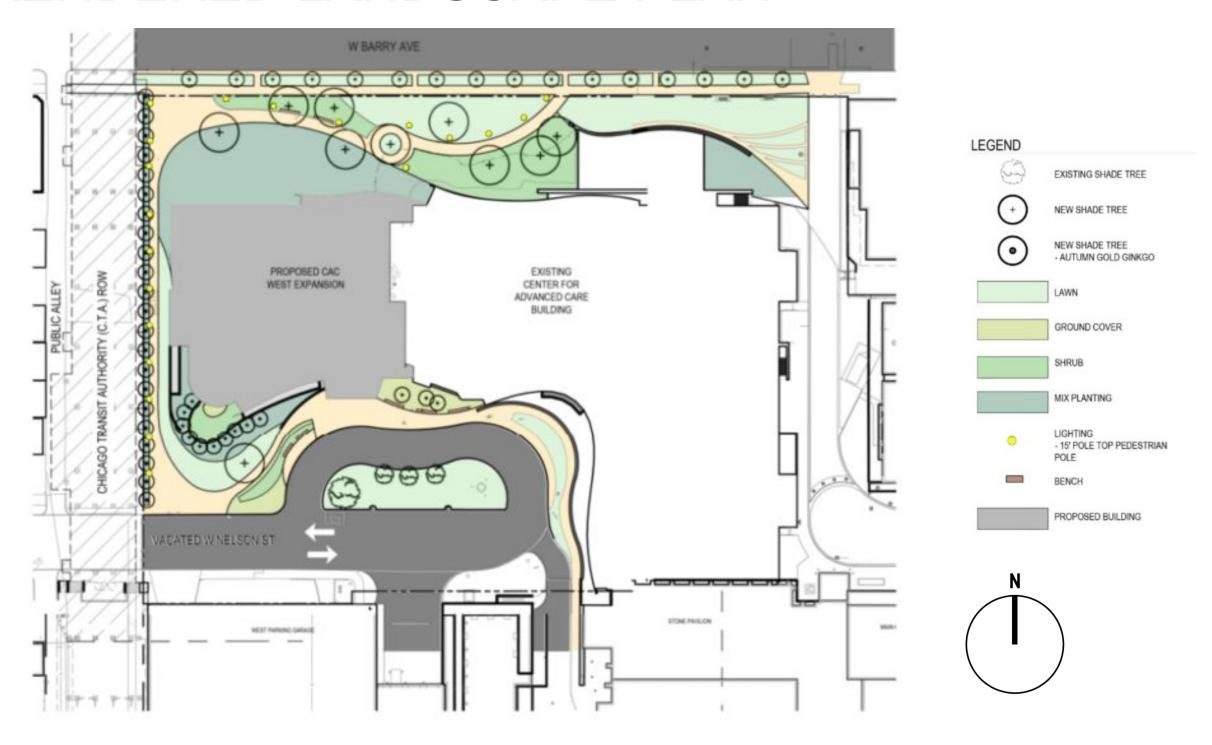




#### RENDERED SITE PLAN



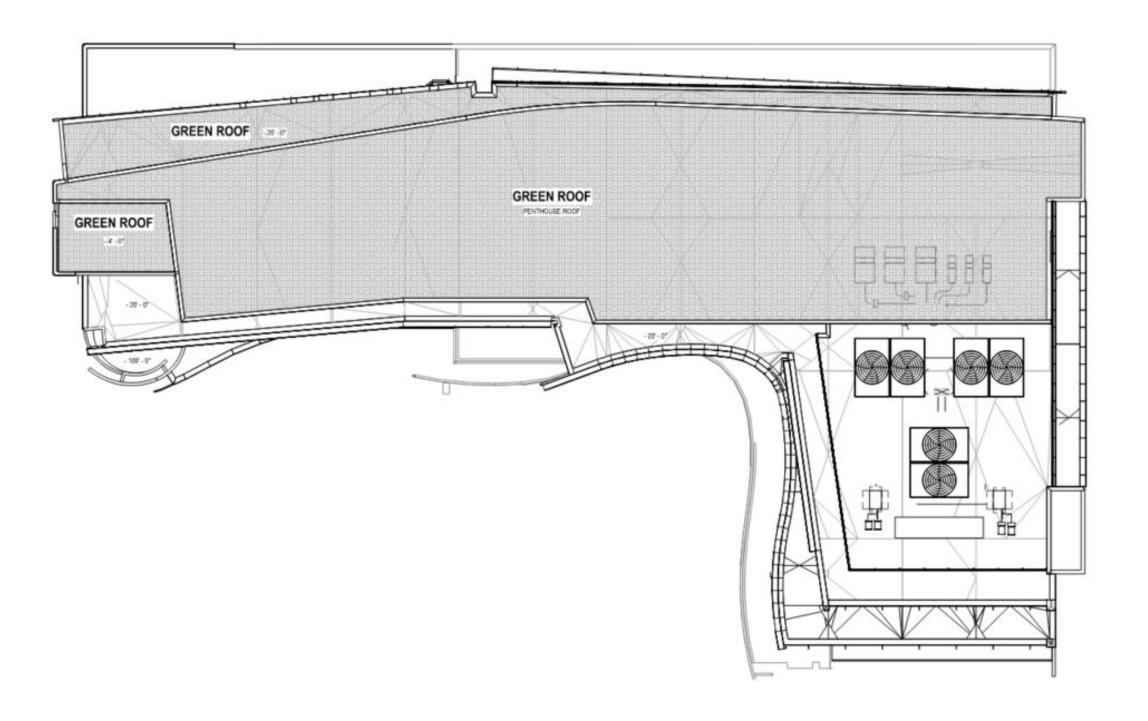
#### RENDERED LANDSCAPE PLAN

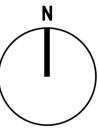


# **ENLARGED SITE PLAN**

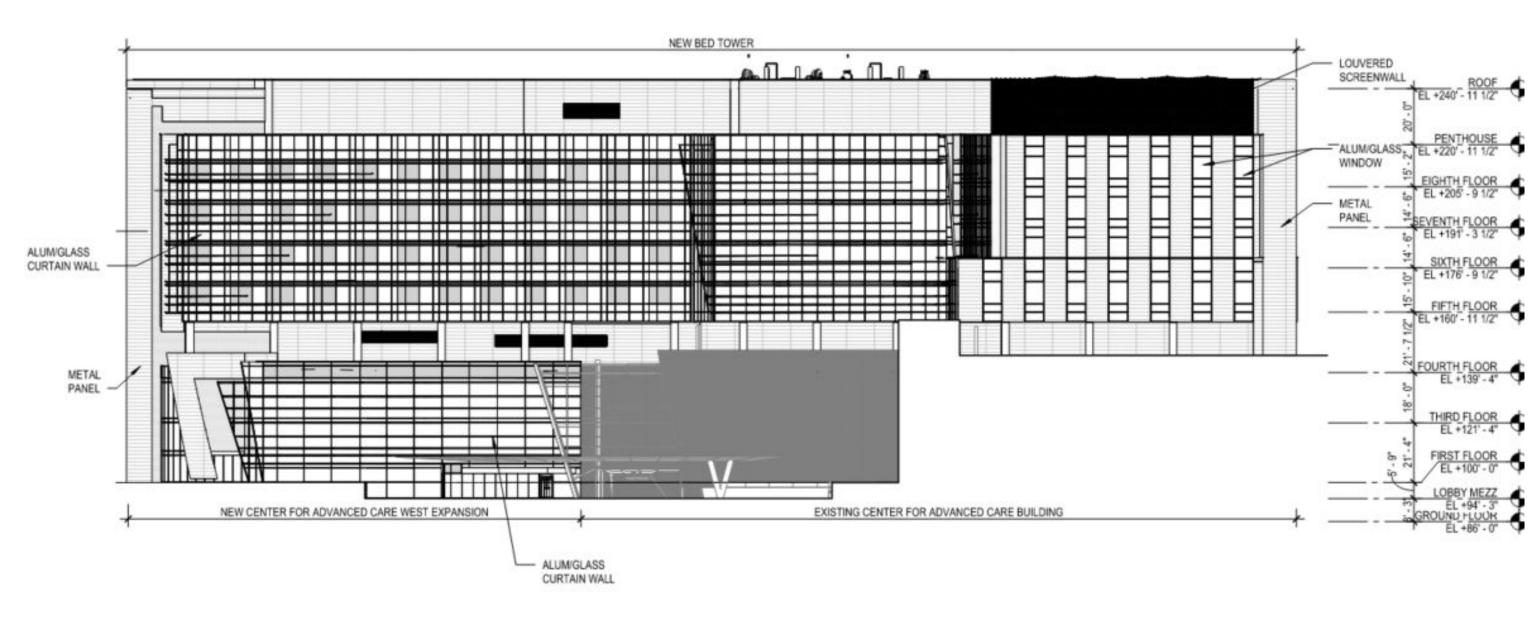


# **ROOF PLAN**

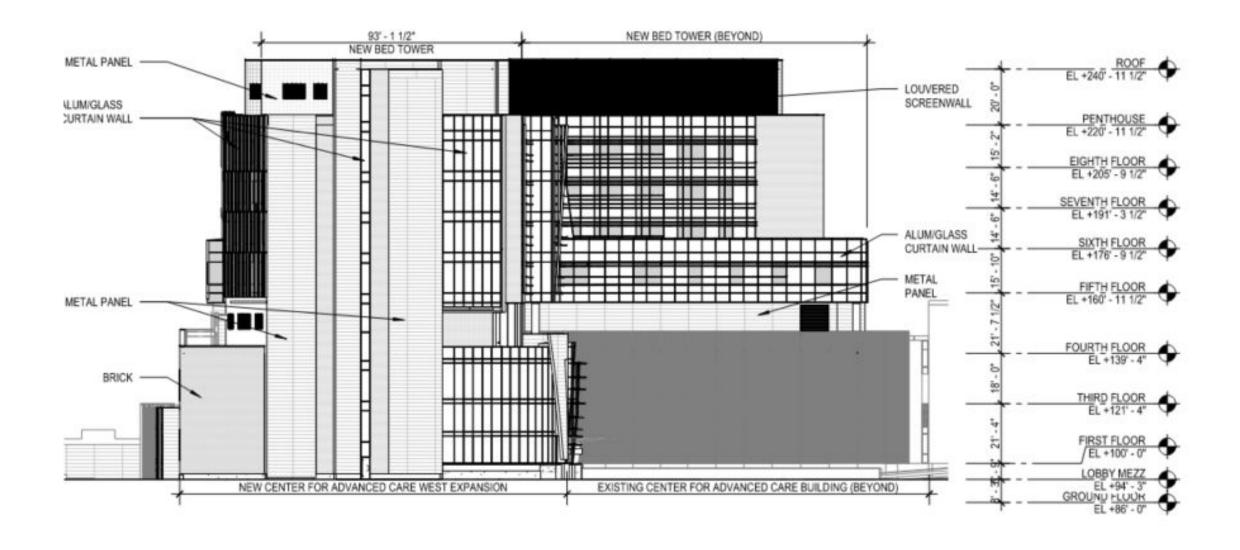




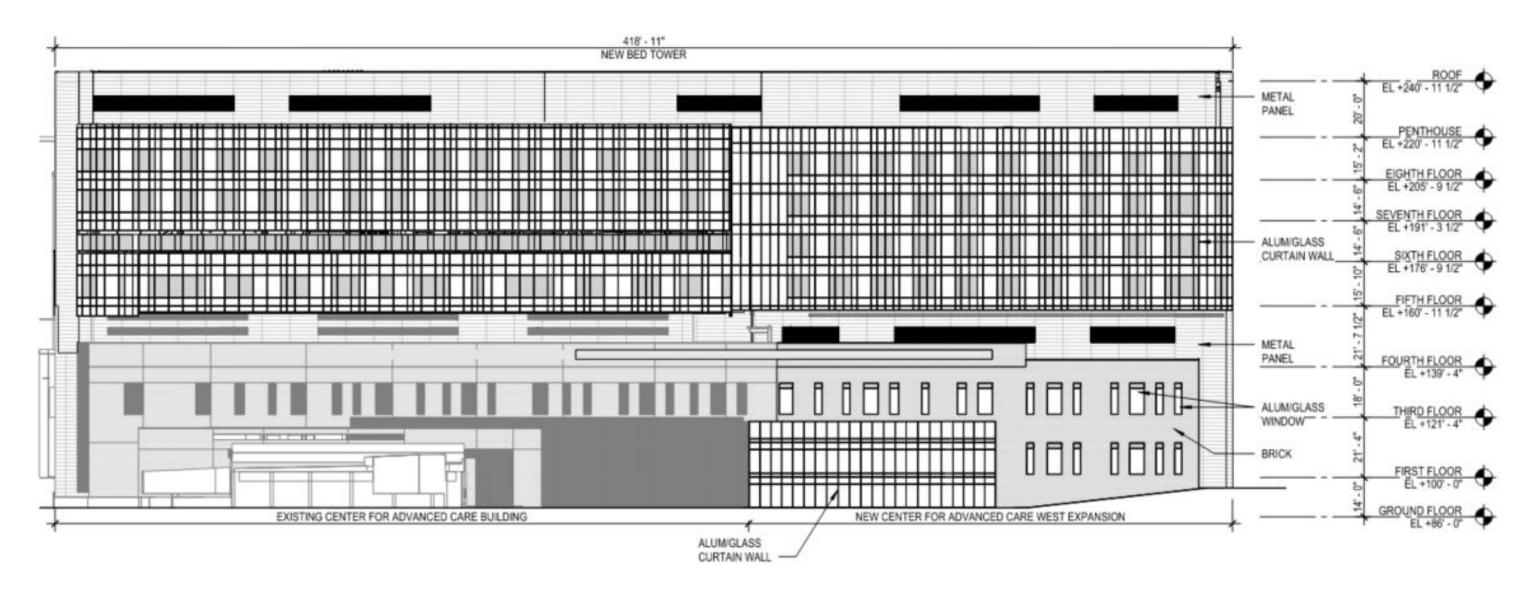
#### SOUTH ELEVATION



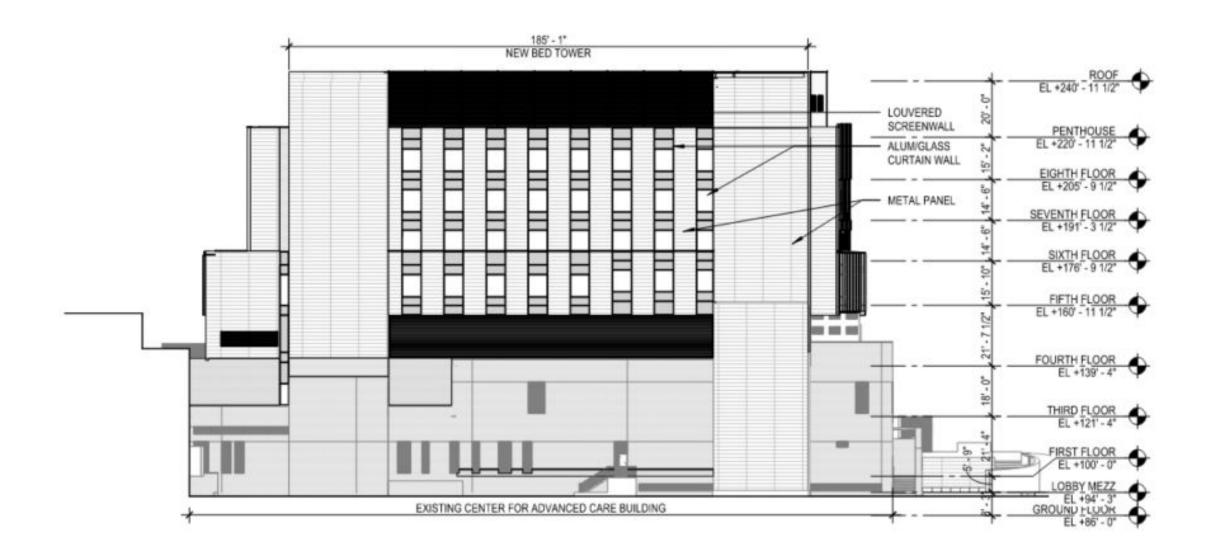
#### WEST ELEVATION

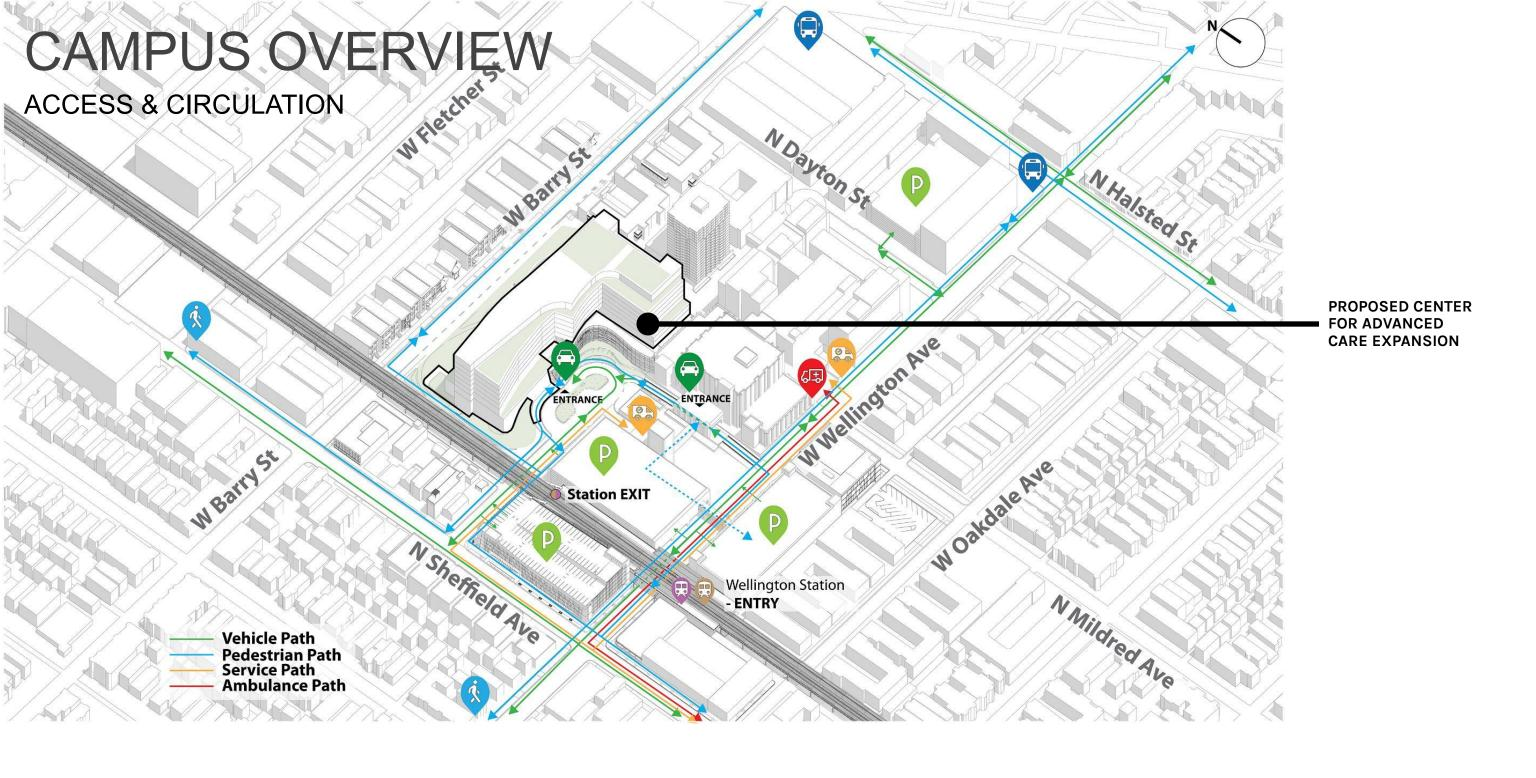


#### NORTH ELEVATION



#### **EAST ELEVATION**











#### PROJECT SUSTAINABLE PLAN

• We anticipate achieving 100pts by getting the project certified LEED Silver



CERTIFIED

• Green Roof (Compliance Path 5.1)



• 80% Waste Diversion (Compliance Path 8.1)





#### Recommendations

- No vote taken today
- Commissioner's comments from this courtesy presentation will be incorporated into the Department of Planning and Development's Site Plan Approval determination

