# Leavitt Neighborhood Greenway

**Diversey to Berwyn** 

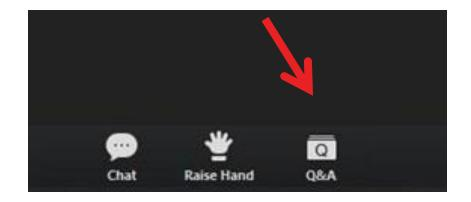
Community Meeting July 10th, 2023



#### **Questions & Comments**

We will answer as many questions as we can during tonight's meeting

- Please type your question into the Q&A box and we'll answer as many questions as possible at the end
- Meeting materials will be made available at: <u>www.ChicagoCompleteStreets.org</u>
- Additional questions and comments can be emailed to: info@chicagocompletestreets.org





#### Leavitt Neighborhood Greenway


- Diversey to Rosehill Cemetary
- Lincoln Square & North Center community areas
- ► 3.3 miles

No changes to on-street parking





- Low-volume residential streets designated for people biking
- Low-stress alternative to busier streets
- Formalize already popular routes
- Often include traffic calming
- Connect to community assets like schools and parks





- Low-volume residential streets designated for people biking
- Low-stress alternative to busier streets
- Formalize already popular routes
- Often include traffic calming
- Connect to community assets like schools and parks





- Low-volume residential streets designated for people biking
- Low-stress alternative to busier streets
- Formalize already popular routes
- Often include traffic calming
- Connect to community assets like schools and parks





- Low-volume residential streets designated for people biking
- Low-stress alternative to busier streets
- Formalize already popular routes
- Often include traffic calming
- Connect to community assets like schools and parks





- Low-volume residential streets designated for people biking
- Low-stress alternative to busier streets
- Formalize already popular routes
- Often include traffic calming
- Connect to community assets like schools and parks







SHARED LANE
BIKE LANE
BUFFERED BIKE LANE
NEIGHBORHOOD GREENWAY
PROTECTED BIKE LANE
OFF-STREET TRAILS

Image: Comparison of the strength of the strengt of the strength of the strength of the strength of the str



# The Number of Families and Children in the Neighborhood is Growing

Change in Under 18 population (2011 to 2021)

- Chicago 12% decrease
- Neighborhood 27% increase
- Along Leavitt <u>43% increase</u>



#### People Walking and Biking are Disproportionately Harmed in Crashes

In the neighborhood, people walking and biking make up:

- 3% of all crashes
- **27%** of all injury crashes

42% of all fatal and serious injury crashes



# The Likelihood of Fatality Increases with Vehicle Speeds




**10%** Risk of Death or Severe Injury





**40%** Risk of Death or Severe Injury





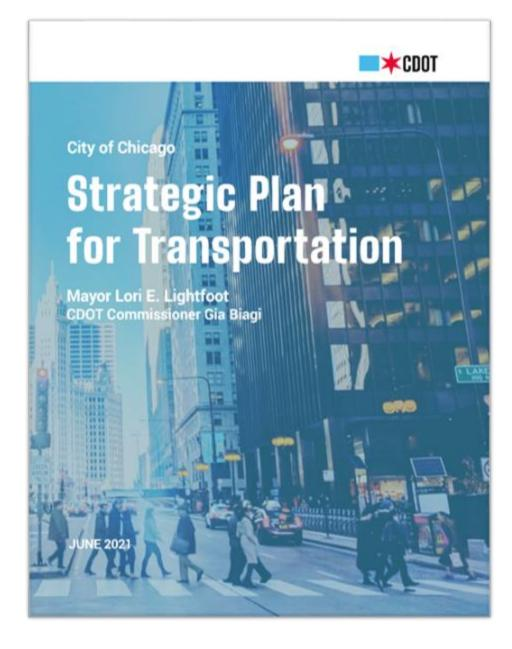
- Make the street safer for everyone whether they are walking, biking, or driving.
- Reinforce slower and more consistent vehicle speeds.
- Better organize the street so everyone is more predictable.
- Provide family-friendly connections for people not comfortable walking or biking on busier streets like Western or Damen.





#### **Strategic Plan for Transportation**

Make cycling a safe, affordable transportation option for more Chicagoans





## Chicago Cycling Strategy

Making everyday cycling safe and convenient by providing **more low-stress options** for getting around by bike, including protected bike lanes and **neighborhood greenways** 



Chicago Cycling Strategy




Spring 2023



#### **Chicago Climate Action Plan**


Make biking a viable options for all trips and expand high-quality and **low-stress on-street bikeways** 





#### Lincoln Square Master Plan


Establish a network of **low-stress bicycle facilities** throughout the neighborhood, including low-stress north/south and east/west bike routes






#### Western Avenue Corridor Plan

Improve east/west bike connections across Western and direct **north/south bike traffic to lower-stress routes** 



#### WESTERN AVENUE CORRIDOR STUDY

Chicago's community-driven vision for an equitable transit-oriented corridor





- Only non-arterial north/south street that connects through the neighborhood
- It features traffic signals at every major intersection to allow safe crossings
- Alternative to Western and Damen
- Already a popular route for families
- 8 Schools & 4 Parks





- Only non-arterial north/south street that connects through the neighborhood
- It features traffic signals at every major intersection to allow safe crossings
- Alternative to Western and Damen
- Already a popular route for families
- 8 Schools & 4 Parks





- Only non-arterial north/south street that connects through the neighborhood
- It features traffic signals at every major intersection to allow safe crossings
- Alternative to Western and Damen
- Already a popular route for families
- 8 Schools & 4 Parks





- Only non-arterial north/south street that connects through the neighborhood
- It features traffic signals at every major intersection to allow safe crossings
- Alternative to Western and Damen
- Already a popular route for families
- 8 Schools & 4 Parks





- Only non-arterial north/south street that connects through the neighborhood
- It features traffic signals at every major intersection to allow safe crossings
- Alternative to Western and Damen
- Already a popular route for families
- 8 Schools & 4 Parks





- Only non-arterial north/south street that connects through the neighborhood
- It features traffic signals at every major intersection to allow safe crossings
- Alternative to Western and Damen
- Already a popular route for families
- 8 Schools & 4 Parks

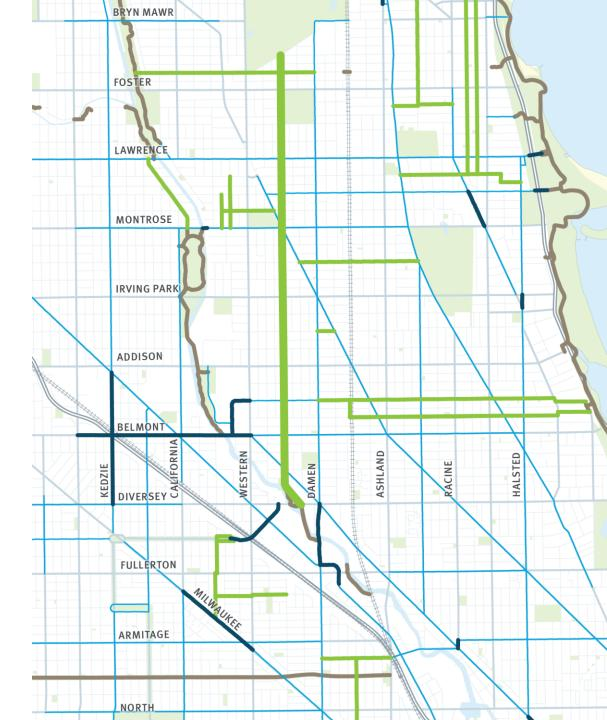




#### **Connecting a Growing Low-Stress Bike Network**

#### **Existing Bike Network**

- Protected Bike Lanes
- Neighborhood Greenways

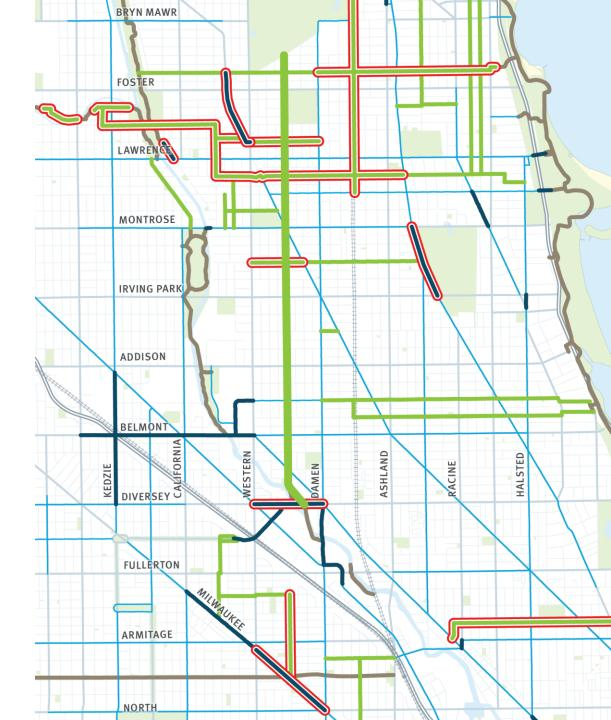




#### **Connecting a Growing Low-Stress Bike Network**

#### **Existing Bike Network**

- Protected Bike Lanes
- ---- Neighborhood Greenways
- **Upcoming Low-Stress Bikeways**
- Protected Bike Lanes
- Neighborhood Greenways







20 MPH Speed Limit



High Visibility Crosswalks



**Smooth Speed Humps** 



Formalize Two-Way Biking





**Curb Extensions** 



**Patching & Repaving** 

## Project **Elements**


Signage

#### Where Leavitt is Two-Way – Shared Lanes






#### Where Leavitt is Two-Way – Advisory Bike Lanes





#### Where Leavitt is One-Way – Contraflow Bike Lane

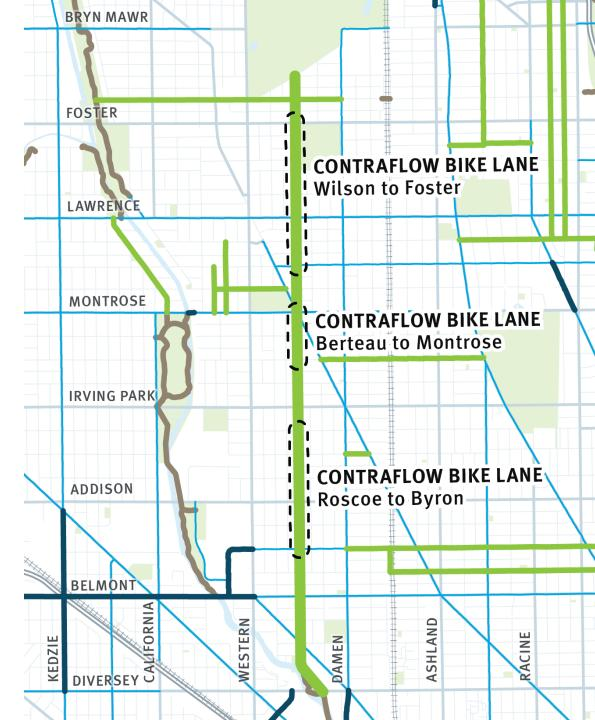
- Allows two-way bicycle traffic on one-way streets
- "Desire lines" where bicyclists are already riding in both directions
- Organize the street so motorists know where to expect bike riders
- Slow automobile traffic to safer speeds





#### Where Leavitt is One-Way Contraflow Bike Lane

- Allow two-way bicycle traffic on one-way streets
- "Desire lines" where bicyclists are already riding in both directions
- Organize the street so motorists know where to expect bike riders
- Slow automobile traffic to safer speeds





#### Montrose/Lincoln/Leavitt Intersection

- Planned signal project
- Provides opportunity for larger improvements
- Dedicated bike connection through cul-de-sac
- Design not yet started





#### **Project Timeline**

- Resurfacing and patching (ongoing)
- Speed Humps (following resurfacing and patching)
- Pavement Markings & Signage (following speed humps)
- Curb Extensions (late summer/early fall)
- Montrose/Lincoln/Leavitt Intersection (TBD)

