McKinley Park, Brighton Park, & Gage Park

Southwest Side Neighborhood Bike Network



Neighborhood Taskforce Meeting #2
July 19, 2023

WELCOME!

- We want to have an open conversation about biking and getting around your neighborhoods.
- We're here to listen to you.





INTRODUCTIONS

Is there anyone new who could not join us for the first taskforce meeting?

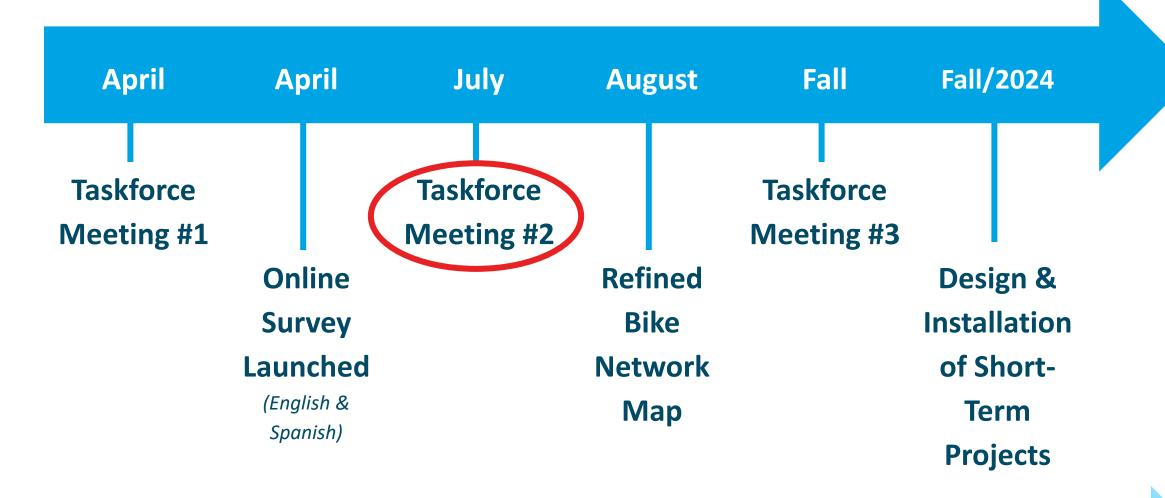


AGENDA

- Recap + Updates
- Engagement Plan
- Survey Progress
- Project Priorities




ANTICIPATED TIMELINE



Community Engagement

WHAT WE'VE DONE SINCE LAST MEETING

- Developed and initiated an engagement strategy
- Created and shared an online events calendar
- Created & distributed outreach material throughout the neighborhoods (ongoing)
- Began Learn to Ride at McKinley Park (ongoing)





WHAT WE'VE DONE SINCE LAST MEETING



- Developed and promoted a survey to better understand how people get around in the neighborhoods (ongoing)
- Canvassed community destinations with outreach material (ongoing)
- Met with additional community groups to promote and inform about the program (ongoing)



ENGAGEMENT STRATEGY



ENGAGEMENT STRATEGY

Targeted Engagement

- Youth met at parks, schools, & community organizations
- Business targeted & corridor outreach
- Community Destinations identified from Taskforce & survey

General Community Engagement

- <u>Learn to Rides</u> weekly at McKinley Park throughout summer
- <u>Community Outreach</u> Meet people where they are... parks, commercial corridors, transit stations
- <u>Printed Materials Distribution</u> –To community identified locations such ash: bike shops, parks, Aldermanic offices, health clinics
- Neighborhood Events Attend bike rides and community events
- Pop-Up Giveaways Planned bike light and helmet giveaways at community destinations
- Neighborhood Survey English & Spanish, online & in-person





YOUTH ENGAGEMENT

Outreach Strategies

- Provide Materials to You We can give you materials to collect feedback from young people
- Listening & Ride We join your bike rides and talk to young people
- Giveaway Pop-Up Events Planned giveaways for bike lights and helmets at community destinations
- Youth-Focused Bike Ride Bring these separate groups together for a joint, youth-focused bike ride through the community

Divvy can provide bicycles for your event!





BUSINESS ENGAGEMENT

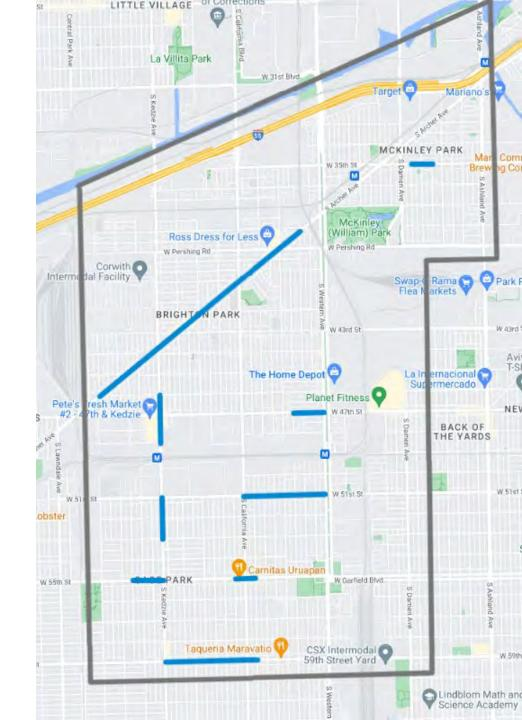
Corridor Outreach

Besides Archer, what other important corridors we should target and prioritize?

- Targeted business
 - Bike Shops
 - Pacos Tacos

Any other important businesses we make sure we contact?





LEARN TO RIDE









COMMUNITY OUTREACH & MATERIAL DISTRIBUTION

We've developed handouts, flyers, and maps that we have been distributing to:

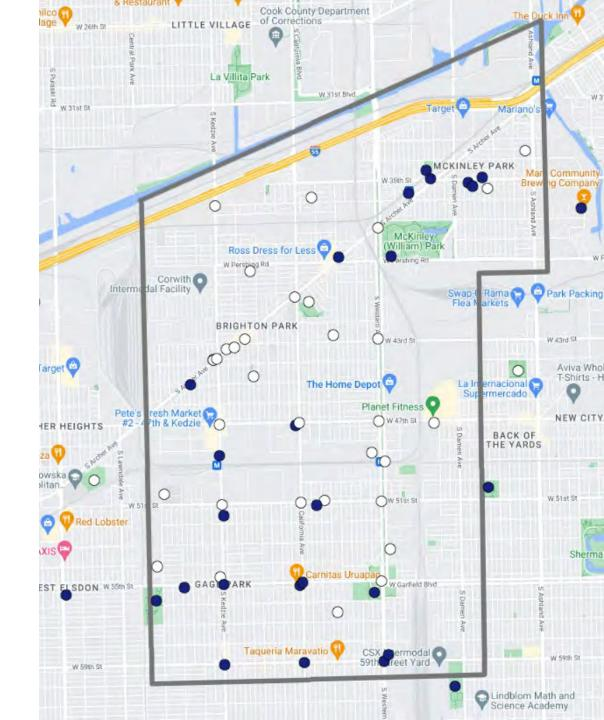
- Aldermanic offices
- Libraries
- Schools
- Transit
- Taskforce member organizations
- Health clinics
- Community centers

We've have also engaged with other community groups to inform and promote the program

Does anyone need any more materials?

Please continue to share on social media and with your networks!





NEIGHBORHOOD EVENTS

Upcoming Scheduled Events

- ▶ **7/19/23**: Targeted Business Outreach
- 7/22/23: Back to School Bash (12-2pm)
 - Peck Elementary
- ► **7/25/23**: Pop-Up Giveaway Event (10-12pm)
 - Senka Park

Any other events to attend since our last meeting?





NEIGHBORHOOD EVENTS

Other Planned Events

- Aldermanic Events (Upcoming)
- Back to School Events (Upcoming)
- Pop-Up Giveaway Events (Upcoming)
- Material Distribution (Ongoing)
- Neighborhood Organization Events (Ongoing)

Please continue to let us know about your events!









INITIAL SURVEY RESULTS

- Over <u>180</u> responses so far
- Keep spreading the word!





INITIAL SURVEY RESULTS: **DESTINATIONS**





INITIAL SURVEY RESULTS: **BARRIERS**





PROJECT PRIORITIES



Barriers to biking in the southwest side

Community reliant on motor vehicles





Barriers to biking in the southwest side

Poor street conditions








Barriers to biking in the southwest side

Lack of bike and pedestrian infrastructure









Barriers to biking in the southwest side

- Dangerous driving and heavy traffic including trucks
- Environmental issues/air quality







Barriers to biking in the southwest side

- Dangerous driving and heavy traffic including trucks
- Environmental issues/air quality









Barriers to biking in the southwest side

- Disjointed street network
- Limited street options connecting neighborhoods







Many people are already biking in the southwest side

- Young people & teenagers
- Day workers
- Children biking on sidewalks & in parks































WHAT WE'VE HEARD FROM THE COMMUNITY: **DESTINATIONS**

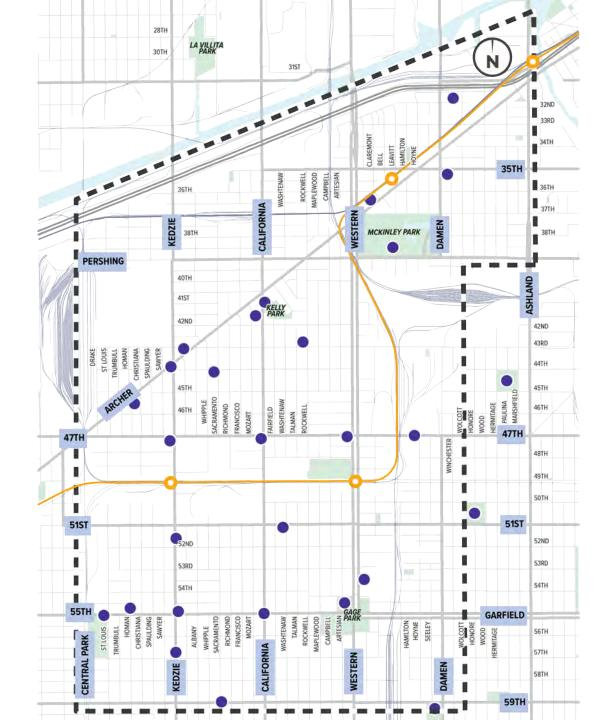
Within the Focus Area

- Schools
- Parks
- Transit
- Community Centers

Outside of the Focus Area

- Lakefront
- North across the canal





BARRIERS & ACCESS

Neighborhood Bike Network

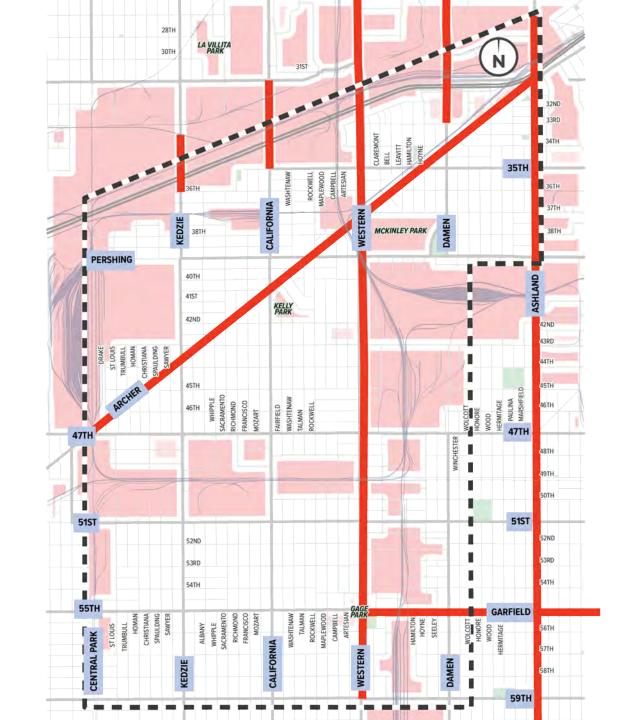






— Railroad





POTENTIAL BIKE NETWORK

Neighborhood Street



Side streets that focus on slowing cars and stopping cut-through traffic

Commercial Streets



Busier streets that would benefit from Protected Bike Lanes



NEIGHBORHOOD STREETS

Neighborhood bike routes are...

- Low-volume side streets designated for people biking
- More comfortable alternative to busy commercial streets
- Connect to community destinations such as: schools and parks
- Traffic signals/stop signs to help cross busy intersections

Neighborhood streets can be made more comfortable by...

- Reducing the Speed of Cars 20 MPH speed limit and traffic calming to encourage safe car speeds
- Reducing the Number of Cars Prohibiting cut-through traffic (both cars & trucks) at strategic locations






NEIGHBORHOOD BIKE ROUTES



Marked Shared Lanes



Contraflow Bike Lanes



Bike Lanes




NEIGHBORHOOD BIKE ROUTES - TRAFFIC CALMING



Concrete Bump-Outs



Raised Crosswalks



Smooth Speed Humps



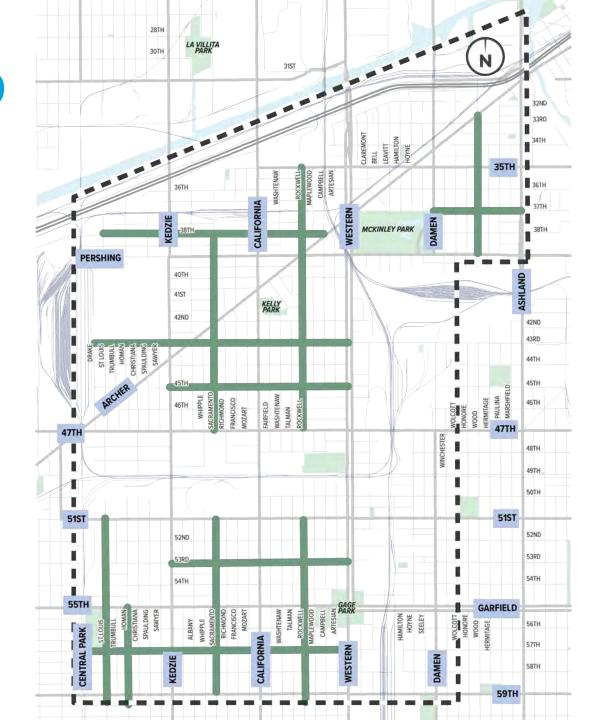
NEIGHBORHOOD BIKE ROUTES - TRAFFIC DIVERTERS







NEIGHBORHOOD STREETS





COMMERCIAL STREETS

Commercial streets...

- Busier streets with higher speeds
- Truck traffic
- Commercial streets in the southwest side are narrow
- Limited opportunity for protected bike lanes without significant tradeoffs with on-street parking

Commercial streets can be made more comfortable by...

- Separating Bikes from Cars Consolidating on-street parking to install protected bike lanes
- Reducing the Speed of Cars Traffic calming elements to encourage safe travel speeds by people driving






COMMERCIAL STREETS

Depending on street width...



Bike Lanes



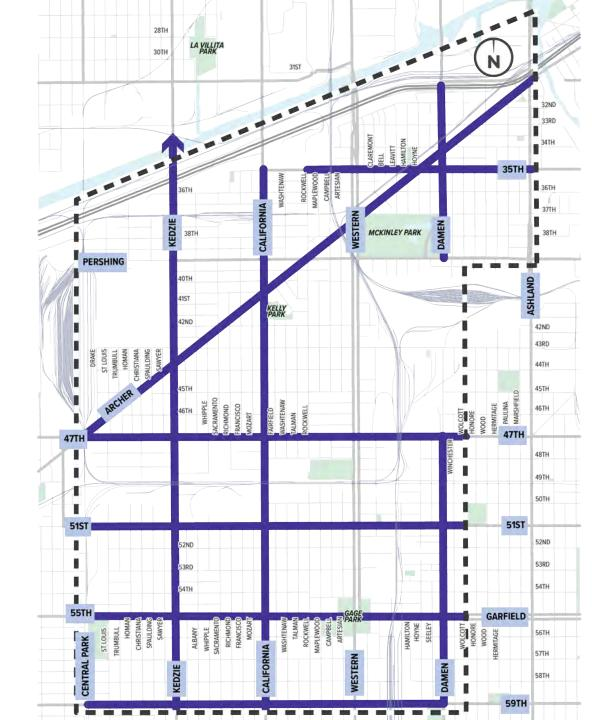
Dashed Bike Lanes



Buffered Bike Lanes



COMMERCIAL STREETS






PROTECTED BIKE LANES

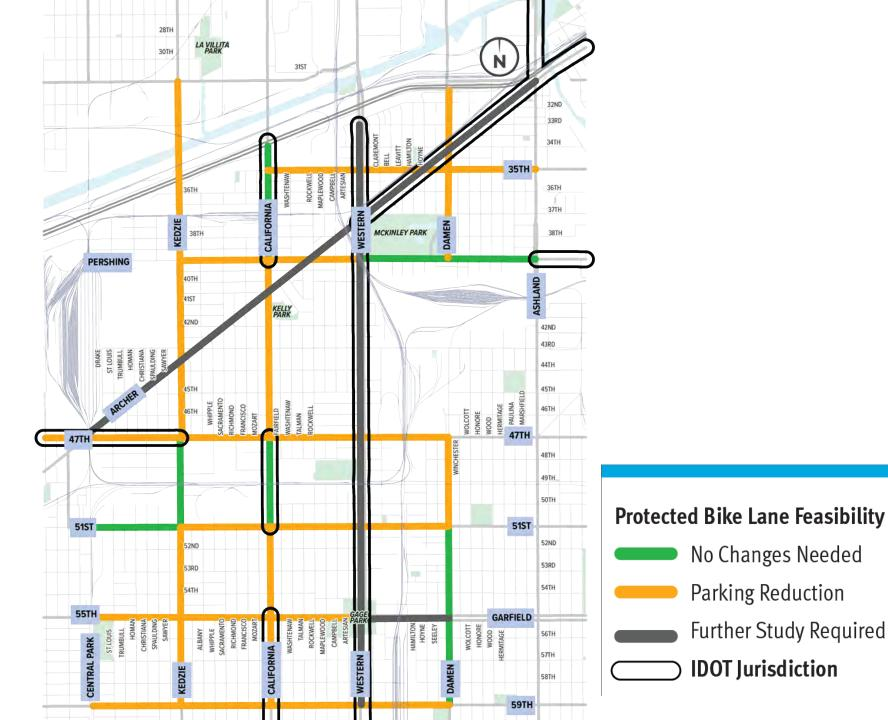








PROTECTED BIKE LANE FEASIBILITY



No Changes Needed

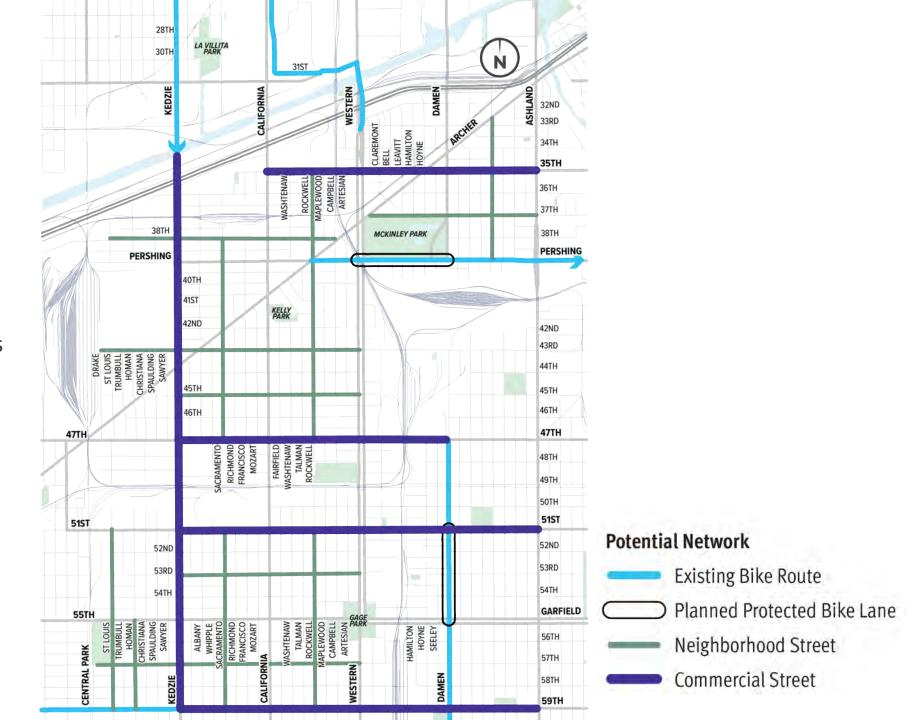
Further Study Required

Parking Reduction

IDOT Jurisdiction

POTENTIAL NETWORK

Multiple perspectives to consider on commercial streets vs neighborhood streets





NEXT STEPS

- Promote the survey
- Targeted conversations & youth outreach
- Continue general canvassing
- Survey street condition and potential bikeways
- Develop recommended Network Map based on community feedback



THANK YOU!

- Let's continue the conversation. We can email, talk on the phone, or schedule a follow up virtual meeting.
- The third Taskforce meeting is planned for Fall

