

# MAY NEIGHBORHOOD ROUNDTABLE Mesa redonda de mayo

**NEW CITY / BACK OF THE YARDS** 

MAY 19, 2022



Welcome / Bienvenidos

**CTA Better Streets for Buses** *Plan de Mejores Calles para los Autobuses* 

**New Back of the Yards Library** *Biblioteca nueva en Las Empacadoras* 

**Orange Line Connections** *Connexiones a la Linea Naranja* 

**City-Owned Vacant Lots** *Lotes vacios de la propiedad de la ciudad* 

#### **NEIGHBORHOOD ROUNDTABLE**



# Ground Rules for This Meeting / *Reglas*

 Please stay muted while others are speaking Por favor, mantenga silencio cuando otras están hablando

Please raise your hand to speak
Levanta la mano para hablar

✓ Feel free to use the chat and Q&A features Puede usar las funciones de "chat" y "Q&A" (Preguntas y Respuestas)

✓ This meeting is being recorded and will be posted online in two weeks Estamos grabando esta reunión y postará en el sitio del web entre dos semanas





Welcome / Bienvenidos

#### **CTA Better Streets for Buses** *Plan de Mejores Calles para los Autobuses*

**New Back of the Yards Library** *Biblioteca nueva en Las Empacadoras* 

**Orange Line Connections** *Connexiones a la Linea Naranja* 

**City-Owned Vacant Lots** *Lotes vacios de la propiedad de la ciudad* 


#### **NEIGHBORHOOD ROUNDTABLE**






# Back of the Yards ISW Roundtable

May 18, 2022



### **Overview**

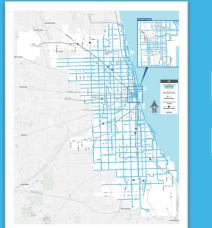


- CTA and CDOT launched a citywide public engagement process to shape a "Better Streets for Buses" plan that will represent consensus about where to focus bus priority treatments.
- What will the **Better Streets for Buses** plan include?
  - A proposed network of streets to target for bus-focused street treatments
  - A proposed toolbox of street treatments to consider as bus priority solutions
  - (Not assignments of specific treatments to specific corridors)

#### Plan Components – FOR COMMENT!



#### The plan will provide a framework of where streets should be made better for buses and how



#### Proposed Network



#### Proposed Toolbox

### How to Help Shape the Plan

- Via the website's maps, survey, and toolbox at betterstreetsforbuses.com
- Text or call (312) 772-5496
- Email betterstreetsforbuses@transitchicago.com
- Fill out a comment card, at local library or alderman's office
- Help us spread the word!

Public comment period ends May 31<sup>st</sup>!

When streets work better for buses, buses work better for people. YOU tell us betterstreetsforbuses.com

Welcome / Bienvenidos

**CTA Better Streets for Buses** *Plan de Mejores Calles para los Autobuses* 

**New Back of the Yards Library** *Biblioteca nueva en Las Empacadoras* 


**Orange Line Connections** *Connexiones a la Linea Naranja* 

**City-Owned Vacant Lots** *Lotes vacios de la propiedad de la ciudad* 



## **CPL: The Process Until Now**

- \$15M in funding acquired by Rep. Mah
- CPL conducting research on potential sites






# **Library Site Review**

4701 S Damen Avenue | Former Checkers

#### **Property Info:**

- Former Checkers
- Vacant and on market for \$1.3m
- Zoned B3-2
- 17,750 SF
- Site too small to provide full range of amenities the community wants
- Not centrally located





Department of Planning 11

# **Library Site Review**

4751 – 4765 S Ashland Avenue

#### **Property Info:**

- Single-story commercial (8 storefronts)
- Zoned B1-3
- Previously on market, delisted due to lack of interest; previous list price: \$825,000
- Property owner indicated property is fully leased and would be willing to sell at higher price point
- Property has a 99-year easement by adjacent Hamline school, complicating the transaction
- Would require relocating existing businesses







12

# **Library Site Review**

1400 W 47<sup>th</sup> Street | Bishop Plaza

#### **Property Info:**

- Former Walmart Neighborhood Market and outlot at corner of 47<sup>th</sup> and Bishop
- 55,000 SF existing big-box retail building
- Owner not willing to sell outlot; want purchaser to own entire mall
- Not centrally located







### Timeline

	2021	2021 2022		2023		2024	
PLANNING PHASES							
COMMUNITY ENGAGEMENT							
site scan							
ACQUISITION							
FUNDING RELEASE			1				
ARCHITECTURAL SERVICES							
PLAN REVIEW							
CONSTRUCTION			I				
INTERIOR PREP							
GRAND OPENING							

**NEIGHBORHOOD ROUNDTABLE New City / Back of the Yards** INVEST South/West May 19, 2022



Welcome / Bienvenidos

**CTA Better Streets for Buses** *Plan de Mejores Calles para los Autobuses* 

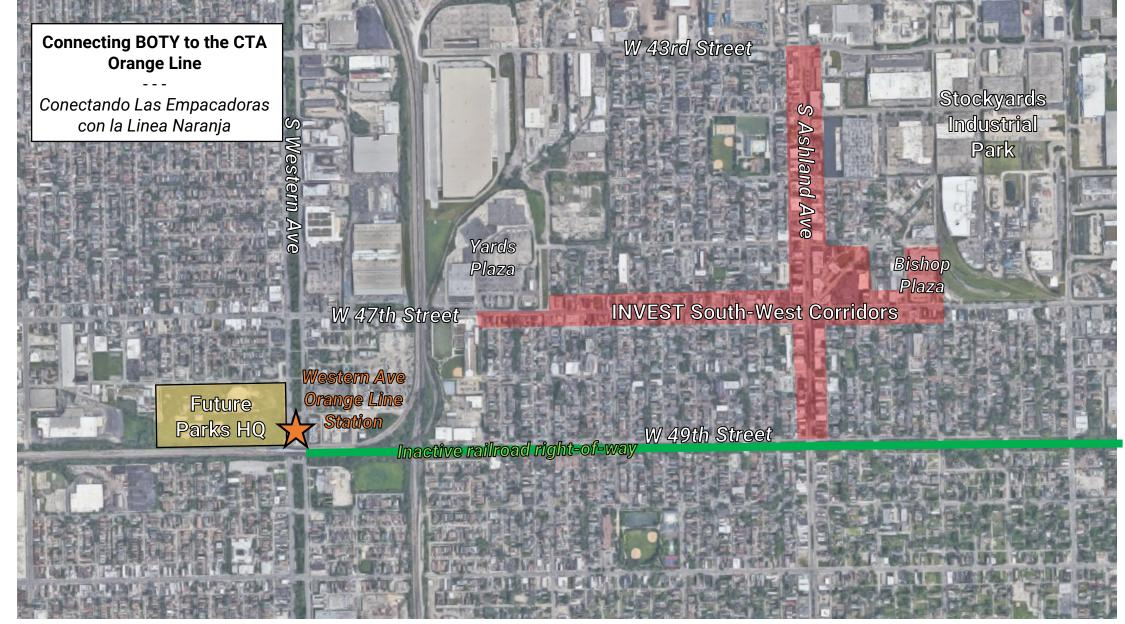
**New Back of the Yards Library** *Biblioteca nueva en Las Empacadoras* 

**Orange Line Connections** *Connexiones a la Linea Naranja* 

**City-Owned Vacant Lots** *Lotes vacios de la propiedad de la ciudad* 

#### NEIGHBORHOOD ROUNDTABLE





**NEIGHBORHOOD ROUNDTABLE** New City / Back of the Yards

INVEST South/West May 19, 2022

Department of Planning and Development

# **Connecting to the Orange Line**

#### 49<sup>th</sup> Street Rail Line

- Canadian National (CN) would need to initiate rail abandonment process
- CN would need to determine there is no future use for the rail line
- Abandonment process is a federal process managed by the National Transportation Safety Board (NTSB) so it can be lengthy
- City would then have to work with CN on acquisition





#### NEIGHBORHOOD ROUNDTABLE

Welcome / Bienvenidos

**CTA Better Streets for Buses** *Plan de Mejores Calles para los Autobuses* 

**New Back of the Yards Library** *Biblioteca nueva en Las Empacadoras* 

**Orange Line Connections** *Connexiones a la Linea Naranja* 

**City-Owned Vacant Lots** Lotes vacios de la propiedad de la ciudad

#### **NEIGHBORHOOD ROUNDTABLE**





Department of Planning and Development